Emergency Active Travel Fund – Tranche 2

Essex County Council Submission

Appendix – Figures

Contents

Figure	1:	Map	of	Essex
. igaic		iviap	٠.	

Figure 2: Essex Cycling Strategy

Figure 3: Essex Walking Strategy

Figure 4: Essex County Council LCWIP Proposals

Figure 5: Essex County Council – Safer, greener, healthier

Figures 6 to 10: Schematic of Proposals

Figures 11 to 18: Colchester – Timeline of LCWIP Routes Introduction

Figure 19: Proposed organogram for scheme delivery



Figure 1: Map of Essex



Figure 2: Essex Cycling Strategy



Figure 3: Essex Walking Strategy



Figure 4: Essex County Council LCWIP Proposals



Figure 5: Essex County Council – Safer, greener, healthier

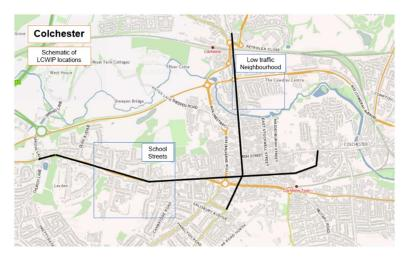


Figure 6: Colchester – Schematic of Proposals

Figure 7

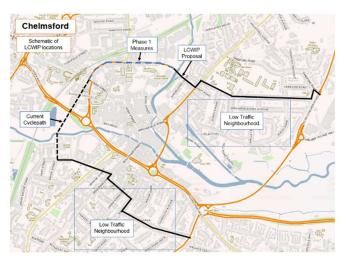


Figure 7: Chelmsford – Schematic of Proposals

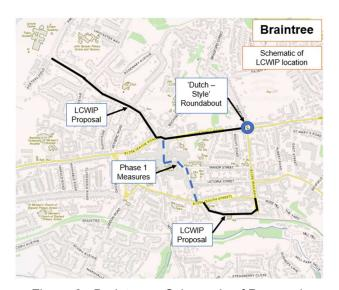


Figure 8: Braintree – Schematic of Proposals

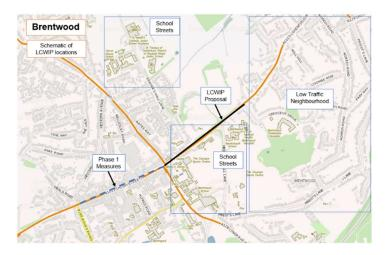


Figure 9: Brentwood – Schematic of Proposals



Figure 10: Basildon / Wickford – Schematic of Proposals

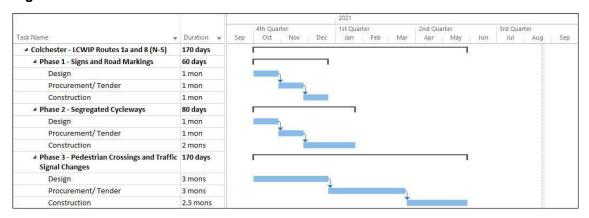


Figure 11: Colchester – Timeline of LCWIP Routes 1a and 8

Figure 12

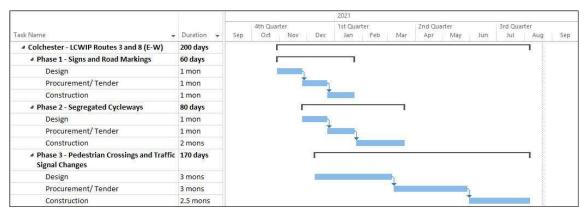


Figure 12: Colchester - Timeline of LCWIP Routes 3 and 8

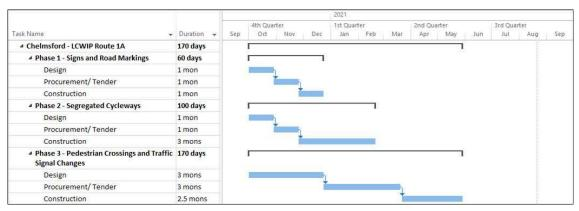


Figure 13: Chelmsford - Timeline of LCWIP Route 1a

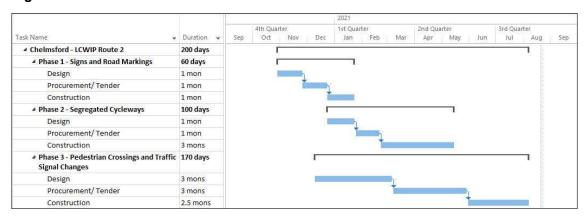


Figure 14: Chelmsford - Timeline of LCWIP Route 2

Figure 15




Figure 15: Braintree - Timeline of LCWIP Route 2

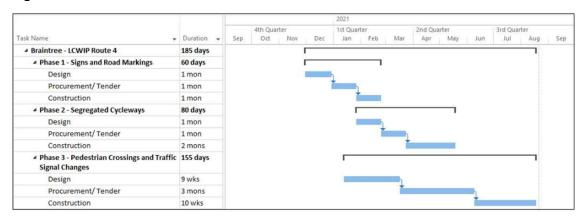


Figure 16: Braintree - Timeline of LCWIP Route 4

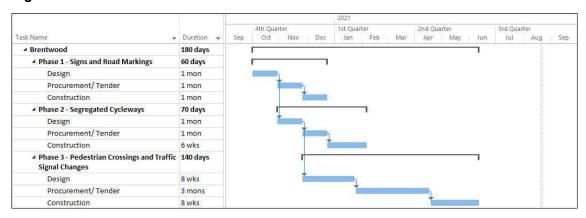


Figure 17: Brentwood – Timeline of Proposed LCWIP

Figure 18

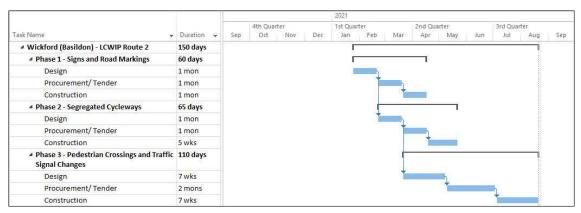


Figure 18: Basildon / Wickford - Timeline of LCWIP Route 2

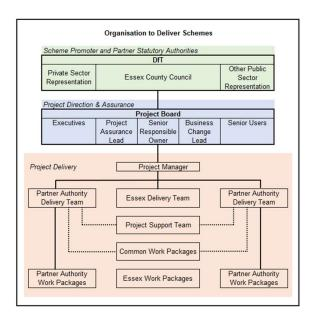


Figure 19: Proposed organogram for scheme delivery