List produced under section 36 of the Highways Act.

DISTRICT NAME: BRAINTREE

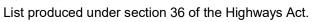
ROAD NAME PARISH NAME: <u>ALPHAMSTONE</u>



Information Correct at: 01-APR-2025

LOCATION

| ANSELLS FARM ROAD  |       |    | UNCLASSIFIED |
|--------------------|-------|----|--------------|
| CLAMPS GROVE ROAD  |       |    | UNCLASSIFIED |
| COBBS FARM CHASE   |       |    | UNCLASSIFIED |
| COOKS GREEN LANE   |       |    | UNCLASSIFIED |
| CRIPPLE CORNER     |       |    | UNCLASSIFIED |
| CROSS END ROAD     |       |    | UNCLASSIFIED |
| GOULDS ROAD        |       |    | UNCLASSIFIED |
| HORNES GREEN ROAD  |       |    | UNCLASSIFIED |
| MAYFIELD LANE      |       |    | UNCLASSIFIED |
| MOAT LANE          |       |    | UNCLASSIFIED |
| NEWMANS FARM ROAD  |       |    | UNCLASSIFIED |
| PEBMARSH ROAD      |       |    | UNCLASSIFIED |
| PEBMARSH ROAD      |       |    | CLASS III    |
| PEYTON HALL ROAD   |       |    | CLASS III    |
| POLSTEAD FARM ROAD |       |    | UNCLASSIFIED |
| POLSTEAD FARM ROAD |       |    | UNCLASSIFIED |
| SYCAMORE VIEW      |       |    | UNCLASSIFIED |
| TWINSTEAD ROAD     |       |    | UNCLASSIFIED |
| WHITELANDS ROAD    |       |    | UNCLASSIFIED |
| 1                  | TOTAL | 19 |              |



DISTRICT NAME: BRAINTREE

ROAD NAME PARISH NAME: ASHEN



Information Correct at: 01-APR-2025

LOCATION

| AIRFIELD ROAD     |            | UNCLASSIFIED |
|-------------------|------------|--------------|
| ASHEN CLOSE       |            | PRIVATE ROAD |
| ASHEN HILL        | STOKE HILL | UNCLASSIFIED |
| ASHEN LANE        |            | UNCLASSIFIED |
| ASHEN ROAD        |            | UNCLASSIFIED |
| ASHEN ROAD        |            | CLASS III    |
| BRADLEY HILL      |            | CLASS III    |
| DOCTOR'S LANE     |            | UNCLASSIFIED |
| FOXES ROAD        |            | CLASS III    |
| HOLLOW ROAD       |            | CLASS III    |
| ORCHARD FARM ROAD |            | UNCLASSIFIED |
| STOURS LANE       |            | UNCLASSIFIED |
| THE STREET        |            | CLASS III    |
| UPPER FARM ROAD   |            | UNCLASSIFIED |
| TOTAL             | 14         |              |

List produced under section 36 of the Highways Act.

DISTRICT NAME: BRAINTREE

ROAD NAME

PARISH NAME: <u>BARDFIELD SALING</u>



Information Correct at: 01-APR-2025

LOCATION

| BOARDED BARNS ROAD | UNCLAS | SSIFIED  |
|--------------------|--------|----------|
| CROWS GREEN ROAD   | UNCLAS | SSIFIED  |
| ELMS FARM ROAD     | UNCLAS | SSIFIED  |
| LONG GREEN LANE    | UNCLAS | SSIFIED  |
| PLUMS LANE         | UNCLAS | SSIFIED  |
| SALING ROAD        | C      | LASS III |
| STEBBING ROAD      | UNCLAS | SSIFIED  |
| WOOLPITS ROAD      | UNCLAS | SSIFIED  |
| TOTAL              | 8      |          |

List produced under section 36 of the Highways Act.

DISTRICT NAME: BRAINTREE

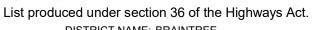
ROAD NAME PARISH NAME: <u>BELCHAMP OTTEN</u>



Information Correct at: 01-APR-2025

LOCATION

| BORLEY ROAD        | CLASS II     |
|--------------------|--------------|
| CHURCH STREET      | CLASS II     |
| FOWES LANE         | UNCLASSIFIED |
| OTTEN ROAD         | CLASS II     |
| STETTLES FARM ROAD | CLASS II     |
| THE STREET         | CLASS II     |
| VICARAGE ROAD      | CLASS II     |
| WHITEHOUSE LANE    | PRIVATE ROAD |
| TOTAL              | 8            |



DISTRICT NAME: BRAINTREE

ROAD NAME PARISH NAME: <u>BELCHAMP ST PAUL</u>



Information Correct at: 01-APR-2025

LOCATION

| BAKERS CUT          | UNCLASSIF | FIED   |
|---------------------|-----------|--------|
| BAKERS ROAD         | UNCLASSIF | FIED   |
| CHURCH STREET       | CLAS      | SS III |
| CLARE ROAD          | CLAS      | SS III |
| GAGES ROAD          | CLAS      | SS III |
| HICKFORD HILL       | CLAS      | SS III |
| KNOWL GREEN ROAD    | UNCLASSIF | FIED   |
| SHEARING PLACE ROAD | CLAS      | SS III |
| VICARAGE ROAD       | CLAS      | SS III |
| TOTAL               | 9         |        |

List produced under section 36 of the Highways Act.

DISTRICT NAME: BRAINTREE

ROAD NAME PARISH

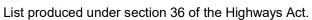
PARISH NAME: <u>BELCHAMP WALTER</u>



Information Correct at: 01-APR-2025

LOCATION

| BELCHAMP WALTER ROAD |    | UNCLASSIFIED |
|----------------------|----|--------------|
| BELLS ROAD           |    | UNCLASSIFIED |
| BROOK LANE           |    | UNCLASSIFIED |
| CHAPEL HILL          |    | CLASS III    |
| CLARKS FARM ROAD     |    | UNCLASSIFIED |
| EYSTON SMYTH'S ROAD  |    | UNCLASSIFIED |
| GESTINGTHORPE ROAD   |    | UNCLASSIFIED |
| HALL ROAD            |    | UNCLASSIFIED |
| MUNTS FARM ROAD      |    | UNCLASSIFIED |
| NORTH ROAD           |    | UNCLASSIFIED |
| OTTEN ROAD           |    | CLASS III    |
| PUTTOCK END          |    | CLASS III    |
| SOFT ROAD            |    | UNCLASSIFIED |
| TOTAL                | 13 |              |



DISTRICT NAME: BRAINTREE

ROAD NAME

PARISH NAME: BIRDBROOK



Information Correct at: 01-APR-2025

LOCATION

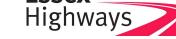
| BAILEY HILL    |      |    | UNCLASSIFIED |
|----------------|------|----|--------------|
| BIRDBROOK ROAD |      |    | UNCLASSIFIED |
| BIRDBROOK ROAD |      |    | CLASS III    |
| BLOIS ROAD     |      |    | B ROAD       |
| DAW STREET     |      |    | UNCLASSIFIED |
| FELL ROAD      |      |    | CLASS III    |
| FINKLE GREEN   |      |    | CLASS III    |
| FOUR ASH HILL  |      |    | UNCLASSIFIED |
| MILL ROAD      |      |    | A ROAD       |
| MOAT ROAD      |      |    | CLASS III    |
| RIDGEWELL ROAD |      |    | A ROAD       |
| ROWLEY HILL    |      |    | A ROAD       |
| STATION ROAD   |      |    | CLASS III    |
| THE CAUSEWAY   |      |    | A ROAD       |
| THE STREET     |      |    | CLASS III    |
| Т              | OTAL | 15 |              |

List produced under section 36 of the Highways Act.

DISTRICT NAME: BRAINTREE

ROAD NAME

PARISH NAME: BLACK NOTLEY




Information Correct at: 01-APR-2025

Essex

LOCATION

STATUS

| BAKERS LANE                  | CLASS III      |
|------------------------------|----------------|
| BAKERS ROAD                  | CLASS III      |
| BEDELLS AVENUE               | UNCLASSIFIED   |
| BRAIN VALLEY AVENUE          | UNCLASSIFIED   |
| BRAINTREE BYPASS             | A ROAD         |
| BUCK FARM ROAD               | UNCLASSIFIED   |
| BUCK HILL                    | UNCLASSIFIED   |
| BULFORD LANE                 | UNCLASSIFIED   |
| CHURCH ROAD                  | CLASS III      |
| COHEN CLOSE                  | UNCLASSIFIED   |
| COKERS CLOSE                 | PRIVATE ROAD   |
| CONSTABLE WAY                | UNCLASSIFIED   |
| CRAB APPLE DRIVE             | PRIVATE STREET |
| CRAB APPLE DRIVE             | PRIVATE ROAD   |
| CUSTERSON DRIVE              | UNCLASSIFIED   |
| DAGNETS LANE                 | UNCLASSIFIED   |
| DENTON CRESCENT              | UNCLASSIFIED   |
| DEWLANDS                     | UNCLASSIFIED   |
| GAINSBOROUGH ROAD            | UNCLASSIFIED   |
| HADFIELD DRIVE               | UNCLASSIFIED   |
| HAWTHORN WAY                 | PRIVATE STREET |
| HAWTHORN WAY                 | PRIVATE ROAD   |
| HOSPITAL FIELD               | UNCLASSIFIED   |
| LONDON ROAD                  | A ROAD         |
| LONDON ROAD                  | CLASS III      |
| LONDON ROAD ROUNDABOUT NORTH | CLASS III      |
| MAPLE CLOSE                  | PRIVATE ROAD   |
| MAPLE CLOSE                  | PRIVATE STREET |
| MARY RUCK WAY                | UNCLASSIFIED   |
| MEADOW WAY                   | UNCLASSIFIED   |
| NOTLEY ROAD                  | CLASS III      |
| OSMOND CLOSE                 | UNCLASSIFIED   |
| QUILBERRY DRIVE              | UNCLASSIFIED   |
| RANKS GREEN ROAD             | UNCLASSIFIED   |
| SLAUGHTER LANE               | UNCLASSIFIED   |
| THE STREET                   | CLASS III      |
| TURNER CLOSE                 | UNCLASSIFIED   |
| WILKINSON GROVE              | PRIVATE ROAD   |
| WITHAM ROAD                  | CLASS III      |
| TOTAL                        | 39             |
|                              |                |



DISTRICT NAME: BRAINTREE

ROAD NAME PARISH NAME

PARISH NAME: BORLEY



Information Correct at: 01-APR-2025

LOCATION

| BELCHAMP WALTER ROAD |   | UNCLASSIFIED |
|----------------------|---|--------------|
| BORLEY GREEN ROAD    |   | UNCLASSIFIED |
| BORLEY MILL          |   | UNCLASSIFIED |
| BROOK HALL LANE      |   | UNCLASSIFIED |
| FINCH HILL           |   | CLASS III    |
| HALL ROAD            |   | CLASS III    |
| LOWER ROAD           |   | CLASS III    |
| MILL ROAD            |   | UNCLASSIFIED |
| PURKIS FARM ROAD     |   | UNCLASSIFIED |
| TOTAL                | 9 |              |

List produced under section 36 of the Highways Act.

DISTRICT NAME: BRAINTREE

ROAD NAME PARISH NAME: BRADWELL



LOCATION

STATUS

| BRIDGE HALL ROAD  |    | CLASS III    |
|-------------------|----|--------------|
| CHURCH ROAD       |    | UNCLASSIFIED |
| COGGESHALL ROAD   |    | A ROAD       |
| COMPASSES ROAD    |    | UNCLASSIFIED |
| CUTHEDGE LANE     |    | UNCLASSIFIED |
| DOGHOUSE ROAD     |    | UNCLASSIFIED |
| FIVEASH LANE      |    | UNCLASSIFIED |
| FORGE CRESCENT    |    | UNCLASSIFIED |
| GLAZENWOOD ROAD   |    | PRIVATE ROAD |
| HOLLIES ROAD      |    | UNCLASSIFIED |
| LANHAM GREEN ROAD |    | UNCLASSIFIED |
| LINKS ROAD        |    | UNCLASSIFIED |
| NUNTYS LANE       |    | UNCLASSIFIED |
| OLD ROAD          |    | UNCLASSIFIED |
| POTASH FARM ROAD  |    | UNCLASSIFIED |
| RECTORY MEADOW    |    | PRIVATE ROAD |
| RIVERSIDE         |    | PRIVATE ROAD |
| SHEEPCOTES LANE   |    | UNCLASSIFIED |
| THE STREET        |    | UNCLASSIFIED |
| WATERY LANE       |    | UNCLASSIFIED |
| TOTAL             | 20 |              |

List produced under section 36 of the Highways Act.

DISTRICT NAME: BRAINTREE

| ROAD NAME   | PARISH NAME: | BRAINTREE AND BOCKING |
|-------------|--------------|-----------------------|
| ACCESS OFF  | MILL HILL    |                       |
| ACHILLES WA | Y            |                       |
|             |              |                       |

**Essex** Highways

Information Correct at: 01-APR-2025

LOCATION

STATUS

| ACCESS OFF MILL HILL |          | PRIVATE ROAD   |
|----------------------|----------|----------------|
| ACHILLES WAY         |          | UNCLASSIFIED   |
| ACORN AVENUE         |          | UNCLASSIFIED   |
| AETHERIC ROAD        |          | CLASS III      |
| AJAX CLOSE           |          | UNCLASSIFIED   |
| ALBEMARLE GARDENS    |          | UNCLASSIFIED   |
| ALBERT ROAD          |          | UNCLASSIFIED   |
| ALEXANDER ROAD       |          | UNCLASSIFIED   |
| ALLAN-WILLIAMS VIEW  |          | PRIVATE STREET |
| ALLAN-WILLIAMS VIEW  |          | PRIVATE ROAD   |
| ALPHA CLOSE          |          | UNCLASSIFIED   |
| ANDREW CLOSE         |          | UNCLASSIFIED   |
| ANGLE SIDE           |          | PRIVATE ROAD   |
| ANGLIA WAY           |          | UNCLASSIFIED   |
| ANGLIA WAY           |          | PRIVATE ROAD   |
| ANSON WAY            |          | UNCLASSIFIED   |
| APPLETREE WALK       |          | FOOTPATH       |
| ARNHEM GROVE         |          | UNCLASSIFIED   |
| ASH BUNGALOWS        |          | UNCLASSIFIED   |
| ASHPOLE ROAD         |          | UNCLASSIFIED   |
| AUSTEN CLOSE         |          | UNCLASSIFIED   |
| B AND Q SERVICE ROAD | RAYNE RD | PRIVATE ROAD   |
| BADGER GROVE         |          | PRIVATE ROAD   |
| BADGER MOUNT         |          | PRIVATE STREET |
| BADGER MOUNT         |          | PRIVATE ROAD   |
| BAILEY BRIDGE ROAD   |          | UNCLASSIFIED   |
| BAMBOO CRESCENT      |          | UNCLASSIFIED   |
| BANK STREET          |          | B ROAD         |
| BANK STREET          |          | CLASS III      |
| BARN MEAD            |          | UNCLASSIFIED   |
| BARTRAM AVENUE NORTH |          | UNCLASSIFIED   |
| BARTRAM AVENUE SOUTH |          | UNCLASSIFIED   |
| BAWN CLOSE           |          | UNCLASSIFIED   |
| BEADON DRIVE         |          | UNCLASSIFIED   |
| BEATTY GARDENS       |          | UNCLASSIFIED   |
| BEAUFORT GARDENS     |          | UNCLASSIFIED   |
| BEAUMONT PLACE       |          | UNCLASSIFIED   |
| BECKERS GREEN ROAD   |          | UNCLASSIFIED   |
| BEDFORD CLOSE        |          | UNCLASSIFIED   |
| BEECH AVENUE         |          | UNCLASSIFIED   |
| BENFIELD WAY         |          | PRIVATE ROAD   |
| BENFIELD WAY         |          | UNCLASSIFIED   |
| BENNETT CLOSE        |          | UNCLASSIFIED   |
| BERNSIDE             |          | PRIVATE ROAD   |
| BETJEMAN CLOSE       |          | PRIVATE ROAD   |
| BIRCH CLOSE          |          | UNCLASSIFIED   |
|                      |          |                |

List produced under section 36 of the Highways Act.

DISTRICT NAME: BRAINTREE

ROAD NAME

PARISH NAME: BRAINTREE AND BOCKING



Information Correct at : 01-APR-2025


LOCATION

STATUS

| BISHOPS AVENUE         |                  | UNCLASSIFIED   |
|------------------------|------------------|----------------|
| BLACK BREAD CLOSE      |                  | UNCLASSIFIED   |
| BLACKWATER WAY         |                  | UNCLASSIFIED   |
| BLACKWELL DRIVE        |                  | PRIVATE ROAD   |
| BLADON CLOSE           |                  | UNCLASSIFIED   |
| BLAKE DRIVE            |                  | UNCLASSIFIED   |
| BLENHEIM CLOSE         |                  | UNCLASSIFIED   |
| BLYTHS MEADOW          |                  | UNCLASSIFIED   |
| BOCKING END            | THE CAUSEWAY     | CLASS III      |
| BOCKING END ROUNDABOUT | THE CAUSEWAY     | CLASS III      |
| BOLEYNS AVENUE         |                  | UNCLASSIFIED   |
| BOONS FARM ROAD        |                  | UNCLASSIFIED   |
| BOSCAWEN GARDENS       |                  | UNCLASSIFIED   |
| BOTANY DRIVE           |                  | UNCLASSIFIED   |
| BOURCHIER AVENUE       |                  | UNCLASSIFIED   |
| BOURNE COURT           |                  | UNCLASSIFIED   |
| BOVINGDON ROAD         |                  | CLASS III      |
| BRADBURY DRIVE         |                  | UNCLASSIFIED   |
| BRADFORD STREET        |                  | CLASS III      |
| BRADFORDS COURT        |                  | PRIVATE ROAD   |
| BRADWELL COURT         |                  | PRIVATE ROAD   |
| BRAIDING CRESCENT      |                  | UNCLASSIFIED   |
| BRAINTREE BYPASS       |                  | A ROAD         |
| BRAMLEY CLOSE          |                  | UNCLASSIFIED   |
| BRANDON ROAD           |                  | UNCLASSIFIED   |
| BRICK KILN WAY         |                  | UNCLASSIFIED   |
| BRIDPORT WAY           |                  | UNCLASSIFIED   |
| BRIMSTONE COURT        |                  | UNCLASSIFIED   |
| BRISE CLOSE            |                  | UNCLASSIFIED   |
| BROAD ROAD             |                  | B ROAD         |
| BROAD ROAD ROUNDABOUT  | TO COGGESHALL RD | A ROAD         |
| BROADOAKS CRESCENT     |                  | UNCLASSIFIED   |
| BRONTE CLOSE           |                  | UNCLASSIFIED   |
| BROOK CLOSE            |                  | UNCLASSIFIED   |
| BROOMFIELD WAY         |                  | PRIVATE STREET |
| BROOMFIELD WAY         |                  | UNCLASSIFIED   |
| BROOMHILLS             |                  | UNCLASSIFIED   |
| BROWNING ROAD          |                  | UNCLASSIFIED   |
| BROWNRIGG DRIVE        |                  | UNCLASSIFIED   |
| BRUNEL ROAD            |                  | UNCLASSIFIED   |
| BUCHAN CLOSE           |                  | UNCLASSIFIED   |
| BUCKWOODS ROAD         |                  | UNCLASSIFIED   |
| BULRUSH CLOSE          |                  | UNCLASSIFIED   |
| BUNYAN ROAD            |                  | UNCLASSIFIED   |
| BUSHEY LEY             |                  | UNCLASSIFIED   |
| BYNG GARDENS           |                  | UNCLASSIFIED   |
|                        |                  |                |
|                        |                  |                |

List produced under section 36 of the Highways Act. DISTRICT NAME: <u>BRAINTREE</u>

DISTRICT NAME: BRAINTREE





Information Correct at: 01-APR-2025

LOCATION

| BYRON CLOSE                             |               | UNCLASSIFIED   |
|---|---------------|----------------|
| CAMBERTON ROAD                          |               | UNCLASSIFIED   |
| CAMULUS CLOSE                           |               | UNCLASSIFIED   |
| CANES MILL COURT                        |               | PRIVATE ROAD   |
| CANT WAY                                |               | FOOTPATH       |
| CANTERBURY GRANGE                       | OFF CHURCH ST | UNCLASSIFIED   |
| CARIER CLOSE                            |               | PRIVATE STREET |
| CARRINGTON WAY                          |               | UNCLASSIFIED   |
| CAVENDISH GARDENS                       |               | UNCLASSIFIED   |
| CENTURY DRIVE                           |               | UNCLASSIFIED   |
| CHADWICK DRIVE                          |               | UNCLASSIFIED   |
| CHALLIS LANE                            |               | UNCLASSIFIED   |
| CHAPEL HILL                             |               | B ROAD         |
| CHAPEL HILL                             |               | B ROAD         |
| CHAPEL HILL                             |               | UNCLASSIFIED   |
| CHAPEL HILL LINK ROAD                   |               | B ROAD         |
| CHARTER WAY                             |               | UNCLASSIFIED   |
| CHARTWELL CLOSE                         |               | UNCLASSIFIED   |
| CHAUCER CRESCENT                        |               | UNCLASSIFIED   |
| CHELMER ROAD                            |               | PRIVATE ROAD   |
| CHELMER ROAD                            |               | UNCLASSIFIED   |
| CHERITON ROAD                           |               | UNCLASSIFIED   |
| CHERRY GARDENS                          |               | UNCLASSIFIED   |
| CHESTNUT GROVE                          |               | UNCLASSIFIED   |
| CHURCH LANE                             |               | B ROAD         |
| CHURCH LANE                             |               | CLASS III      |
| CHURCH LANE ROUNDABOUT                  |               | B ROAD         |
| CHURCH MEADOWS                          |               | UNCLASSIFIED   |
| CHURCH STREET                           |               | CLASS III      |
| CHURCHILL ROAD                          |               | UNCLASSIFIED   |
| CHURCHILL TERRACE                       |               | FOOTPATH       |
| CLAIRMONT CLOSE                         |               | UNCLASSIFIED   |
| CLARE ROAD                              |               | UNCLASSIFIED   |
| CLARKS WOOD DRIVE                       |               | UNCLASSIFIED   |
| CLAVERING ROAD                          |               | UNCLASSIFIED   |
| CLAY PITS                               |               | UNCLASSIFIED   |
| CLAY PITS                               |               | PRIVATE ROAD   |
| CLOCKHOUSE WAY                          |               | UNCLASSIFIED   |
| CLOUDED YELLOW CLOSE                    |               | UNCLASSIFIED   |
| CLYDESDALE ROAD                         |               | UNCLASSIFIED   |
| COGGESHALL ROAD                         |               | A ROAD         |
| COGGESHALL ROAD                         |               | B ROAD         |
| COGGESHALL ROAD ROUNDABOUT              |               | B ROAD         |
| COGGESHALL ROAD/RAILWAY STREET JUNCTION |               | B ROAD         |
| COLDNAILHURST AVENUE                    |               | UNCLASSIFIED   |
| COLLEGE ROAD                            |               | PRIVATE ROAD   |
|   |               |                |

List produced under section 36 of the Highways Act.

DISTRICT NAME: BRAINTREE

| ROAD NAME | PÆ | RI | S⊦ |
|-----------|----|----|----|
|           | _  | _  | _  |

H NAME: BRAINTREE AND BOCKING



Information Correct at: 01-APR-2025

LOCATION

| COLLEGE ROAD       | UNCLASSIFIED |
|--------------------|--------------|
| COLLINGWOOD CLOSE  | UNCLASSIFIED |
| COLLINS CLOSE      | UNCLASSIFIED |
| COMMA CLOSE        | UNCLASSIFIED |
| CONAN DOYLE CLOSE  | UNCLASSIFIED |
| CONNAUGHT GARDENS  | UNCLASSIFIED |
| CONSTABLE HOUSE    | UNCLASSIFIED |
| CONVENT HILL       | B ROAD       |
| CONVENT LANE       | UNCLASSIFIED |
| COOPER DRIVE       | PRIVATE ROAD |
| COPPER COURT       | PRIVATE ROAD |
| CORNWALL GARDENS   | UNCLASSIFIED |
| CORONATION AVENUE  | PRIVATE ROAD |
| CORONATION AVENUE  | UNCLASSIFIED |
| COULSON GARDENS    | PRIVATE ROAD |
| COURTAULD ROAD     | CLASS III    |
| COURTAULD ROAD     | PRIVATE ROAD |
| COWPAR MEWS        | PRIVATE ROAD |
| CRABS CROFT        | UNCLASSIFIED |
| CRESS CROFT        | UNCLASSIFIED |
| CRESSING ROAD      | CLASS III    |
| CRESSING ROAD      | UNCLASSIFIED |
| CRITALL COURT      | PRIVATE ROAD |
| CRITTALL DRIVE     | PRIVATE ROAD |
| CROFT CLOSE        | UNCLASSIFIED |
| CROFTERS WALK      | UNCLASSIFIED |
| CROUCH COURT       | FOOTPATH     |
| CROWN MEADOW       | UNCLASSIFIED |
| CRUSADER WAY       | UNCLASSIFIED |
| CUMBERLAND CLOSE   | UNCLASSIFIED |
| CUNNINGTON ROAD    | UNCLASSIFIED |
| CURRANTS FARM ROAD | UNCLASSIFIED |
| DALLWOOD WAY       | UNCLASSIFIED |
| DAPIFER DRIVE      | UNCLASSIFIED |
| DARWIN CLOSE       | UNCLASSIFIED |
| DEAL CLOSE         | UNCLASSIFIED |
| DEAN ROGERS PLACE  | UNCLASSIFIED |
| DEANERY GARDENS    | UNCLASSIFIED |
| DEANERY HILL       | UNCLASSIFIED |
| DEANERY HILL       | B ROAD       |
| DEBEN COURT        | UNCLASSIFIED |
| DEERLEAP WAY       | UNCLASSIFIED |
| DE-MARCI COURT     | UNCLASSIFIED |
| DEVONSHIRE GARDENS | UNCLASSIFIED |
| DICKENS CLOSE      | UNCLASSIFIED |
| DOREWARDS AVENUE   | UNCLASSIFIED |
|                    |              |

List produced under section 36 of the Highways Act.

DISTRICT NAME: BRAINTREE

ROAD NAME

PARISH NAME: BRAINTREE AND BOCKING



Information Correct at: 01-APR-2025

LOCATION

| DOUBLEDAY GARDENS                              |                  | UNCLASSIFIED |
|--|------------------|--------------|
| DOVER CLOSE                                    |                  | UNCLASSIFIED |
| DRAKE GARDENS                                  |                  | UNCLASSIFIED |
| DRIBERG WAY                                    |                  | PRIVATE ROAD |
| DRURY LANE                                     |                  | UNCLASSIFIED |
| DUGGERS LANE                                   |                  | UNCLASSIFIED |
| DUKES ROAD                                     |                  | UNCLASSIFIED |
| DUNOON CLOSE                                   |                  | UNCLASSIFIED |
| DUNSTABLE DRIVE                                |                  | UNCLASSIFIED |
| DYERS MEAD                                     | OFF BOVINGTON RD | UNCLASSIFIED |
| EAGLE LANE                                     |                  | PRIVATE ROAD |
| EAST STREET                                    |                  | UNCLASSIFIED |
| EASTBOUND SLIP FROM LONDON ROAD TO A120        | HILL HOUSE FARM  | A ROAD       |
| EDINBURGH GARDENS                              |                  | UNCLASSIFIED |
| EDISON CLOSE                                   |                  | UNCLASSIFIED |
| ELIZABETH LOCKHART WAY                         |                  | UNCLASSIFIED |
| ELLIOT DRIVE                                   |                  | UNCLASSIFIED |
| ELM BUNGALOWS                                  |                  | UNCLASSIFIED |
| ENTERPRISE COURT                               |                  | PRIVATE ROAD |
| ESSEX ROAD                                     |                  | UNCLASSIFIED |
| EXETER CLOSE                                   |                  | UNCLASSIFIED |
| FAIRFIELD ROAD                                 |                  | UNCLASSIFIED |
| FALKLAND COURT                                 |                  | UNCLASSIFIED |
| FARADAY CLOSE                                  |                  | UNCLASSIFIED |
| FARTHING CLOSE                                 |                  | UNCLASSIFIED |
| FEATHER CLOSE                                  |                  | UNCLASSIFIED |
| FENNES ROAD                                    |                  | UNCLASSIFIED |
| FERNIE ROAD                                    |                  | UNCLASSIFIED |
| FINCH DRIVE                                    |                  | PRIVATE ROAD |
| FISHER WAY                                     |                  | UNCLASSIFIED |
| FLEMING CLOSE                                  |                  | UNCLASSIFIED |
| FORE FIELD                                     |                  | UNCLASSIFIED |
| FORSYTH DRIVE                                  |                  | UNCLASSIFIED |
| FRANCIS ROAD                                   |                  | UNCLASSIFIED |
| FRATING COURT                                  |                  | PRIVATE ROAD |
| FRIARS LANE                                    |                  | UNCLASSIFIED |
| FROBISHER WAY                                  |                  | UNCLASSIFIED |
| GALSWORTHY CLOSE                               |                  | UNCLASSIFIED |
| GARDEN VILLAGE WAY                             |                  | A ROAD       |
| GARDEN VILLAGE WAY ROUNDABOUT AT BUSINESS PARK |                  | A ROAD       |
| GARDEN VILLAGE WAY ROUNDABOUT SPRINGWOOD LINK  |                  | A ROAD       |
| GATEKEEPER CLOSE                               |                  | UNCLASSIFIED |
| GAUDEN ROAD                                    |                  | UNCLASSIFIED |
| GEORGE ROAD                                    |                  | UNCLASSIFIED |
| GIFFINS CLOSE                                  |                  | UNCLASSIFIED |
| GILBERT WAY                                    |                  | UNCLASSIFIED |
|  |                  |              |

List produced under section 36 of the Highways Act.

DISTRICT NAME: BRAINTREE

ROAD NAME

PARISH NAME: BRAINTREE AND BOCKING



Information Correct at: 01-APR-2025

LOCATION

| GILCHRIST WAY        |             | UNCLASSIFIED   |
|----------------------|-------------|----------------|
| GLEBE AVENUE         |             | UNCLASSIFIED   |
| GLOUCESTER GARDENS   |             | UNCLASSIFIED   |
| GODLINGS WAY         |             | UNCLASSIFIED   |
| GOLDHANGER COURT     |             | PRIVATE ROAD   |
| GOLDINGHAM DRIVE     |             | UNCLASSIFIED   |
| GOSFIELD ROAD        |             | A ROAD         |
| GRAYLING CLOSE       |             | UNCLASSIFIED   |
| GREAT SQUARE         |             | UNCLASSIFIED   |
| GREENE VIEW          |             | UNCLASSIFIED   |
| GREENWAY GARDENS     |             | UNCLASSIFIED   |
| GRENVILLE ROAD       |             | UNCLASSIFIED   |
| GRESLEY DRIVE        |             | UNCLASSIFIED   |
| GROOMSIDE            |             | PRIVATE ROAD   |
| GROVE FIELD          | HIGH GARRET | UNCLASSIFIED   |
| GROVE ORCHARD        | HIGH GARRET | UNCLASSIFIED   |
| GUERNSEY WAY         |             | UNCLASSIFIED   |
| GUINEA CLOSE         |             | UNCLASSIFIED   |
| GULLS CROFT          |             | UNCLASSIFIED   |
| HADLEY CLOSE         |             | UNCLASSIFIED   |
| HALSTEAD ROAD        |             | A ROAD         |
| HARDY CLOSE          |             | UNCLASSIFIED   |
| HARKILEES WAY        |             | UNCLASSIFIED   |
| HAROLD ROAD          |             | UNCLASSIFIED   |
| HARRISON DRIVE       |             | PRIVATE ROAD   |
| HARWELL CLOSE        |             | UNCLASSIFIED   |
| HASKELL MEWS         |             | UNCLASSIFIED   |
| HAWKINS WAY          |             | UNCLASSIFIED   |
| HAY LANE NORTH       |             | UNCLASSIFIED   |
| HAY LANE SOUTH       |             | UNCLASSIFIED   |
| HAYTOR CLOSE         |             | UNCLASSIFIED   |
| HAZEL GROVE          |             | UNCLASSIFIED   |
| HEREFORD DRIVE       |             | UNCLASSIFIED   |
| HIGH GARRETT         |             | A ROAD         |
| HIGH STREET          |             | B ROAD         |
| HIGH STREET          |             | CLASS III      |
| HIGHFIELD CLOSE      |             | UNCLASSIFIED   |
| HIGHFIELD STILE ROAD |             | UNCLASSIFIED   |
| HILLS CLOSE          |             | PRIVATE ROAD   |
| HILLSIDE GARDENS     |             | UNCLASSIFIED   |
| HILLSIDE TERRACE     |             | PRIVATE ROAD   |
| HITCHAM MEWS         |             | UNCLASSIFIED   |
| HOLDEN CLOSE         |             | UNCLASSIFIED   |
| HOLLYBROOK           |             | UNCLASSIFIED   |
| HOME FIELD DRIVE     |             | PRIVATE STREET |
| HOOD GARDENS         |             | UNCLASSIFIED   |
|                      |             |                |

List produced under section 36 of the Highways Act.

DISTRICT NAME: BRAINTREE

| F | ROAD NAME  | PARISH NAME: |
|---|------------|--------------|
| Н | OPPIT MEAD | )            |
| Н | OWARD CLC  | SE           |

H NAME: BRAINTREE AND BOCKING



Information Correct at: 01-APR-2025

LOCATION

| HOPPIT MEAD  |                   | UNCLASSIFIED                 |
|--|-------------------|------------------------------|
| HOWARD CLOSE   |                   | UNCLASSIFIED                 |
| HUNNABLE ROAD  |                   | UNCLASSIFIED                 |
| HUNTERS DRIVE  |                   | UNCLASSIFIED                 |
| HYTHE CLOSE  |                   | UNCLASSIFIED                 |
| INGRAM MEWS  |                   | UNCLASSIFIED                 |
| JACQUARD WAY   |                   | PRIVATE ROAD                 |
| JAY CLOSE  |                   | UNCLASSIFIED                 |
| JELLICOE WAY   |                   | UNCLASSIFIED                 |
| JENNER CLOSE   |                   | UNCLASSIFIED                 |
| JERSEY WAY   |                   | UNCLASSIFIED                 |
| JOHN ENGLISH AVENUE  |                   | UNCLASSIFIED                 |
| JOHN RAY STREET  |                   | UNCLASSIFIED                 |
| JOHNSON CLOSE  |                   | UNCLASSIFIED                 |
| JULIEN COURT ROAD  |                   | PRIVATE ROAD                 |
| JULIEN COURT ROAD  |                   | UNCLASSIFIED                 |
| KEATS AVENUE   |                   | UNCLASSIFIED                 |
| KEEBLE WAY   |                   | UNCLASSIFIED                 |
| KENT GARDENS   |                   | UNCLASSIFIED                 |
| KENWORTHY ROAD   |                   | UNCLASSIFIED                 |
| KEYES WAY  |                   | UNCLASSIFIED                 |
| KING WILLIAM ROUNDABOUT  | AT BR'TREE BYPASS | B ROAD                       |
| KINGFISHER GATE  |                   | UNCLASSIFIED                 |
| KING'S ROAD  |                   | UNCLASSIFIED                 |
| KINGSBRIDGE CLOSE  |                   | UNCLASSIFIED                 |
| KIPLING WAY  |                   | UNCLASSIFIED                 |
| KITCHEN FIELD  |                   | UNCLASSIFIED                 |
| KNIGHTS ROAD   |                   | UNCLASSIFIED                 |
| LAKES INDUSTRIAL PARK  |                   | PRIVATE ROAD                 |
| LAKES ROAD   |                   | B ROAD                       |
| LAMBERTS ORCHARD   |                   | UNCLASSIFIED                 |
| LAMMAS DRIVE   |                   | UNCLASSIFIED                 |
| LANCASTER WAY  |                   | UNCLASSIFIED                 |
| LEA CLOSE  |                   | UNCLASSIFIED                 |
| LEATHER LANE   |                   | PRIVATE ROAD                 |
| LEONARD MEWS   |                   | PRIVATE ROAD                 |
| LEYWOOD CLOSE  |                   | PRIVATE ROAD                 |
| LEYWOOD CLOSE  |                   | UNCLASSIFIED                 |
| LIE FIELD CLOSE  |                   | UNCLASSIFIED                 |
| LINFOLD CLOSE  |                   | UNCLASSIFIED                 |
| LINK UNDER BRAINTREE BYPASS                                      |                   | B ROAD                       |
|  |                   | UNCLASSIFIED                 |
| LISTER ROAD  |                   |                              |
|  |                   | UNCLASSIFIED                 |
| LITTLE PASTURE CLOSE   |                   | UNCLASSIFIED<br>UNCLASSIFIED |
| LISTER ROAD<br>LITTLE PASTURE CLOSE<br>LODGE ROAD<br>LONDON ROAD |                   |                              |

List produced under section 36 of the Highways Act. DISTRICT NAME: BRAINTREE

|             | DISTRICT NAME: BRAINTREE |                       |  |
|-------------|--------------------------|-----------------------|--|
| ROAD NAME   | PARISH NAME:             | BRAINTREE AND BOCKING |  |
| LONGACRES   |                          |                       |  |
| LONGLEAF DF | RIVE                     |                       |  |
|             |                          |                       |  |



Information Correct at: 01-APR-2025

LOCATION

| LONGACRES        | UNCLASSIFI         |
|------------------|--------------------|
| LONGLEAF DRIVE   | UNCLASSIFI         |
| LOWER KING       | UNCLASSIFI         |
| LYONS HALL ROAD  | CLASS              |
| MALTINGS VIEW    | UNCLASSIFI         |
| MALYON CLOSE     | UNCLASSIFI         |
| MANOR LANE       | PRIVATE RO         |
| MANOR STREET     | UNCLASSIFI         |
| MANOR STREET     | B RO               |
| MAPLE AVENUE     | UNCLASSIFI         |
| MARKET PLACE     | UNCLASSIFI         |
| MARKET STREET    | FOOTPA             |
| MARKS GARDENS    | UNCLASSIFI         |
| MARKS ROUNDABOUT | JUNCTION A131 A RO |
| MARLBOROUGH ROAD | UNCLASSIFI         |
| MARLOWE CLOSE    | UNCLASSIFI         |
| MARRAM CLOSE     | UNCLASSIFI         |
| MARSHALLS ROAD   | UNCLASSIFI         |
| MARTENS MEADOW   | UNCLASSIFI         |
| MASEFIELD ROAD   | UNCLASSIFI         |
| MAYLANDS DRIVE   | UNCLASSIFI         |
| MAYSENT AVENUE   | UNCLASSIFI         |
| MEADOWSIDE       | UNCLASSIFI         |
| MEGS WAY         | PRIVATE RO         |
| MEGS WAY         | UNCLASSIFI         |
| MERSEA FLEET WAY | UNCLASSIFI         |
| MIDDLE KING      | UNCLASSIFI         |
| MILL COURT       | PRIVATE RO         |
| MILL HILL        | UNCLASSIFI         |
| MILL PARK DRIVE  | UNCLASSIFI         |
| MILLENNIUM WAY   | B RO               |
| MILLERS CLOSE    | UNCLASSIFI         |
| MILTON AVENUE    | UNCLASSIFI         |
| MOORS CROFT      | UNCLASSIFI         |
| MOUNT ROAD       | UNCLASSIFI         |
| MOUNTBATTEN ROAD | UNCLASSIFI         |
| MULLINS ROAD     | UNCLASSIFI         |
| MUNDON ROAD      | PRIVATE RO         |
| MURRAY CLOSE     | UNCLASSIFI         |
| NAYLING ROAD     | UNCLASSIFI         |
| NELSON GARDENS   | UNCLASSIFI         |
| NEW CLOSE        | UNCLASSIFI         |
| NEW STREET       | FOOTPA             |
| NEW STREET       | UNCLASSIFI         |
| NEWNHAM CLOSE    | UNCLASSIFI         |
| NEWTON CLOSE     | UNCLASSIFI         |
|                  |                    |

List produced under section 36 of the Highways Act. DISTRICT NAME: BRAINTREE

ROAD NAME

| NAME | BRAINTREE             | Informatio |
|------|-----------------------|------------|
| AME: | BRAINTREE AND BOCKING | LOCATIO    |
|      |                       |            |
|      |                       |            |
|      |                       |            |
|      |                       |            |
|      |                       |            |
|      |                       |            |
|      |                       |            |
|      |                       |            |
|      |                       |            |
| SE   |                       |            |
|      |                       |            |

Essex Highways

ion Correct at: 01-APR-2025

ON

|   |                | UNCLASSIFIED   |
|---|----------------|--|
| NINEACRES   |                | UNCLASSIFIED   |
| NORFOLK GARDENS   |                | UNCLASSIFIED   |
| NORMANDY WAY  |                | UNCLASSIFIED   |
| NORRIS CLOSE  |                | UNCLASSIFIED   |
| NORTH ROUNDABOUT  |                | B ROAD   |
| NORTH ROUNDABOUT  |                | UNCLASSIFIED   |
| NORTHAMPTON CLOSE   |                | UNCLASSIFIED   |
| NORTHUMBERLAND CLOSE  |                | UNCLASSIFIED   |
| NOTLEY CROSS  |                | B ROAD   |
| NOTLEY ROAD   |                | CLASS III  |
| NOTTAGE CRESCENT  |                | UNCLASSIFIED   |
| NOWELL CLOSE  |                | UNCLASSIFIED   |
| NURSERY DRIVE   |                | UNCLASSIFIED   |
| OAK BUNGALOWS   |                | UNCLASSIFIED   |
| OAK TREE GARDENS  |                | UNCLASSIFIED   |
| OAKLANDS CLOSE  |                | UNCLASSIFIED   |
| OAKLEY ROAD   |                | UNCLASSIFIED   |
| OLD NOTLEY ROAD   |                | UNCLASSIFIED   |
| ORCHARD DRIVE   |                | UNCLASSIFIED   |
| ORION WAY   |                | UNCLASSIFIED   |
| OSIER PLACE   |                | PRIVATE ROAD   |
| OSIER PLACE   |                | PRIVATE STREET   |
| PANFIELD LANE   |                | UNCLASSIFIED   |
| PANFIELD LANE   |                | CLASS III  |
| PANFIELD ROAD   |                | B ROAD   |
| PANNERS ROUNDABOUT  | JUNCTION B1256 | A ROAD   |
| PANTON MEWS   |                | UNCLASSIFIED   |
| PARK DRIVE  |                | UNCLASSIFIED   |
| PARK DRIVE INDUSTRIAL ESTATE  |                | UNCLASSIFIED   |
|   |                |  |
| PARKLANDS   |                | UNCLASSIFIED   |
| PARKLANDS<br>PARR CLOSE   |                |  |
|   |                | UNCLASSIFIED   |
| PARR CLOSE  |                | UNCLASSIFIED<br>UNCLASSIFIED   |
| PARR CLOSE<br>PEACOCK CLOSE   |                | UNCLASSIFIED<br>UNCLASSIFIED<br>UNCLASSIFIED   |
| PARR CLOSE<br>PEACOCK CLOSE<br>PEARL DRIVE  |                | UNCLASSIFIED<br>UNCLASSIFIED<br>UNCLASSIFIED<br>UNCLASSIFIED   |
| PARR CLOSE<br>PEACOCK CLOSE<br>PEARL DRIVE<br>PEARTREE CLOSE  |                | UNCLASSIFIED<br>UNCLASSIFIED<br>UNCLASSIFIED<br>UNCLASSIFIED<br>UNCLASSIFIED   |
| PARR CLOSE<br>PEACOCK CLOSE<br>PEARL DRIVE<br>PEARTREE CLOSE<br>PEEL CRESCENT   |                | UNCLASSIFIED<br>UNCLASSIFIED<br>UNCLASSIFIED<br>UNCLASSIFIED<br>UNCLASSIFIED<br>UNCLASSIFIED   |
| PARR CLOSE<br>PEACOCK CLOSE<br>PEARL DRIVE<br>PEARTREE CLOSE<br>PEEL CRESCENT<br>PEGASUS WAY  |                | UNCLASSIFIED<br>UNCLASSIFIED<br>UNCLASSIFIED<br>UNCLASSIFIED<br>UNCLASSIFIED<br>UNCLASSIFIED<br>UNCLASSIFIED   |
| PARR CLOSE<br>PEACOCK CLOSE<br>PEARL DRIVE<br>PEARTREE CLOSE<br>PEEL CRESCENT<br>PEGASUS WAY<br>PENN MEWS   |                | UNCLASSIFIED<br>UNCLASSIFIED<br>UNCLASSIFIED<br>UNCLASSIFIED<br>UNCLASSIFIED<br>UNCLASSIFIED<br>UNCLASSIFIED<br>PRIVATE ROAD   |
| PARR CLOSE<br>PEACOCK CLOSE<br>PEARL DRIVE<br>PEARTREE CLOSE<br>PEEL CRESCENT<br>PEGASUS WAY<br>PENN MEWS<br>PENTICTON ROAD   |                | UNCLASSIFIED<br>UNCLASSIFIED<br>UNCLASSIFIED<br>UNCLASSIFIED<br>UNCLASSIFIED<br>UNCLASSIFIED<br>UNCLASSIFIED<br>PRIVATE ROAD<br>PRIVATE STREET   |
| PARR CLOSE<br>PEACOCK CLOSE<br>PEARL DRIVE<br>PEARTREE CLOSE<br>PEEL CRESCENT<br>PEGASUS WAY<br>PENN MEWS<br>PENTICTON ROAD<br>PERRYFIELDS  |                | UNCLASSIFIED<br>UNCLASSIFIED<br>UNCLASSIFIED<br>UNCLASSIFIED<br>UNCLASSIFIED<br>UNCLASSIFIED<br>UNCLASSIFIED<br>PRIVATE ROAD<br>PRIVATE STREET<br>PRIVATE ROAD<br>UNCLASSIFIED                                 |
| PARR CLOSE<br>PEACOCK CLOSE<br>PEARL DRIVE<br>PEARTREE CLOSE<br>PEEL CRESCENT<br>PEGASUS WAY<br>PENN MEWS<br>PENTICTON ROAD<br>PERRYFIELDS<br>PERRYFIELDS   |                | UNCLASSIFIED<br>UNCLASSIFIED<br>UNCLASSIFIED<br>UNCLASSIFIED<br>UNCLASSIFIED<br>UNCLASSIFIED<br>UNCLASSIFIED<br>PRIVATE ROAD<br>PRIVATE STREET<br>PRIVATE ROAD<br>UNCLASSIFIED<br>UNCLASSIFIED                 |
| PARR CLOSE<br>PEACOCK CLOSE<br>PEARL DRIVE<br>PEARTREE CLOSE<br>PEEL CRESCENT<br>PEGASUS WAY<br>PENN MEWS<br>PENTICTON ROAD<br>PERRYFIELDS<br>PERRYFIELDS<br>PETER TAYLOR AVENUE<br>PHILLIPS CHASE                    |                | UNCLASSIFIED<br>UNCLASSIFIED<br>UNCLASSIFIED<br>UNCLASSIFIED<br>UNCLASSIFIED<br>UNCLASSIFIED<br>UNCLASSIFIED<br>PRIVATE ROAD<br>PRIVATE STREET<br>PRIVATE ROAD<br>UNCLASSIFIED<br>UNCLASSIFIED<br>UNCLASSIFIED |
| PARR CLOSE<br>PEACOCK CLOSE<br>PEARL DRIVE<br>PEARTREE CLOSE<br>PEEL CRESCENT<br>PEGASUS WAY<br>PENN MEWS<br>PENTICTON ROAD<br>PERRYFIELDS<br>PERRYFIELDS<br>PETER TAYLOR AVENUE                                      |                | UNCLASSIFIED<br>UNCLASSIFIED<br>UNCLASSIFIED<br>UNCLASSIFIED<br>UNCLASSIFIED<br>UNCLASSIFIED<br>UNCLASSIFIED<br>PRIVATE ROAD<br>PRIVATE STREET<br>PRIVATE ROAD<br>UNCLASSIFIED<br>UNCLASSIFIED<br>B ROAD       |
| PARR CLOSE<br>PEACOCK CLOSE<br>PEARL DRIVE<br>PEARTREE CLOSE<br>PEEL CRESCENT<br>PEGASUS WAY<br>PENN MEWS<br>PENTICTON ROAD<br>PERRYFIELDS<br>PERRYFIELDS<br>PETER TAYLOR AVENUE<br>PHILLIPS CHASE<br>PIERREFITTE WAY |                | UNCLASSIFIED<br>UNCLASSIFIED<br>UNCLASSIFIED<br>UNCLASSIFIED<br>UNCLASSIFIED<br>UNCLASSIFIED<br>UNCLASSIFIED<br>PRIVATE ROAD<br>PRIVATE STREET<br>PRIVATE ROAD<br>UNCLASSIFIED<br>UNCLASSIFIED<br>UNCLASSIFIED |

PARISH NAME: BRAINTREE AND BOCKING

List produced under section 36 of the Highways Act. DISTRICT NAME: <u>BRAINTREE</u>

ROAD NAME



Information Correct at: 01-APR-2025

LOCATION

STATUS

| PLAINS FIELD                  | UNCLASSIFIED             |
|-------------------------------|--------------------------|
| PLAINS FIELD                  | PRIVATE ROAD             |
| PLAITERS WAY                  | UNCLASSIFIED             |
| PODS BROOK ROAD               | B ROAD                   |
| PORTERS FIELD                 | UNCLASSIFIED             |
| PORTLAND CLOSE                | UNCLASSIFIED             |
| PROGRESS COURT                | UNCLASSIFIED             |
|                               |                          |
| PUNDERS FIELD                 | PRIVATE ROAD             |
|                               | UNCLASSIFIED             |
| PYGOT PLACE                   | UNCLASSIFIED             |
|                               | CLASS III                |
| QUEENBOROUGH LANE             | PRIVATE ROAD             |
| QUEENS ROAD                   | UNCLASSIFIED             |
| RAILWAY STREET                | B ROAD                   |
| RANA COURT                    | UNCLASSIFIED             |
| RANA DRIVE                    | PRIVATE ROAD             |
| RANA DRIVE                    | UNCLASSIFIED             |
| RAYLEIGH CLOSE                | UNCLASSIFIED             |
| RAYNE ROAD                    | CLASS III                |
| RAYNE ROAD                    | B ROAD                   |
| REED MEADOWS                  | UNCLASSIFIED             |
| RIFLE HILL                    | UNCLASSIFIED             |
| RIVER MEAD                    | UNCLASSIFIED             |
| RIVER VIEW                    | FOOTPATH                 |
| ROCHESTER CLOSE               | UNCLASSIFIED             |
| RODNEY GARDENS                | UNCLASSIFIED             |
| ROMAN COURT                   | PRIVATE ROAD             |
| ROMNEY CLOSE                  | UNCLASSIFIED             |
| ROSE GARDENS                  | PRIVATE ROAD             |
| ROSE HILL                     | UNCLASSIFIED             |
| ROSEMARY AVENUE               | UNCLASSIFIED             |
| ROSEVAL ROUNDABOUT            | AT BR'TREE BYPASS B ROAD |
| RUE DES JEUNES                | PRIVATE ROAD             |
| RUSHMOOR DRIVE                | UNCLASSIFIED             |
| RUSSET CLOSE                  | UNCLASSIFIED             |
| RUSTIC CLOSE                  | UNCLASSIFIED             |
| RUTLAND GARDENS               | UNCLASSIFIED             |
| RYE GRASS WAY                 | UNCLASSIFIED             |
| SALCOMBE ROAD                 | UNCLASSIFIED             |
| SALCOTT CREEK COURT           | PRIVATE ROAD             |
| SAMUEL COURTAULD AVENUE       | UNCLASSIFIED             |
| SANDWICH CLOSE                | UNCLASSIFIED             |
| SAUNDERS AVENUE               | UNCLASSIFIED             |
| SAUNDERS AVENUE<br>SAXON BANK | UNCLASSIFIED             |
|                               |                          |
|                               |                          |
| SCHOOL WALK                   | UNCLASSIFIED             |

List produced under section 36 of the Highways Act.

DISTRICT NAME: BRAINTREE

ROAD NAME

PARISH NAME: BRAINTREE AND BOCKING

Essex

LOCATION

STATUS

| SCOTT CLOSE             | UNCLASSIFIED |
|-------------------------|--------------|
| SEDGEFIELD WAY          | UNCLASSIFIED |
| SEWAGE WORKS ROAD       | PRIVATE ROAD |
| SHAKESPEARE CLOSE       | UNCLASSIFIED |
| SHEENE GROVE            | UNCLASSIFIED |
| SILKS WAY               | PRIVATE ROAD |
| SIX BELLS COURT         | PRIVATE ROAD |
| SIX BELLS COURT         | UNCLASSIFIED |
| SKIPPER COURT           | UNCLASSIFIED |
| SKITTS HILL             | UNCLASSIFIED |
| SLOUGH HOUSE CLOSE      | PRIVATE ROAD |
| SNOWBERRY COURT         | PRIVATE ROAD |
| SOUTH STREET            | B ROAD       |
| SOVEREIGN CLOSE         | UNCLASSIFIED |
| SPECKLED WOOD COURT     | UNCLASSIFIED |
| SPENCER SQUARE          | PRIVATE ROAD |
| SPRINGFIELDS            | UNCLASSIFIED |
| SPRINGMEAD              | UNCLASSIFIED |
| SPRINGWOOD DRIVE        | UNCLASSIFIED |
| SPRINGWOOD ROUNDABOUT   | B ROAD       |
| ST JAMES ROAD           | UNCLASSIFIED |
| ST JOHNS AVENUE         | UNCLASSIFIED |
| ST JOHNS AVENUE         | PRIVATE ROAD |
| ST LAWRENCE COURT       | PRIVATE ROAD |
| ST MARY'S ROAD          | UNCLASSIFIED |
| ST MICHAEL'S COURT      | PRIVATE ROAD |
| ST MICHAELS LANE        | UNCLASSIFIED |
| ST MICHAELS ROAD        | B ROAD       |
| ST NICHOLAS GARDENS     | PRIVATE ROAD |
| ST PETERS CLOSE         | UNCLASSIFIED |
| ST PETERS IN THE FIELDS | PRIVATE ROAD |
| ST PETERS ROAD          | UNCLASSIFIED |
| ST VINCENT CHASE        | UNCLASSIFIED |
| STAFFORD CRESCENT       | UNCLASSIFIED |
| STANES ROAD             | UNCLASSIFIED |
| STATION APPROACH        | UNCLASSIFIED |
| STATION ROAD            | PRIVATE ROAD |
| STEPHENSON ROAD         | UNCLASSIFIED |
| STONE CLOSE             | UNCLASSIFIED |
| STOUR COURT             | UNCLASSIFIED |
| STRAWBERRY CLOSE        | UNCLASSIFIED |
| STRUDWICK CLOSE         | UNCLASSIFIED |
| STUARTS WAY             | PRIVATE ROAD |
| STUBBS LANE             | UNCLASSIFIED |
| SUN LIDO SQUARE GARDENS | UNCLASSIFIED |
| SUNNYFIELDS ROAD        | UNCLASSIFIED |
|                         |              |

#### Highway

| Highways and Transportation Department              | Essex                          |
|---|--------------------------------|
| List produced under section 36 of the Highways Act. | Highways                       |
| DISTRICT NAME: BRAINTREE                            | Information Correct at : 01-AP |
| ROAD NAME PARISH NAME: BRAINTREE AND BOCKING        | LOCATION                       |
|   |                                |
| SUNNYSIDE   |                                |
| SWAN SIDE   |                                |
| SWIFT CLOSE   |                                |
| SWINBOURNE DRIVE                                    |                                |
| SYCAMORE GROVE                                      |                                |
| TABOR AVENUE  |                                |
| TAMDOWN WAY   |                                |
| TANNERS MEADOW                                      |                                |
| TANNERS MEADOW                                      |                                |
| TAPESTRY WALK                                       |                                |
| TELFORD ROAD  |                                |
| TEMPLAR ROAD  |                                |
| TEMPLAR ROAD  |                                |
| TENNYSON CLOSE                                      |                                |
| TENTER CLOSE  |                                |
| THACKERAY CLOSE                                     |                                |
| THAMES CLOSE  |                                |
| THE AVENUE  |                                |
| THE CHASEWAY  |                                |
| THE CLOISTERS                                       |                                |
| THE DEANERY   |                                |
| THE KENTINGS  |                                |
| THE LEY   |                                |
| THE LILLIES   |                                |
| THE LINDENS   |                                |
| THE MULBERRIES                                      |                                |
| THE RIDGEWAY  |                                |
| THE SPINNEY   |                                |
| THISTLEY GREEN ROAD                                 |                                |
| THRESHER RISE                                       |                                |

| THE CLOISTERS       | UNCLASSIFIED |
|---------------------|--------------|
| THE DEANERY         | UNCLASSIFIED |
| THE KENTINGS        | UNCLASSIFIED |
| THE LEY             | UNCLASSIFIED |
| THE LILLIES         | UNCLASSIFIED |
| THE LINDENS         | UNCLASSIFIED |
| THE MULBERRIES      | PRIVATE ROAD |
| THE RIDGEWAY        | UNCLASSIFIED |
| THE SPINNEY         | PRIVATE ROAD |
| THISTLEY GREEN ROAD | UNCLASSIFIED |
| THRESHER RISE       | UNCLASSIFIED |
| TIDESWELL CLOSE     | UNCLASSIFIED |
| TORTOISESHELL WAY   | UNCLASSIFIED |
| TRAFALGAR WAY       | UNCLASSIFIED |
| TRINOVANTIAN WAY    | UNCLASSIFIED |
| TROTTERS FIELD      | UNCLASSIFIED |
| TURNPIKE PLACE      | PRIVATE ROAD |
| TWELVE ACRES        | UNCLASSIFIED |
| VALLEY ROAD         | PRIVATE ROAD |
| VANGUARD WAY        | PRIVATE ROAD |
| VAUXHALL DRIVE      | UNCLASSIFIED |
| VERNON WAY          | UNCLASSIFIED |
| VICTORIA STREET     | UNCLASSIFIED |
| VICTORY GARDENS     | PRIVATE ROAD |
| WAINWRIGHT AVENUE   | UNCLASSIFIED |
| WALNUT GROVE        | UNCLASSIFIED |
| WARLEY CLOSE        | UNCLASSIFIED |



PR-2025

STATUS

UNCLASSIFIED

UNCLASSIFIED

UNCLASSIFIED

PRIVATE ROAD

UNCLASSIFIED

UNCLASSIFIED

PRIVATE ROAD

PRIVATE ROAD

UNCLASSIFIED

PRIVATE ROAD

UNCLASSIFIED

UNCLASSIFIED

PRIVATE ROAD

UNCLASSIFIED

PRIVATE ROAD

UNCLASSIFIED

UNCLASSIFIED

UNCLASSIFIED

PRIVATE ROAD

List produced under section 36 of the Highways Act. DISTRICT NAME: BRAINTREE

PARISH NAME: BRAINTREE AND BOCKING

|              | <br> | <br> | <br>_ | - |
|--------------|------|------|-------|---|
| WARNE AVENUE |      |      |       |   |
| WARNER DRIVE |      |      |       |   |

| WARRENSIDE                    |
|-------------------------------|
| WARWICK CLOSE                 |
| WASHALL DRIVE                 |
| WELLINGTON CLOSE              |
| WENTWORTH CRESCENT            |
| WESTBOUND SLIP TO LONDON ROAD |
| WESTERGREEN MEADOW            |
|                               |

WARREN ROAD

WESTMINSTER GARDENS WHEATLEY AVENUE

| WHEATSHEAF ROAD |  |
|-----------------|--|
|                 |  |
|                 |  |
|                 |  |

WICKHAM CRESCENT

WICKS CLOSE

WILLIAMS DRIVE

WILLINGALE ROAD

WINDMILL GARDENS WINDSOR GARDENS

WILLOUGHBYS LANE

WINGATE CLOSE

WINSTON CLOSE

WOODFIELD ROAD

WOODLANDS

WOODRUSH CLOSE WOOLPACK LANE



WORCESTER CLOSE

WORDSWORTH ROAD

WRIGHT COURT

YORK GARDENS

TOTAL





Information Correct at: 01-APR-2025

STATUS



UNCLASSIFIED PRIVATE ROAD

UNCLASSIFIED UNCLASSIFIED UNCLASSIFIED UNCLASSIFIED UNCLASSIFIED UNCLASSIFIED

A ROAD

UNCLASSIFIED

UNCLASSIFIED

UNCLASSIFIED

PRIVATE ROAD

UNCLASSIFIED

PRIVATE ROAD UNCLASSIFIED

PRIVATE ROAD

UNCLASSIFIED

PRIVATE ROAD


UNCLASSIFIED



HILL HOUSE FARM

ACCESS TO CAR

PARK



DISTRICT NAME: BRAINTREE

ROAD NAME PARISH NAME: BULMER



Information Correct at: 01-APR-2025

LOCATION

| ACCESS TO FOOTPATH 30 |    | UNCLASSIFIED |
|-----------------------|----|--------------|
| BALLINGDON HILL       |    | A ROAD       |
| BULMER STREET         |    | CLASS III    |
| CHURCH MEADOW         |    | UNCLASSIFIED |
| CHURCH ROAD           |    | CLASS III    |
| FINCH HILL            |    | CLASS III    |
| GENTRYS FARM ROAD     |    | UNCLASSIFIED |
| GREEN LANE            |    | UNCLASSIFIED |
| HEDINGHAM ROAD        |    | CLASS III    |
| KITCHEN HILL          |    | CLASS III    |
| OLD CHURCH LANE       |    | UNCLASSIFIED |
| PARK LANE             |    | UNCLASSIFIED |
| RYES LANE             |    | UNCLASSIFIED |
| SANDY LANE            |    | UNCLASSIFIED |
| SMEETHAM HALL LANE    |    | UNCLASSIFIED |
| ST ANDREWS RISE       |    | UNCLASSIFIED |
| SUDBURY ROAD          |    | CLASS III    |
| SUDBURY ROAD          |    | A ROAD       |
| VICARS ORCHARD        |    | UNCLASSIFIED |
| TOTAL                 | 19 |              |

List produced under section 36 of the Highways Act.

DISTRICT NAME: BRAINTREE

ROAD NAME PARISH NAME: BURES HAMLET

Information Correct at : 01-APR-2025

LOCATION

STATUS

| ALPHAMSTONE ROAD      |    | UNCLASSIFIED |
|-----------------------|----|--------------|
| BRIDGE STREET         |    | B ROAD       |
| CAMBRIDGE WAY         |    | UNCLASSIFIED |
| COLCHESTER ROAD       |    | B ROAD       |
| COLNE ROAD            |    | CLASS III    |
| COUNTESS CROSS ROAD   |    | UNCLASSIFIED |
| CRAIG'S HILL          |    | UNCLASSIFIED |
| HALL ROAD             |    | CLASS III    |
| HAMLET COURT          |    | UNCLASSIFIED |
| HORNES GREEN ROAD     |    | UNCLASSIFIED |
| LAMARSH HILL          |    | CLASS III    |
| LOWER JENNIES LANE    |    | UNCLASSIFIED |
| MALTINGS CLOSE        |    | PRIVATE ROAD |
| NEW CUT               |    | PRIVATE ROAD |
| NORMANDIE WAY         |    | UNCLASSIFIED |
| PARSONAGE GROVE       |    | UNCLASSIFIED |
| PEYTON HALL ROAD      |    | CLASS III    |
| POLSTEAD FARM ROAD    |    | UNCLASSIFIED |
| RAVENSFIELD FARM ROAD |    | UNCLASSIFIED |
| STATION HILL          |    | CLASS III    |
| THE PADDOCKS          |    | UNCLASSIFIED |
| WATER LANE            |    | UNCLASSIFIED |
| TOTAL                 | 22 |              |



List produced under section 36 of the Highways Act.

DISTRICT NAME: BRAINTREE

ROAD NAME PARISH NA

PARISH NAME: <u>CASTLE HEDINGHAM</u>



Information Correct at : 01-APR-2025

LOCATION

STATUS

| BAYLEY STREET         | CLASS III    |
|-----------------------|--------------|
| BOWMANS PARK          | UNCLASSIFIED |
| CASTLE CLOSE          | PRIVATE ROAD |
| CASTLE LANE           | UNCLASSIFIED |
| CHURCH LANE           | UNCLASSIFIED |
| CHURCHPONDS           | UNCLASSIFIED |
| CROWN STREET          | UNCLASSIFIED |
| DELVYN'S LANE         | UNCLASSIFIED |
| FALCON LANE           | PRIVATE ROAD |
| FALCON SQUARE         | UNCLASSIFIED |
| FARMS LANE            | UNCLASSIFIED |
| GRAVES HALL ROAD      | UNCLASSIFIED |
| GREAT LODGE LANE      | UNCLASSIFIED |
| GREAT MAPLESTEAD ROAD | CLASS III    |
| KING STREET           | UNCLASSIFIED |
| KIRBY HALL ROAD       | UNCLASSIFIED |
| LUCES LANE            | UNCLASSIFIED |
| NEW PARK              | UNCLASSIFIED |
| NUNNERY STREET        | CLASS III    |
| PARK VALE CLOSE       | UNCLASSIFIED |
| POTTERY LANE          | PRIVATE ROAD |
| PRIORY WOOD           | PRIVATE ROAD |
| QUEEN STREET          | CLASS III    |
| ROOKWOODS ROAD        | UNCLASSIFIED |
| ROSEMARY LANE         | UNCLASSIFIED |
| SHEEPCOT ROAD         | CLASS III    |
| ST JAMES CUT          | UNCLASSIFIED |
| ST JAMES STREET       | CLASS III    |
| SUDBURY HILL          | CLASS III    |
| SUDBURY ROAD          | CLASS III    |
| YELDHAM ROAD          | A ROAD       |
| TOTAL                 | 31           |

List produced under section 36 of the Highways Act.

DISTRICT NAME: <u>BRAINTREE</u> PARISH NAME: <u>COGGESHALL</u>

ROAD NAME



Information Correct at: 01-APR-2025

LOCATION

STATUS

| ABBEY LANE               | PRIVATE ROAD               |
|--------------------------|----------------------------|
| ABBEY LANE               | UNCLASSIFIED               |
| ALBERT GARDENS           | PRIVATE ROAD               |
| ALBERT PLACE             | UNCLASSIFIED               |
| AMBRIDGE ROAD            | UNCLASSIFIED               |
| BARN VIEW ROAD           | PRIVATE ROAD               |
| BARN VIEW ROAD           | UNCLASSIFIED               |
| BRICK KILN CLOSE         | UNCLASSIFIED               |
| BRICK KILN CLOSE         | PRIVATE ROAD               |
| BRIDGE STREET            | B ROAD                     |
| BUCKLEY'S LANE           | UNCLASSIFIED               |
| BUXTON ROAD              | UNCLASSIFIED               |
| BYPASS LINK              | A120 BYPASS WEST CLASS III |
| CHURCH GREEN             | CLASS III                  |
| CHURCH STREET            | CLASS III                  |
| CHURCHFIELD ROAD         | UNCLASSIFIED               |
| COGGESHALL BYPASS        | A ROAD                     |
| COGGESHALL ROAD          | A ROAD                     |
| COLCHESTER ROAD          | B ROAD                     |
| COLCHESTER ROAD          | A ROAD                     |
| COLCHESTER ROAD          | UNCLASSIFIED               |
| COLNE ROAD               | B ROAD                     |
| COLNE ROAD               | UNCLASSIFIED               |
| COLNE ROAD               | CLASS III                  |
| CULVERT CLOSE            | PRIVATE ROAD               |
| CUTHEDGE LANE            | UNCLASSIFIED               |
| DAMPIER ROAD             | UNCLASSIFIED               |
| EAST STREET              | B ROAD                     |
| FABIANS CLOSE            | UNCLASSIFIED               |
| FEERING ROAD             | CLASS III                  |
| GARDENERS ROW            | UNCLASSIFIED               |
| GEOFFREY BLACKWELL CLOSE | UNCLASSIFIED               |
| GRANGE HILL              | B ROAD                     |
| GREENACRES               | PRIVATE ROAD               |
| GURTON ROAD              | UNCLASSIFIED               |
| HAWKES ROAD              | UNCLASSIFIED               |
| HILL ROAD                | PRIVATE ROAD               |
| HILL ROAD                | UNCLASSIFIED               |
| HITCHAM ROAD             | UNCLASSIFIED               |
| HOMEWEAVE HOUSE          | PRIVATE ROAD               |
| HONEYWOOD AVENUE         | UNCLASSIFIED               |
| HOUCHIN'S LANE           | UNCLASSIFIED               |
| HOVELLS FARM ROAD        | UNCLASSIFIED               |
| JAGGARDS ROAD            | UNCLASSIFIED               |
| KELVEDON ROAD            | B ROAD                     |
| KINGS ACRE               | UNCLASSIFIED               |

List produced under section 36 of the Highways Act.

DISTRICT NAME: BRAINTREE PARISH NAME: COGGESHALL

ROAD NAME

**Essex** Highways

Information Correct at : 01-APR-2025

LOCATION

STATUS

| KINGS ACRE                      | PRIVATE ROAD |
|---------------------------------|--------------|
|                                 | UNCLASSIFIED |
| KNIGHTS ROAD                    | UNCLASSIFIED |
|                                 |              |
| MARKET END<br>MARKET HILL       | B ROAD       |
| MARKE I HILL<br>MARKS HALL ROAD | UNCLASSIFIED |
|                                 |              |
|                                 | PRIVATE ROAD |
|                                 | UNCLASSIFIED |
| MONKSWOOD LANE                  | UNCLASSIFIED |
| MOUNT ROAD                      | UNCLASSIFIED |
| MYNEER PARK                     | UNCLASSIFIED |
|                                 | UNCLASSIFIED |
| OLD ROAD                        | UNCLASSIFIED |
| PAYCOCKE WAY                    | UNCLASSIFIED |
| POINTWELL LANE                  | UNCLASSIFIED |
| POTASH FARM ROAD                | UNCLASSIFIED |
| PRAIL COURT                     | PRIVATE ROAD |
| PRENTICE PLACE                  | UNCLASSIFIED |
| PRIORS WAY                      | PRIVATE ROAD |
| PRIORS WAY                      | UNCLASSIFIED |
|                                 | UNCLASSIFIED |
| RECTORY LANE                    | UNCLASSIFIED |
| ROBINSBRIDGE ROAD               | UNCLASSIFIED |
| ROBINSBRIDGE ROAD               | PRIVATE ROAD |
| SCRIP'S ROAD                    | UNCLASSIFIED |
| ST ANNES CLOSE                  | UNCLASSIFIED |
| ST NICHOLAS WAY                 | UNCLASSIFIED |
| ST PETERS ROAD                  | CLASS III    |
| STONEHAM STREET                 | UNCLASSIFIED |
| TEY ROAD                        | UNCLASSIFIED |
| THE BRAMLEYS                    | UNCLASSIFIED |
| THE GRAVEL                      | UNCLASSIFIED |
| THE GREENWAYS                   | UNCLASSIFIED |
| TILKEY ROAD                     | UNCLASSIFIED |
| TILKEY ROAD                     | PRIVATE ROAD |
| TURNER MEWS                     | UNCLASSIFIED |
| USHERS MEADOW                   | UNCLASSIFIED |
| VANE LANE                       | UNCLASSIFIED |
| VESTA CLOSE                     | PRIVATE ROAD |
| VESTA CLOSE                     | UNCLASSIFIED |
| WALFORD WAY                     | UNCLASSIFIED |
| WEST STREET                     | CLASS III    |
| WESTFIELD DRIVE                 | UNCLASSIFIED |
| WINDMILL FIELDS                 | UNCLASSIFIED |
| WISDOMS GREEN                   | UNCLASSIFIED |
| WISDOMS GREEN                   | PRIVATE ROAD |
|                                 |              |

List produced under section 36 of the Highways Act.

DISTRICT NAME: BRAINTREE

ROAD NAME PARISH NAME: COGGESHALL

TOTAL

92



List produced under section 36 of the Highways Act.

DISTRICT NAME: BRAINTREE

ROAD NAME PARISH NAME:

PARISH NAME: <u>COLNE ENGAINE</u>



Information Correct at: 01-APR-2025

LOCATION

| BRICKHOUSE ROAD     |                | UNCLASSIFIED |
|---------------------|----------------|--------------|
| BROOK STREET        |                | CLASS III    |
| BUNTINGS GREEN ROAD |                | UNCLASSIFIED |
| CHURCH LANE         | REAR OF CHURCH | UNCLASSIFIED |
| CHURCH STREET       |                | CLASS III    |
| COLNE ENGAINE ROAD  |                | UNCLASSIFIED |
| COLNE PARK ROAD     |                | CLASS III    |
| COUNTESS CROSS      |                | CLASS III    |
| COUNTESS CROSS ROAD |                | UNCLASSIFIED |
| CRICKS ROAD         |                | CLASS III    |
| CROSSWAYS           |                | UNCLASSIFIED |
| ELMS HALL ROAD      |                | UNCLASSIFIED |
| GREEN FARM ROAD     |                | UNCLASSIFIED |
| GREENWAY            |                | UNCLASSIFIED |
| HIGH CROFT          |                | UNCLASSIFIED |
| HIGH CROFT          |                | PRIVATE ROAD |
| LANGLEY MILL ROAD   |                | UNCLASSIFIED |
| LAWSHALL'S HILL     |                | CLASS III    |
| MILL LANE           |                | CLASS III    |
| ODDCROFT            |                | UNCLASSIFIED |
| OVERHALL HILL       |                | UNCLASSIFIED |
| PEBMARSH ROAD       |                | CLASS III    |
| RAINBOW WAY         |                | UNCLASSIFIED |
| RECTORY ROAD        |                | UNCLASSIFIED |
| SHELLCROFT          |                | UNCLASSIFIED |
| STATION ROAD        |                | CLASS III    |
| STONEBRIDGE HILL    |                | A ROAD       |
| THE GREEN           |                | CLASS III    |
| THE GREEN           |                | UNCLASSIFIED |
| TOTAL               | 29             |              |

List produced under section 36 of the Highways Act.

DISTRICT NAME: BRAINTREE

ROAD NAME PARISH NAME: <u>CRESSING</u>

**Essex** Highways

Information Correct at: 01-APR-2025

LOCATION

| APPLETREE CLOSE          |                | PRIVATE ROAD |
|--------------------------|----------------|--------------|
| ASHES ROAD               |                | CLASS III    |
| BENTON CLOSE             |                | UNCLASSIFIED |
| BOARS TYE ROAD           |                | CLASS III    |
| BRAINTREE BYPASS         |                | A ROAD       |
| BRAINTREE ROAD           |                | B ROAD       |
| BULFORD CLOSE            |                | UNCLASSIFIED |
| BULFORD MILL LANE        |                | UNCLASSIFIED |
| CHURCH ROAD              |                | UNCLASSIFIED |
| CLAUD INCE AVENUE        |                | UNCLASSIFIED |
| CRESSING ROAD            |                | B ROAD       |
| CRESSING ROAD            |                | CLASS III    |
| CRESSING ROAD ROUNDABOUT |                | B ROAD       |
| CROZIER DRIVE            |                | PRIVATE ROAD |
| EVELYN WOOD ROAD         |                | UNCLASSIFIED |
| GALLEY ROUNDABOUT        | JUNCTION B1018 | A ROAD       |
| HALLS GROVE              |                | PRIVATE ROAD |
| HAWBUSH GREEN            |                | UNCLASSIFIED |
| HEYCROFT DRIVE           |                | UNCLASSIFIED |
| HOMEFIELD WAY            |                | UNCLASSIFIED |
| HOWLETT PLACE            |                | PRIVATE ROAD |
| ISLAND SITE ROAD         |                | UNCLASSIFIED |
| JEFFREYS ROAD            |                | UNCLASSIFIED |
| LANHAM FARM ROAD         |                | UNCLASSIFIED |
| LANHAM GREEN ROAD        |                | CLASS III    |
| LANHAM GREEN ROAD        |                | UNCLASSIFIED |
| LONG GREEN               |                | CLASS III    |
| LONGACRE ROAD            |                | UNCLASSIFIED |
| MILL LANE                |                | UNCLASSIFIED |
| MILLENNIUM WAY           |                | B ROAD       |
| MOSS END                 |                | PRIVATE ROAD |
| PAPLEY ROAD              |                | UNCLASSIFIED |
| PAPLEY ROAD              |                | PRIVATE ROAD |
| PETTIT WAY               |                | UNCLASSIFIED |
| POLECAT ROAD             |                | UNCLASSIFIED |
| RECREATION CLOSE         |                | UNCLASSIFIED |
| RIDLANDS CLOSE           |                | UNCLASSIFIED |
| SHARDLOES LANE           |                | UNCLASSIFIED |
| SHELLEYS LANE            |                | PRIVATE ROAD |
| STATION ROAD             |                | UNCLASSIFIED |
| STILEMANS WOOD           |                | UNCLASSIFIED |
| SUTTON PARK              |                | PRIVATE ROAD |
| TEMPLE LANE              |                | CLASS III    |
| THE CLOSE                |                | PRIVATE ROAD |
| THE STREET               |                | UNCLASSIFIED |
| THE WESTERINGS           |                | UNCLASSIFIED |

| Highways and Transportation Department<br>List produced under section 36 of the Highways Act.<br>DISTRICT NAME: <u>BRAINTREE</u><br>PARISH NAME: <u>CRESSING</u> | H<br>Information Co | Page 32<br>ghways |
|--|---------------------|-------------------|
|  | LOCATION            | STATUS            |
| WITHAM ROAD  |                     | B ROAD            |
| WRIGHTS AVENUE   |                     | UNCLASSIFIED      |
| TOTAL  | 48                  |                   |

List produced under section 36 of the Highways Act.

DISTRICT NAME: BRAINTREE

ROAD NAME PARISH NAME: EARLS COLNE

**Essex** Highways

Information Correct at : 01-APR-2025

LOCATION

STATUS

| SWALLOW FIELDUNCLASSIFIEDTEY ROADUNCLASSIFIEDTEY ROAD CLOSEUNCLASSIFIEDTHE CASTINGSUNCLASSIFIEDTHE CROFTPRIVATE ROAD  | AMERICA ROAD      | UNCLASSIFIED   |
|---|-------------------|----------------|
| BUINNE BROCK VIEWPRIVATE ROADBURRYOWS ROADUNCLASSIFIEDCHURCH HILLA ROADCOGGESHALL ROADB ROADCURCH ROADCLASSI IEDCURCH ROADUNCLASSIFIEDDUDLEY ROADUNCLASSIFIEDDUDLEY ROADUNCLASSIFIEDDUDLEY ROADUNCLASSIFIEDDUDLEY ROADCLASSI IIIFOUNDRY LANECLASSI IIIFOUNDRY LANECLASSI IIIHILLE BUNNIESUNCLASSIFIEDHILLE BUNNIESUNCLASSIFIEDHOLDEN WAYPRIVATE ROADHOLDEN WAYPRIVATE ROADLOWEFIELDSUNCLASSIFIEDLOWEFIELDSUNCLASSIFIEDLOWEFIELDSUNCLASSIFIEDMONKS ROADUNCLASSIFIEDMONKS ROADUNCLASSIFIEDMONKS ROADUNCLASSIFIEDMONKS ROADUNCLASSIFIEDMONKS ROADUNCLASSIFIEDNONKS ROADUNCLASSIFIEDNONKS ROADUNCLASSIFIEDNONKS ROADUNCLASSIFIEDNONKS ROADUNCLASSIFIEDNONKS ROADUNCLASSIFIEDNONKS ROADUNCLASSIFIEDNONKS ROADUNCLASSIFIEDNONKS ROADUNCLASSIFIEDNONKS ROADUNCLASSIFIEDROADUNCLASSIFIEDROADUNCLASSIFIEDROADUNCLASSIFI  | ATLAS COURT       | UNCLASSIFIED   |
| BURNTHOUSE ROADUNCLASSIFIEDBURNOWS ROADUNCLASSIFIEDCHURCH HILLA ROADCOGGESHALL ROADB ROADCURDS ROADCLASSDE VERE ROADUNCLASSIFIEDDUDLEY ROADUNCLASSIFIEDDUDLEY ROADCLASS IIIFOUNDRY LANECLASS IIIFOUNDRY LANECLASS IIIHILS TEAD ROADCLASS IIIHILS TEAD ROADCLASS IIIHILS TEAD ROADCLASS IIIHILD STREETA ROADHILL ELINNIESUNCLASSIFIEDHOLDEN WAYPRIVATE ROADHUNT ROADUNCLASSIFIEDJOSSELIN CLOSEUNCLASSIFIEDLOWEFIELDSUNCLASSIFIEDLOWEFIELDSUNCLASSIFIEDLOWEFIELDSUNCLASSIFIEDLOWEFIELDSUNCLASSIFIEDMASSINGHAM DRIVEUNCLASSIFIEDNONKS ROADUNCLASSIFIEDNONKS ROADUNCLASSIFIEDNONKS ROADUNCLASSIFIEDNONKS ROADUNCLASSIFIEDNONKS ROADUNCLASSIFIEDNONKS ROADUNCLASSIFIEDNONKS ROADUNCLASSIFIEDNONKS ROADUNCLASSIFIEDNONKS ROADUNCLASSIFIEDNONKACOURTPRIVATE ROADUNCLASSIFIEDUNCLASSIFIEDNONKACOADUNCLASSIFIEDNONKACOADUNCLASSIFIEDNONKACOADUNCLASSIFIEDNONKACOADUNCLASSIFIEDNONKACOADUNCLASSIFIEDNONKACOADUNCLASSIFIEDNONKACOADUNCLASSIFIEDNONKACOADUNCLA  | ATLAS ROAD        | UNCLASSIFIED   |
| BURROWS ROAD     UNCLASSIFIED       CHURCH HILL     A ROAD       COGGESHALL ROAD     B ROAD       CURDS ROAD     CLASS       DUCLEY ROAD     UNCLASSIFIED       DUCLEY ROAD     UNCLASSIFIED       DUCLEY ROAD     CLASS III       HALSTEAD ROAD     CLASS III       HALSTEAD ROAD     CLASS III       HALSTEAD ROAD     CLASS III       HALSTEAD ROAD     A ROAD       HILLE BUNNES     UNCLASSIFIED       HOLDEN WAY     PRIVATE STREET       NOKENS ROAD     UNCLASSIFIED       LOWEFIELDS     UNCLASSIFIED       NONKS ROAD     UNCLASSIFIED       N      | BOURNE BROOK VIEW | PRIVATE ROAD   |
| CHURCH HILLA ROADCOGGESHALL ROADB ROADCURDS ROADCLASS IIIDURLS ROADUNCLASS IFEDDURLY ROADUNCLASS IFEDFOUNDRY LANECLASS IIIHASTEAD ROADA ROADHAYTHOUSE ROADCLASS IIIHICH STREETA ROADHICH STREETA ROADHUNT ROADUNCLASS IFEDHONDEN VANEPRIVATE STREETHOMERIELD WAYPRIVATE STREETHOMERIELD SUNCLASSIFIEDLOWEFIELDSUNCLASSIFIEDLOWEFIELDSPRIVATE STREETMORKS ROADUNCLASSIFIEDMONKS ROADPRIVATE STREETMONKS ROADPRIVATE STREETMONKS ROADPRIVATE STREETMONKS ROADUNCLASSIFIEDNONANZCURT WAYUNCLASSIFIEDMONKS ROADUNCLASSIFIEDNONANCOURTPRIVATE STREETMONKS ROADUNCLASSIFIEDNONANCOURTPRIVATE STREETPRIVATE STREET <td>BURNTHOUSE ROAD</td> <td>UNCLASSIFIED</td>  | BURNTHOUSE ROAD   | UNCLASSIFIED   |
| COGGESHALL ROADB ROADCURDS ROADCLASS IIIDE VERE ROADUNCLASSIFIEDDULLEY ROADCURCIASSIFIEDFOUNDRY LANECLASS IIIHALSTEAD ROADA ROADHALSTEAD ROADCLASS IIIHALSTEAD ROADCLASS IIIHALSTEAD ROADCLASS IIIHILLE BUNNESUNCLASSIFIEDHOLDEN WAYPRIVATE ROADHULE DUNYPRIVATE ROADHULE DUNYPRIVATE ROADHULT ROADUNCLASSIFIEDLOWEFIELDSUNCLASSIFIEDLOWEFIELDSUNCLASSIFIEDLOWEFIELDSUNCLASSIFIEDLOWEFIELDSUNCLASSIFIEDLOWEFIELDSUNCLASSIFIEDLOWEFIELDSUNCLASSIFIEDLOWEFIELDSUNCLASSIFIEDLOWEFIELDSUNCLASSIFIEDLOWEFIELDSUNCLASSIFIEDLOWEFIELDSUNCLASSIFIEDMORLEY ROADUNCLASSIFIEDMORLEY ROADUNCLASSIFIEDMORLEY ROADUNCLASSIFIEDMORLEY ROADUNCLASSIFIEDMORLEY ROADUNCLASSIFIEDNONAR GOADUNCLASSIFIEDNONAR GOADUNCLASSIFIEDNONAR COURTPRIVATE ROADNONARCOURT WAYUNCLASSIFIEDNONARCOURT WAYUNCLASSIFIEDNONARCOURT WAYUNCLASSIFIEDNONARCOURT WAYUNCLASSIFIEDNONARCOURT WAYUNCLASSIFIEDNONARCOURT WAYUNCLASSIFIEDNONARCOURT WAYUNCLASSIFIEDNONARCOURT WAYUNCLASSIFIEDNONARCOURT WAYUNCLASSIFIED </td <td>BURROWS ROAD</td> <td>UNCLASSIFIED</td>  | BURROWS ROAD      | UNCLASSIFIED   |
| CURDS ROADCLASS IIIDE VERR ROADUNCLASSIFIEDDUDLEY ROADUNCLASSIFIEDDUDLEY ROADCLASS IIIFALSTEAD ROADA ROADHALSTEAD ROADA ROADHALSTEAD ROADA ROADHALSTEAD ROADA ROADHILLE BUNNIESUNCLASSIFIEDHOLDEN WAYPRIVATE STREETHOMEFIELD WAYPRIVATE STREETHOMEFIELD WAYUNCLASSIFIEDJOSSELIN CLOSEUNCLASSIFIEDJOSSELIN CLOSEUNCLASSIFIEDJOWEFIELDSUNCLASSIFIEDLOWEFIELDSPRIVATE ROADLOWEFIELDSUNCLASSIFIEDLOWEFIELDSPRIVATE ROADLOWEFIELDSUNCLASSIFIEDNASSINGHAM DRIVEUNCLASSIFIEDNONKS ROADUNCLASSIFIEDNONKS ROADUNCLASSIFIEDNONKNS ROADUNCLASSIFIEDNONKNS ROADUNCLASSIFIEDNONKNS ROADUNCLASSIFIEDNONKNS ROADUNCLASSIFIEDNONNCNUT WAYUNCLASSIFIEDNONNCNUT WAYUNCLASSIFIEDPRIVATE ROADUNCLASSIFIEDNONNCNUT WAYUNCLASSIFIEDNONNCNUT WAYUNCLASSIFIED <t< td=""><td>CHURCH HILL</td><td>A ROAD</td></t<>  | CHURCH HILL       | A ROAD         |
| De VerRe RoADUNCLASSIFIEDDUDLEY ROADUNCLASSIFIEDFOUNDRY LANECLASSFOUNDRY LANECLASS IIIHALSTEAD ROADA ROADHALYHOUSE ROADCLASS IIIHIGH STREETA ROADHILLIE BUNNIESUNCLASSIFIEDHOLDEN WAYPRIVATE STREETHOMEFIELD WAYPRIVATE STREETHOMEFIELD WAYPRIVATE ROADUNCLASSIFIEDUNCLASSIFIEDJOSSELIN CLOSEUNCLASSIFIEDLOWEFIELDSUNCLASSIFIEDLOWEFIELDSUNCLASSIFIEDLOWEFIELDSUNCLASSIFIEDLOWEFIELDSUNCLASSIFIEDLOWEFIELDSUNCLASSIFIEDMONKS ROADUNCLASSIFIEDMONKS ROADUNCLASSIFIEDNONKS ROADUNCLASSIFIEDNONKANCOURT WAYUNCLASSIFIEDNONKANCOURT WAYUNCLASSIFIEDPARK LANEUNCLASSIFIEDNONKANCOURT WAYUNCLASSIFIEDPARK LANEUNCLASSIFIEDPARK LANEUNCLASSIFIEDPARK LANEUNCLASSIFIEDPARK LANEUNCLASSIFIEDPARK LANEUNCLASSIFIEDR   | COGGESHALL ROAD   | B ROAD         |
| DUDLEY ROADUNCLASSIFIEDFOUNDRY LANECLASS IIIHALSTEAD ROADA ROADHALSTEAD ROADCLASS IIIHALSTEAD ROADCLASS IIIHIGH STREETA ROADHILLIE BUNNIESUNCLASSIFIEDHOLDEN WAYPRIVATE STREETHOMEFIELD WAYPRIVATE STREETHUNT ROADUNCLASSIFIEDLOWEFIELD WAYPRIVATE ROADHUNT ROADUNCLASSIFIEDLOWEFIELDSUNCLASSIFIEDLOWEFIELDSUNCLASSIFIEDLOWEFIELDSUNCLASSIFIEDLOWEFIELDSPRIVATE STREETMORKS ROADUNCLASSIFIEDMONKS ROADUNCLASSIFIEDMONKS ROADUNCLASSIFIEDMONKS ROADUNCLASSIFIEDMONKS ROADUNCLASSIFIEDMORLEYS ROADUNCLASSIFIEDNONKS ROADUNCLASSIFIEDNONANCOURT WAYUNCLASSIFIEDNONANCOURT WAYUNCLASSIFIED <t< td=""><td>CURDS ROAD</td><td>CLASS III</td></t<>   | CURDS ROAD        | CLASS III      |
| FOUNDRY LANECLASS IIIHALSTEAD ROADA ROADHALYHOUSE ROADCLASS IIIIIGH STREETA ROADHILLE BUNNESUNCLASSIFIEDHOUDEN WAYPRIVATE STREETHOMERIELD WAYPRIVATE STREETHOMERIELD WAYPRIVATE STREETJOSSELIN CLOSEUNCLASSIFIEDJOSSELIN CLOSEUNCLASSIFIEDLOWERFIELDSUNCLASSIFIEDLOWERFIELDSPRIVATE ROADLOWERFIELDSPRIVATE ROADLOWER ROADUNCLASSIFIEDNORKS ROADUNCLASSIFIEDMONKS ROADUNCLASSIFIEDMONKS ROADUNCLASSIFIEDMONKS ROADUNCLASSIFIEDNONKS ROADUNCLASSIFIEDMONKS ROADUNCLASSIFIEDMONKS ROADUNCLASSIFIEDMONKS ROADUNCLASSIFIEDMONKS ROADUNCLASSIFIEDNONKS ROADUNCLASSIFIEDPRIVATE ROADUNCLASSIFIEDPRIVATE ROADUNCLASSIFIEDPRIVATE ROADUNCLASSIFIEDPRIVATE ROADUNCLASSIFIEDPRIVATE ROADUNCLASSIFIEDPRIVATE ROADUNCLASSIFIEDPRIVATE ROADUNCLASSIFIEDPRIVATE ROADUNCLASSIFIED<  | DE VERE ROAD      | UNCLASSIFIED   |
| HALSTEAD ROADA ROADHAYHOUSE ROADCLASS IIIHIGH STREETA ROADHILLE BUNNIESUNCLASSIFIEDHOLDEN WAYPRIVATE STREETHOMEFIELD WAYPRIVATE ROADHUNT ROADUNCLASSIFIEDJOSSELIN CLOSEUNCLASSIFIEDLOWEFIELDSUNCLASSIFIEDLOWEFIELDSUNCLASSIFIEDLOWEFIELDSUNCLASSIFIEDLOWEFIELDSUNCLASSIFIEDLOWEFIELDSUNCLASSIFIEDLOWEFIELDSUNCLASSIFIEDLOWEFIELDSUNCLASSIFIEDLOWEFIELDSUNCLASSIFIEDNONKS ROADUNCLASSIFIEDMONKS ROADUNCLASSIFIEDNONKS ROADUNCLASSIFIEDNONKS ROADUNCLASSIFIEDNONKS ROADUNCLASSIFIEDNONKS ROADUNCLASSIFIEDNONKNS ROADUNCLASSIFIEDNONKNS ROADUNCLASSIFIEDNONKNS ROADUNCLASSIFIEDNONANCOURT WAYUNCLASSIFIEDNONANCOURT WAYUNCLASSIFIEDNONANCOURT WAYUNCLASSIFIEDPARK LANEUNCLASSIFIEDPARK LANEUNCLASSIFIEDPARK LANEUNCLASSIFIEDPARK LANEUNCLASSIFIEDRUBEN WALKUNCLASSIFIEDRUBEN WALKUNCLASSIFIEDPARVATE ROADUNCLASSIFIEDPARVATE ROADUNCLASSIFIEDPARVATE ROADUNCLASSIFIEDPARVATE ROADUNCLASSIFIEDSWALLOW FIELDUNCLASSIFIEDTEY ROADUNCLASSIFIEDTEY ROADUNCLASSIFIED   | DUDLEY ROAD       | UNCLASSIFIED   |
| HAYHOUSE ROADCLASS IIIHIGH STREETA ROADHILLIE BUNNESUNCLASSIFIEDHOLDEN WAYPRIVATE STREETHOMEFIELD WAYPRIVATE STREETHOMEFIELD WAYOUNCLASSIFIEDHUNT ROADUNCLASSIFIEDJOSSELIN CLOSEUNCLASSIFIEDLOWEFIELDSUNCLASSIFIEDLOWEFIELDSUNCLASSIFIEDLOWEFIELDSUNCLASSIFIEDNASSINGHAM DRIVEUNCLASSIFIEDMONKS ROADUNCLASSIFIEDMONKS ROADUNCLASSIFIEDNONKS ROADUNCLASSIFIEDNONKS ROADUNCLASSIFIEDNONKS ROADUNCLASSIFIEDNONKS ROADUNCLASSIFIEDNONKS ROADUNCLASSIFIEDNONKS ROADUNCLASSIFIEDNONKS ROADUNCLASSIFIEDNONKS ROADUNCLASSIFIEDNONKS ROADUNCLASSIFIEDNONANCOURT WAYUNCLASSIFIEDNONANCOURT WAYUNCLASSIFIEDPRIVATE ROADUNCLASSIFIEDPRIVATE ROADUNCLASSIFIEDPRIVATE ROADUNCLASSIFIEDPRIVATE ROADUNCLASSIFIEDPRIVATE ROADUNCLASSIFIEDPRIVATE ROADUNCLASSIFIEDSHUT LANEPRIVATE ROADSHUT LANEUNCLASSIFIEDSWALLOW FIELDUNCLASSIFIEDTHE CASTINGSUNCLASSIFIEDTHE CASTINGSUNCLASSIFIEDTHE CASTINGSUNCLASSIFIEDTHE CASTINGSUNCLASSIFIEDTHE CASTINGSUNCLASSIFIEDTHE CASTINGSUNCLASSIFIEDTHE CASTINGS <t< td=""><td>FOUNDRY LANE</td><td>CLASS III</td></t<>  | FOUNDRY LANE      | CLASS III      |
| HIGH STREETA ROADHILLIE BUINNIESUNCLASSIFIEDHOLDEN WAYPRIVATE STREETHOMEFIELD WAYPRIVATE ROADHUNT ROADUNCLASSIFIEDJOSSELIN CLOSEUNCLASSIFIEDJOSSELIN CLOSEUNCLASSIFIEDLOWEFIELDSPRIVATE ROADLOWEFIELDSPRIVATE ROADLOWEFIELDSUNCLASSIFIEDLOWER ROADUNCLASSIFIEDMORKS ROADUNCLASSIFIEDMORLEYS ROADUNCLASSIFIEDNORLEYS ROADUNCLASSIFIEDNORLEYS ROADUNCLASSIFIEDNORLEYS ROADUNCLASSIFIEDNORLEYS ROADUNCLASSIFIEDNORLEYS ROADUNCLASSIFIEDNORLEYS ROADUNCLASSIFIEDNORLEYS ROADUNCLASSIFIEDNONANCOURT WAYUNCLASSIFIEDNORANCOURT WAYUNCLASSIFIEDNORANCOURT WAYUNCLASSIFIEDNORANCOURT WAYUNCLASSIFIEDPARK LANEUNCLASSIFIEDPARK LANEUNCLASSIFIEDPRIVATE ROADUNCLASSIFIEDPARK LANEUNCLASSIFIEDPRIVATE ROADUNCLASSIFIEDPRIVATE ROADUNCLASSIFIEDPARUATEPRIVATE ROADQUEEN'S ROADUNCLASSIFIEDPRIVATE ROADUNCLASSIFIEDPARK LANEUNCLASSIFIEDPRIVATE ROADUNCLASSIFIEDPRIVATE ROADUNCLASSIFIEDPRIVATE ROADUNCLASSIFIEDSTATION ROADCLASS IIISWALLOW FIELDUNCLASSIFIEDTEY ROAD CLOSEUNCLASSIFIEDTHE CASTING  | HALSTEAD ROAD     | A ROAD         |
| ILLIE BUINRESUNCLASSIFIEDHOLDEN WAYPRIVATE STREETHOMERIELD WAYPRIVATE STREETHOMERIELD WAYPRIVATE STREETJOSSELIN CLOSEUNCLASSIFIEDJOSSELIN CLOSEUNCLASSIFIEDLOWERIELDSUNCLASSIFIEDLOWERIELDSUNCLASSIFIEDLOWERIELDSUNCLASSIFIEDLOWERIELDSUNCLASSIFIEDLOWER HOLT STREETA ROADMONKS ROADUNCLASSIFIEDMONKS ROADUNCLASSIFIEDMONKS ROADUNCLASSIFIEDMONKS ROADUNCLASSIFIEDMONKS ROADUNCLASSIFIEDMORLEYS ROADUNCLASSIFIEDNORACOURT WAYUNCLASSIFIEDNORACOURT WAYUNCLASSIFIEDPARK LANEUNCLASSIFIEDPARK LANEUNCLASSIFIEDPARK LANEUNCLASSIFIEDPARK LANEUNCLASSIFIEDPRIVATE ROADUNCLASSIFIEDPARK LANEUNCLASSIFIEDPARK LANEUNCLASSIFIEDPARK LANEUNCLASSIFIEDPARK LANEUNCLASSIFIEDPARK LANEUNCLASSIFIEDPARK LANEUNCLASSIFIEDPARK LANEUNCLASSIFIEDPARK LANEUNCLASSIFIEDPARK LANEUNCLASSIFIEDPRIVATE ROADPRIVATE ROADSUMJUCASUNCLASSIFIEDPRIVATE ROADUNCLASSIFIEDPRIVATE ROADUNCLASSIFIEDSUMJUK FIELDUNCLASSIFIEDTHE CASTINGSUNCLASSIFIEDTHE CASTINGSUNCLASSIFIEDTHE CASTINGSUNCLASSIFIED<  | HAYHOUSE ROAD     | CLASS III      |
| HOLDEN WAYPRIVATE STREETHOMEFIELD WAYPRIVATE GADHUNT ROADUNCLASSIFIEDJOSSELIN CLOSEUNCLASSIFIEDJOSSELIN CLOSEUNCLASSIFIEDLOWEFIELDSUNCLASSIFIEDLOWEFIELDSUNCLASSIFIEDLOWER HOLT STREETA ROADMONKS ROADUNCLASSIFIEDMONKS ROADUNCLASSIFIEDMONKS ROADUNCLASSIFIEDNONKS ROADUNCLASSIFIEDPARK LANEUNCLASSIFIEDPARK LANEUNCLASSIFIEDPRIVATE ROADUNCLASSIFIEDRUBEN WALKUNCLASSIFIEDRUBEN WALKUNCLASSIFIEDSUUT LANEPRIVATE ROADSIMS CLOSEUNCLASSIFIEDSTATION ROADCLASSI IIISWALLOW FIELDUNCLASSIFIEDTHE Y ROAD CLOSEUNCLASSIFIEDTHE CASTINGSUNCLASSIFIEDTHE CASTINGSUNCLASSIFIEDTHE CASTINGSUNCLASSIFIED <tr< td=""><td>HIGH STREET</td><td>A ROAD</td></tr<>   | HIGH STREET       | A ROAD         |
| HOMEFIELD WAYPRIVATE ROADHUNT ROADUNCLASSIFIEDJOSSELIN CLOSEUNCLASSIFIEDKEMSLEY ROADUNCLASSIFIEDLOWEFIELDSUNCLASSIFIEDLOWEFIELDSPRIVATE ROADLOWER HELDSUNCLASSIFIEDLOWER ROADUNCLASSIFIEDMASSINGHAM DRIVEUNCLASSIFIEDMONKS ROADUNCLASSIFIEDMONKS ROADUNCLASSIFIEDMONKS ROADUNCLASSIFIEDMONKS ROADUNCLASSIFIEDMONKS ROADUNCLASSIFIEDMONKS ROADUNCLASSIFIEDMONKS ROADUNCLASSIFIEDMORLEYS ROADUNCLASSIFIEDNONANCOURT WAYUNCLASSIFIEDOXFORD COURTPRIVATE ROADPARK LANEUNCLASSIFIEDPARK LANEUNCLASSIFIEDPRIVATE ROADUNCLASSIFIEDPARK LANEUNCLASSIFIEDPRIVATE ROADUNCLASSIFIEDPRIVATE ROADUNCLASSIFIEDPRIVATE ROADUNCLASSIFIEDPRIVATE ROADUNCLASSIFIEDPRIVATE ROADUNCLASSIFIEDRUBEN WALKUNCLASSIFIEDRUBEN WALKUNCLASSIFIEDRUBEN WALKUNCLASSIFIEDSIMS CLOSEUNCLASSIFIEDSTATION ROADCLASSI IIISWALLOW FIELDUNCLASSIFIEDTEY ROADUNCLASSIFIEDTEY ROAD CLOSEUNCLASSIFIEDTEY ROAD CLOSEUNCLASSIFIEDTHE CASTINGSUNCLASSIFIEDTHE CASTINGSUNCLASSIFIEDTHE CASTINGSUNCLASSIFIEDTHE CASTINGSUN   | HILLIE BUNNIES    | UNCLASSIFIED   |
| HUNT ROADUNCLASSIFIEDJOSSELIN CLOSEUNCLASSIFIEDKEMSLEY ROADUNCLASSIFIEDLOWEFIELDSUNCLASSIFIEDLOWEFIELDSPRIVATE ROADLOWER HOLT STREETA ROADMASSINGHAM DRIVEUNCLASSIFIEDMONKS ROADUNCLASSIFIEDMONKS ROADPRIVATE STREETMONKS ROADUNCLASSIFIEDNONKS ROADUNCLASSIFIEDNONKS ROADUNCLASSIFIEDNONKO COURTUNCLASSIFIEDPARK LANEUNCLASSIFIEDPARK LANEUNCLASSIFIEDPRIVATE STREETPRIVATE ROADUNCLASSIFIEDUNCLASSIFIEDPARK LANEUNCLASSIFIEDPARK LANEUNCLASSIFIEDPRIVATE ROADUNCLASSIFIEDPARK LANEUNCLASSIFIEDPRIVATE ROADUNCLASSIFIEDPARK LANEUNCLASSIFIEDPRIVATE ROADUNCLASSIFIEDPRIVATE ROADUNCLASSIFIEDPRIVATE ROADUNCLASSIFIEDPRIVATE ROADUNCLASSIFIEDSHUT LANEPRIVATE ROADSIMS CLOSEUNCLASSIFIEDSTATION ROADCLASSIFIEDSTATION ROADUNCLASSIFIEDTEY ROAD CLOSEUNCLASSIFIEDTEY ROAD CLOSEUNCLASSIFIEDTHE CASTINGSUNCLASSIFIEDTHE CASTINGSUNCLASSIFIEDTHE CASTINGSUNCLASSIFIEDTHE CASTINGSPRIVATE ROAD  | HOLDEN WAY        | PRIVATE STREET |
| JOSSELIN CLOSE UNCLASSIFIED<br>KEMSLEY ROAD UNCLASSIFIED<br>LOWEFIELDS UNCLASSIFIED<br>LOWEFIELDS PRIVATE ROAD<br>LOWER HOLT STREET A ROAD<br>MASSINGHAM DRIVE UNCLASSIFIED<br>MONKS ROAD UNCLASSIFIED<br>MONKS ROAD PRIVATE STREET<br>MORLEYS ROAD UNCLASSIFIED<br>NONLOSE PRIVATE ROAD<br>PARK LANE UNCLASSIFIED<br>PARK LANE UNCLASSIFIED<br>PARK LANE UNCLASSIFIED<br>SATON OLD UNCLASSIFIED<br>SATON OLD UNCLASSIFIED<br>SATON OLD UNCLASSIFIED<br>SATON OLD UNCLASSIFIED<br>SATON OLD UNCLASSIFIED<br>SATON OLD UNCLASSIFIED<br>STATION ROAD UNCLASSIFIED<br>STATION ROAD UNCLASSIFIED<br>TEY ROAD UNCLASSIFIED<br>TEY ROAD UNCLASSIFIED<br>TEY ROAD UNCLASSIFIED<br>TEY ROAD LOSE<br>TEY ROAD UNCLASSIFIED<br>THE CASTINGS<br>THE CASTINGS<br>TUNCLASSIFIED<br>THE CASTINGS | HOMEFIELD WAY     | PRIVATE ROAD   |
| KEMSLEY ROADUNCLASSIFIEDLOWEFIELDSUNCLASSIFIEDLOWEFIELDSPRIVATE ROADLOWER HOLT STREETA ROADMASSINGHAM DRIVEUNCLASSIFIEDMONKS ROADUNCLASSIFIEDMONKS ROADPRIVATE STREETMORLEYS ROADUNCLASSIFIEDNONKS ROADUNCLASSIFIEDNONKS ROADUNCLASSIFIEDNONKS ROADUNCLASSIFIEDNONKS ROADUNCLASSIFIEDNONLEYS ROADUNCLASSIFIEDNONANCOURT WAYUNCLASSIFIEDNOARCOURTPRIVATE ROADPARK LANEUNCLASSIFIEDPARK LANEUNCLASSIFIEDPARK LANEUNCLASSIFIEDPARK LANEUNCLASSIFIEDRUBEN WALKUNCLASSIFIEDRUBEN WALKUNCLASSIFIEDRUBEN WALKUNCLASSIFIEDRUBEN WALKUNCLASSIFIEDRUBEN WALKUNCLASSIFIEDRUBEN WALKUNCLASSIFIEDRUBEN WALKUNCLASSIFIEDRUBEN WALKUNCLASSIFIEDSHUT LANEPRIVATE ROADSIMS CLOSEUNCLASSIFIEDSTATION ROADCLASSI IIISWALLOW FIELDUNCLASSIFIEDTEY ROAD CLOSEUNCLASSIFIEDTEY ROAD CLOSEUNCLASSIFIEDTHE CASTINGSUNCLASSIFIEDTHE CASTINGSUNCLASSIFIEDTHE CASTINGSUNCLASSIFIEDTHE CASTINGSUNCLASSIFIEDTHE CASTINGSUNCLASSIFIEDTHE CASTINGSUNCLASSIFIEDTHE CASTINGSUNCLASSIFIEDTHE CASTINGSUNCLASSIFIE   | HUNT ROAD         | UNCLASSIFIED   |
| LOWEFIELDSUNCLASSIFIEDLOWEFIELDSPRIVATE ROADLOWER HOLT STREETA ROADMASSINGHAM DRIVEUNCLASSIFIEDMONKS ROADUNCLASSIFIEDMONKS ROADUNCLASSIFIEDMONKS ROADUNCLASSIFIEDMONKS ROADUNCLASSIFIEDMONKS ROADUNCLASSIFIEDMONKS ROADUNCLASSIFIEDNONANCOURT WAYUNCLASSIFIEDNONANCOURT WAYUNCLASSIFIEDPARK LANEUNCLASSIFIEDPARK LANEUNCLASSIFIEDPARK LANEUNCLASSIFIEDPARK LANEUNCLASSIFIEDPRIVATE ROADUNCLASSIFIEDPARK LANEUNCLASSIFIEDPARK LANEUNCLASSIFIEDPRIVATE ROADUNCLASSIFIEDREUBEN WALKUNCLASSIFIEDREUBEN WALKUNCLASSIFIEDROGERS AVENUEPRIVATE ROADSHUT LANEPRIVATE ROADSIMS CLOSEUNCLASSIFIEDTATION ROADCLASSIFIEDTATION ROADUNCLASSIFIEDTEY ROADUNCLASSIFIEDTEY ROADUNCLASSIFIEDTEY ROAD CLOSEUNCLASSIFIEDTHE CASTINGSUNCLASSIFIEDTHE CASTINGSUNCLASSIFIEDTHE CASTINGSUNCLASSIFIEDTHE CASTINGSPRIVATE ROADTHE CASTINGSUNCLASSIFIEDTHE CASTINGSUNCLASSIFIEDTHE CASTINGSUNCLASSIFIEDTHE CASTINGSUNCLASSIFIEDTHE CASTINGSUNCLASSIFIEDTHE CASTINGSUNCLASSIFIEDTHE CASTINGSUNCLASSIFIED   | JOSSELIN CLOSE    | UNCLASSIFIED   |
| LOWEFIELDSPRIVATE ROADLOWER HOLT STREETA ROADMASSINGHAM DRIVEUNCLASSIFIEDMONKS ROADUNCLASSIFIEDMONKS ROADPRIVATE STREETMORLEYS ROADUNCLASSIFIEDNONANCOURT WAYUNCLASSIFIEDNONANCOURT WAYUNCLASSIFIEDOXFORD COURTPRIVATE ROADPARK LANEUNCLASSIFIEDPARK LANEUNCLASSIFIEDPARK LANEUNCLASSIFIEDPRIVATE ROADUNCLASSIFIEDPARK LANEUNCLASSIFIEDPARK LANEUNCLASSIFIEDPARK LANEUNCLASSIFIEDPARK LANEUNCLASSIFIEDPARK LANEUNCLASSIFIEDPRIVATE ROADUNCLASSIFIEDPRIVATE ROADUNCLASSIFIEDPRIVATE ROADUNCLASSIFIEDSIMS CLOSEUNCLASSIFIEDSIMS CLOSEUNCLASSIFIEDSTATION ROADCLASSI IIISWALLOW FIELDUNCLASSIFIEDTEY ROADUNCLASSIFIEDTEY ROADUNCLASSIFIEDTHE CASTINGSUNCLASSIFIEDTHE CASTINGSUNCLASSIFIEDTHE CROFTPRIVATE ROAD   | KEMSLEY ROAD      | UNCLASSIFIED   |
| LOWER HOLT STREETA ROADMASSINGHAM DRIVEUNCLASSIFIEDMONKS ROADUNCLASSIFIEDMONKS ROADPRIVATE STREETMORLEYS ROADUNCLASSIFIEDNEWHOUSE ROADUNCLASSIFIEDNONANCOURT WAYUNCLASSIFIEDOXFORD COURTPRIVATE ROADPARK LANEUNCLASSIFIEDPARK LANEUNCLASSIFIEDPARK LANEUNCLASSIFIEDPRIVATE ROADUNCLASSIFIEDPRIVATE ROADUNCLASSIFIEDPRIVATE ROADUNCLASSIFIEDPRIVATE ROADUNCLASSIFIEDPRIVATE ROADUNCLASSIFIEDPRIVATE ROADUNCLASSIFIEDREUBEN WALKUNCLASSIFIEDROGERS AVENUEPRIVATE ROADSIMS CLOSEUNCLASSIFIEDSTATION ROADCLASSI IIISWALLOW FIELDUNCLASSIFIEDTEY ROADUNCLASSIFIEDTEY ROADUNCLASSIFIEDTEY ROADUNCLASSIFIEDTEY ROADUNCLASSIFIEDTEY ROADUNCLASSIFIEDTEY ROADUNCLASSIFIEDTEY ROADUNCLASSIFIEDTHE CASTINGSUNCLASSIFIEDTHE CROFTPRIVATE ROADTHE CROFTPRIVATE ROAD  | LOWEFIELDS        | UNCLASSIFIED   |
| MASSINGHAM DRIVEUNCLASSIFIEDMONKS ROADUNCLASSIFIEDMONKS ROADPRIVATE STREETMORLEYS ROADUNCLASSIFIEDNEWHOUSE ROADUNCLASSIFIEDNONANCOURT WAYUNCLASSIFIEDOXFORD COURTPRIVATE ROADPARK LANEUNCLASSIFIEDPARK LANEUNCLASSIFIEDPRIORY STREETPRIVATE ROADQUEEN'S ROADUNCLASSIFIEDREUBEN WALKUNCLASSIFIEDREUBEN WALKUNCLASSIFIEDSHUT LANEPRIVATE ROADSIMS CLOSEUNCLASSIFIEDSTATION ROADCLASSIFIEDTEY ROADUNCLASSIFIEDTEY ROADUNCLASSIFIEDTEY ROADUNCLASSIFIEDTEY ROADUNCLASSIFIEDTEY ROADUNCLASSIFIEDTEY ROADUNCLASSIFIEDTEY ROADUNCLASSIFIEDTEY ROADUNCLASSIFIEDTEY ROADUNCLASSIFIEDTEY ROADUNCLASSIFIEDTHE CASTINGSUNCLASSIFIEDTHE CROFTPRIVATE ROAD  | LOWEFIELDS        | PRIVATE ROAD   |
| MONKS ROADUNCLASSIFIEDMONKS ROADPRIVATE STREETMORLEYS ROADUNCLASSIFIEDNEWHOUSE ROADUNCLASSIFIEDNONANCOURT WAYUNCLASSIFIEDOXFORD COURTPRIVATE ROADPARK LANEUNCLASSIFIEDPARK LANEUNCLASSIFIEDPARK LANEUNCLASSIFIEDPRIORY STREETPRIVATE ROADQUEEN'S ROADUNCLASSIFIEDREUBEN WALKUNCLASSIFIEDREUBEN WALKUNCLASSIFIEDROGERS AVENUEPRIVATE ROADSHUT LANEPRIVATE ROADSINS CLOSEUNCLASSIFIEDTATION ROADCLASS IIISWALLOW FIELDUNCLASSIFIEDTEY ROAD CLOSEUNCLASSIFIEDTEY ROAD CLOSEUNCLASSIFIEDTEY ROAD CLOSEUNCLASSIFIEDTEY ROAD CLOSEUNCLASSIFIEDTHE CASTINGSUNCLASSIFIEDTHE CROFTPRIVATE ROAD   | LOWER HOLT STREET | A ROAD         |
| MONKS ROADPRIVATE STREETMORLEYS ROADUNCLASSIFIEDNEWHOUSE ROADUNCLASSIFIEDNONANCOURT WAYUNCLASSIFIEDOXFORD COURTPRIVATE ROADPARK LANEUNCLASSIFIEDPARK LANEUNCLASSIFIEDPARK LANEUNCLASSIFIEDPRIVATE ROADUNCLASSIFIEDPRIVATE ROADUNCLASSIFIEDPRIVATE ROADUNCLASSIFIEDREUBEN WALKUNCLASSIFIEDREUBEN WALKUNCLASSIFIEDROGERS AVENUEPRIVATE ROADSIMS CLOSEUNCLASSIFIEDSTATION ROADCLASSI IIISWALLOW FIELDUNCLASSIFIEDTEY ROADUNCLASSIFIEDTEY ROADUNCLASSIFIEDTEY ROADUNCLASSIFIEDTEY ROADUNCLASSIFIEDTEY ROADUNCLASSIFIEDTEY ROADUNCLASSIFIEDTEY ROADUNCLASSIFIEDTEY ROADUNCLASSIFIEDTHE CASTINGSUNCLASSIFIEDTHE CROFTPRIVATE ROAD   | MASSINGHAM DRIVE  | UNCLASSIFIED   |
| MORLEYS ROADUNCLASSIFIEDNEWHOUSE ROADUNCLASSIFIEDNONANCOURT WAYUNCLASSIFIEDOXFORD COURTPRIVATE ROADPARK LANEUNCLASSIFIEDPARK LANEUNCLASSIFIEDPARK LANE CLOSEUNCLASSIFIEDPRIVATE ROADUNCLASSIFIEDPRIVATE ROADUNCLASSIFIEDREUBEN WALKUNCLASSIFIEDROGERS AVENUEPRIVATE ROADSHUT LANEPRIVATE ROADSIMS CLOSEUNCLASSIFIEDSTATION ROADCLASSIFIEDTEY ROADUNCLASSIFIEDTEY ROADUNCLASSIFIEDTEY ROADUNCLASSIFIEDTEY ROAD CLOSEUNCLASSIFIEDTHE CASTINGSUNCLASSIFIEDTHE CROFTPRIVATE ROAD  | MONKS ROAD        | UNCLASSIFIED   |
| NEWHOUSE ROADUNCLASSIFIEDNONANCOURT WAYUNCLASSIFIEDOXFORD COURTPRIVATE ROADPARK LANEUNCLASSIFIEDPARK LANEUNCLASSIFIEDPARK LANE CLOSEUNCLASSIFIEDPRIORY STREETPRIVATE ROADQUEEN'S ROADUNCLASSIFIEDREUBEN WALKUNCLASSIFIEDROGERS AVENUEPRIVATE ROADSIMS CLOSEUNCLASSIFIEDSTATION ROADCLASS IIISWALLOW FIELDUNCLASSIFIEDTEY ROADUNCLASSIFIEDTEY ROAD CLOSEUNCLASSIFIEDTHE CASTINGSUNCLASSIFIEDTHE CROFTPRIVATE ROAD  | MONKS ROAD        | PRIVATE STREET |
| NONANCOURT WAYUNCLASSIFIEDOXFORD COURTPRIVATE ROADPARK LANEUNCLASSIFIEDPARK LANEUNCLASSIFIEDPARK LANE CLOSEUNCLASSIFIEDPRIORY STREETPRIVATE ROADQUEEN'S ROADUNCLASSIFIEDREUBEN WALKUNCLASSIFIEDROGERS AVENUEPRIVATE ROADSHUT LANEPRIVATE ROADSIMS CLOSEUNCLASSIFIEDSTATION ROADCLASSIFIEDTEY ROADUNCLASSIFIEDTEY ROAD CLOSEUNCLASSIFIEDTHE CASTINGSUNCLASSIFIEDTHE CROFTPRIVATE ROAD  | MORLEYS ROAD      | UNCLASSIFIED   |
| OXFORD COURTPRIVATE ROADPARK LANEUNCLASSIFIEDPARK LANE CLOSEUNCLASSIFIEDPRIORY STREETPRIVATE ROADQUEEN'S ROADUNCLASSIFIEDREUBEN WALKUNCLASSIFIEDROGERS AVENUEPRIVATE ROADSHUT LANEPRIVATE ROADSIMS CLOSEUNCLASSIFIEDSTATION ROADCLASSIFIEDTEY ROADUNCLASSIFIEDTEY ROADUNCLASSIFIEDTEY ROADUNCLASSIFIEDTEY ROADUNCLASSIFIEDTHE CASTINGSUNCLASSIFIEDTHE CROFTPRIVATE ROAD   | NEWHOUSE ROAD     | UNCLASSIFIED   |
| PARK LANEUNCLASSIFIEDPARK LANE CLOSEUNCLASSIFIEDPRIORY STREETPRIVATE ROADQUEEN'S ROADUNCLASSIFIEDREUBEN WALKUNCLASSIFIEDROGERS AVENUEPRIVATE ROADSHUT LANEPRIVATE ROADSIMS CLOSEUNCLASSIFIEDSTATION ROADCLASSI IIISWALLOW FIELDUNCLASSIFIEDTEY ROADUNCLASSIFIEDTEY ROADUNCLASSIFIEDTHE CASTINGSUNCLASSIFIEDTHE CROFTPRIVATE ROAD  | NONANCOURT WAY    | UNCLASSIFIED   |
| PARK LANE CLOSEUNCLASSIFIEDPRIORY STREETPRIVATE ROADQUEEN'S ROADUNCLASSIFIEDREUBEN WALKUNCLASSIFIEDROGERS AVENUEPRIVATE ROADSHUT LANEPRIVATE ROADSIMS CLOSEUNCLASSIFIEDSTATION ROADCLASS IIISWALLOW FIELDUNCLASSIFIEDTEY ROADUNCLASSIFIEDTHE CASTINGSUNCLASSIFIEDTHE CROFTPRIVATE ROAD  | OXFORD COURT      | PRIVATE ROAD   |
| PRIORY STREETPRIVATE ROADQUEEN'S ROADUNCLASSIFIEDREUBEN WALKUNCLASSIFIEDROGERS AVENUEPRIVATE ROADSHUT LANEPRIVATE ROADSIMS CLOSEUNCLASSIFIEDSTATION ROADCLASS IIISWALLOW FIELDUNCLASSIFIEDTEY ROADUNCLASSIFIEDTHE CASTINGSUNCLASSIFIEDTHE CASTINGSUNCLASSIFIEDTHE CROFTPRIVATE ROAD   | PARK LANE         | UNCLASSIFIED   |
| QUEEN'S ROADUNCLASSIFIEDREUBEN WALKUNCLASSIFIEDROGERS AVENUEPRIVATE ROADSHUT LANEPRIVATE ROADSIMS CLOSEUNCLASSIFIEDSTATION ROADCLASS IIISWALLOW FIELDUNCLASSIFIEDTEY ROADUNCLASSIFIEDTEY ROAD CLOSEUNCLASSIFIEDTHE CASTINGSUNCLASSIFIEDTHE CROFTPRIVATE ROAD  | PARK LANE CLOSE   | UNCLASSIFIED   |
| REUBEN WALKUNCLASSIFIEDROGERS AVENUEPRIVATE ROADSHUT LANEPRIVATE ROADSIMS CLOSEUNCLASSIFIEDSTATION ROADCLASS IIISWALLOW FIELDUNCLASSIFIEDTEY ROADUNCLASSIFIEDTEY ROAD CLOSEUNCLASSIFIEDTHE CASTINGSUNCLASSIFIEDTHE CROFTPRIVATE ROAD  | PRIORY STREET     | PRIVATE ROAD   |
| ROGERS AVENUEPRIVATE ROADSHUT LANEPRIVATE ROADSIMS CLOSEUNCLASSIFIEDSTATION ROADCLASS IIISWALLOW FIELDUNCLASSIFIEDTEY ROADUNCLASSIFIEDTEY ROAD CLOSEUNCLASSIFIEDTHE CASTINGSUNCLASSIFIEDTHE CROFTPRIVATE ROAD   | QUEEN'S ROAD      | UNCLASSIFIED   |
| SHUT LANEPRIVATE ROADSIMS CLOSEUNCLASSIFIEDSTATION ROADCLASS IIISWALLOW FIELDUNCLASSIFIEDTEY ROADUNCLASSIFIEDTEY ROAD CLOSEUNCLASSIFIEDTHE CASTINGSUNCLASSIFIEDTHE CROFTPRIVATE ROAD  | REUBEN WALK       | UNCLASSIFIED   |
| SIMS CLOSEUNCLASSIFIEDSTATION ROADCLASS IIISWALLOW FIELDUNCLASSIFIEDTEY ROADUNCLASSIFIEDTEY ROAD CLOSEUNCLASSIFIEDTHE CASTINGSUNCLASSIFIEDTHE CROFTPRIVATE ROAD   | ROGERS AVENUE     | PRIVATE ROAD   |
| STATION ROADCLASS IIISWALLOW FIELDUNCLASSIFIEDTEY ROADUNCLASSIFIEDTEY ROAD CLOSEUNCLASSIFIEDTHE CASTINGSUNCLASSIFIEDTHE CROFTPRIVATE ROAD   | SHUT LANE         | PRIVATE ROAD   |
| SWALLOW FIELDUNCLASSIFIEDTEY ROADUNCLASSIFIEDTEY ROAD CLOSEUNCLASSIFIEDTHE CASTINGSUNCLASSIFIEDTHE CROFTPRIVATE ROAD  | SIMS CLOSE        | UNCLASSIFIED   |
| TEY ROADUNCLASSIFIEDTEY ROAD CLOSEUNCLASSIFIEDTHE CASTINGSUNCLASSIFIEDTHE CROFTPRIVATE ROAD   | STATION ROAD      | CLASS III      |
| TEY ROAD CLOSEUNCLASSIFIEDTHE CASTINGSUNCLASSIFIEDTHE CROFTPRIVATE ROAD   | SWALLOW FIELD     | UNCLASSIFIED   |
| THE CASTINGSUNCLASSIFIEDTHE CROFTPRIVATE ROAD   | TEY ROAD          | UNCLASSIFIED   |
| THE CROFT PRIVATE ROAD  | TEY ROAD CLOSE    | UNCLASSIFIED   |
|   | THE CASTINGS      | UNCLASSIFIED   |
| THOMAS BELL ROAD UNCLASSIFIED   | THE CROFT         | PRIVATE ROAD   |
|   | THOMAS BELL ROAD  | UNCLASSIFIED   |

| Highways and Transportation Department<br>List produced under section 36 of the Highways Act.<br>DISTRICT NAME: BRAINTREE | Essex<br>Highwa |        |              |
|---|-----------------|--------|--------------|
|   | LOCATION        | STATUS |              |
| THOMAS BELL ROAD  |                 |        | PRIVATE ROAD |
| UPPER HOLT STREET   |                 |        | A ROAD       |
| WILLOW TREE WAY   |                 |        | UNCLASSIFIED |
| YORK ROAD   |                 |        | UNCLASSIFIED |
| TOTAL   | 50              |        |              |
|   |                 |        |              |

| Highways and Transportation Department<br>List produced under section 36 of the Highways Act.<br>DISTRICT NAME: <u>BRAINTREE</u> | Essex<br>Highwa |              |
|--|-----------------|--------------|
| ROAD NAME PARISH NAME: <u>FAIRSTEAD</u>  | LOCATION        | STATUS       |
| BRAINTREE ROAD   |                 | CLASS III    |
| FAIRSTEAD HALL ROAD  |                 | UNCLASSIFIED |
| FAIRSTEAD LODGE ROAD   |                 | UNCLASSIFIED |
| FAIRSTEAD ROAD   |                 | CLASS III    |
| PEG MILLARS LANE   |                 | UNCLASSIFIED |
| RANKS GREEN ROAD   |                 | UNCLASSIFIED |
| TOTAL  | 6               |              |

| Highways and Transportation Department<br>List produced under section 36 of the Highways Act.<br>DISTRICT NAME: <u>BRAINTREE</u><br>PARISH NAME: FAULKBOURNE | <b>Essex</b><br>Highways |           |
|--|--------------------------|-----------|
|  |                          | STATUS    |
| FAULKBOURNE ROAD   |                          | CLASS III |
| TOTAL  | 1                        |           |

List produced under section 36 of the Highways Act.

DISTRICT NAME: BRAINTREE PARISH NAME: FEERING

ROAD NAME



Information Correct at : 01-APR-2025

LOCATION

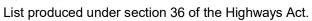
STATUS

BARNFIELD UNCLASSIFIED **BELL INN CLOSE** PRIVATE ROAD **BIRCH CLOSE** PRIVATE ROAD CEDAR WAY PRIVATE ROAD CHURCH LANE UNCLASSIFIED **CLOVER AVENUE** PRIVATE ROAD COGGESHALL ROAD CLASS III DOMSEY CHASE PRIVATE ROAD DRIFFIELD CLOSE UNCLASSIFIED EASTHORPE ROAD UNCLASSIFIED ELM LANE UNCLASSIFIED FEERING HILL **B ROAD** GLEBE GARDENS UNCLASSIFIED GREENWAYS UNCLASSIFIED HALL FARM CLOSE PRIVATE ROAD HANOVER SQUARE UNCLASSIFIED HANOVER SQUARE PRIVATE ROAD HARVEST COURT UNCLASSIFIED HILL HOUSE FARM ROAD UNCLASSIFIED HUNT CLOSE UNCLASSIFIED INWORTH ROAD **B ROAD IVY GROVE** PRIVATE ROAD JOHN RAVEN COURT PRIVATE ROAD A ROAD **KELVEDON BYPASS KELVEDON ROAD B** ROAD **KINGS GARDENS** UNCLASSIFIED LANGLEY GREEN ROAD UNCLASSIFIED LAVENDER CRESCENT PRIVATE ROAD LITTLE TEY ROAD UNCLASSIFIED LONDON ROAD **B ROAD** UNCLASSIFIED LONG ACRES MARSHALL CLOSE UNCLASSIFIED MILL LANE LANGLEY GREEN UNCLASSIFIED MILLERS MEAD UNCLASSIFIED MOORS CLOSE PRIVATE ROAD NFW LANF UNCLASSIFIED NEW LANE PRIVATE ROAD NORTHBOUND SLIP FROM FEERING TO A12 A ROAD OLD ROAD UNCLASSIFIED PACKE CLOSE UNCLASSIFIED POPPY LANE PRIVATE ROAD ROMAN ROAD A ROAD RYF MILLIANE UNCLASSIFIED SHERWOOD WAY UNCLASSIFIED SKYE GREEN ROAD UNCLASSIFIED

SOUTHBOUND SLIP TO FEERING FROM A12



A ROAD



DISTRICT NAME: BRAINTREE



Information Correct at: 01-APR-2025

LOCATION

STATUS

ROAD NAME PARISH NAME: FEERING

| SPA ROAD                | PRIVATE ROAD |
|-------------------------|--------------|
| THE STREET              | UNCLASSIFIED |
| THE SUN CUT             | UNCLASSIFIED |
| THRESHOLD BUSINESS PARK | PRIVATE ROAD |
| WATERMILL ROAD          | UNCLASSIFIED |
| WILLOW GARDENS          | PRIVATE ROAD |
| TOTAL 52                |              |

List produced under section 36 of the Highways Act.

DISTRICT NAME: BRAINTREE

PARISH NAME: <u>FINCHINGFIELD</u>

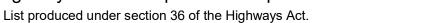


Information Correct at: 01-APR-2025

LOCATION

STATUS

| ASHWELL HALL ROAD       | UNCLASSIFIED   |
|-------------------------|----------------|
| BARDFIELD ROAD          | B ROAD         |
| BRENT HALL ROAD         | B ROAD         |
| BRIDGE STREET           | UNCLASSIFIED   |
| CHURCH HILL             | B ROAD         |
| CHURCH LANE             | UNCLASSIFIED   |
| COLEMANS FARM LANE      | UNCLASSIFIED   |
| CROSS FARM ROAD         | UNCLASSIFIED   |
| CROSS HILL              | UNCLASSIFIED   |
| DAW STREET              | UNCLASSIFIED   |
| FINCHINGFIELD ROAD      | B ROAD         |
| FINCHINGFIELD ROAD      | CLASS III      |
| FOULSLOUGH FARM ROAD    | CLASS III      |
| GAINSFORD END ROAD      | CLASS III      |
| GREAT SAMPFORD ROAD     | CLASS III      |
| GREEN ROAD              | UNCLASSIFIED   |
| HALL ROAD               | UNCLASSIFIED   |
| HEARDS LANE             | PRIVATE STREET |
| HOWE STREET             | B ROAD         |
| HOWE STREET             | CLASS III      |
| KEMPE ROAD              | PRIVATE STREET |
| LITTLE LONDON HILL      | B ROAD         |
| LOMBARD STREET          | UNCLASSIFIED   |
| MILL LANE               | UNCLASSIFIED   |
| MILL ROAD               | UNCLASSIFIED   |
| PETCHES BRIDGE          | UNCLASSIFIED   |
| PUMP LANE               | UNCLASSIFIED   |
| SCOTT AVENUE            | UNCLASSIFIED   |
| SCULPINS LANE           | UNCLASSIFIED   |
| SPAINS END ROAD         | CLASS III      |
| SPAINS HALL ROAD        | CLASS III      |
| STAMBOURNE ROAD         | CLASS III      |
| STEPHEN MARSHALL AVENUE | UNCLASSIFIED   |
| SUNNYSIDE               | UNCLASSIFIED   |
| THE CAUSEWAY            | B ROAD         |
| THE CHASE               | UNCLASSIFIED   |
| THE HOPGROUNDS          | UNCLASSIFIED   |
| THE PIGHTLE             | UNCLASSIFIED   |
| TINKERS GREEN ROAD      | CLASS III      |
| VALLEY VIEW             | PRIVATE ROAD   |
| VICARAGE ROAD           | UNCLASSIFIED   |
| WETHERSFIELD ROAD       | B ROAD         |
| WHINBUSH FARM ROAD      | UNCLASSIFIED   |
| WILLOWS ROAD            | UNCLASSIFIED   |
| TOTAL                   | 44             |



DISTRICT NAME: BRAINTREE

ROAD NAME PARISH NAME: FOXEARTH

LOCATION

| SCHOOL STREET         | CLASS III    |
|-----------------------|--------------|
| REYNARDS COURT        | PRIVATE ROAD |
| MILL ROAD             | UNCLASSIFIED |
| LOWER ROAD            | CLASS III    |
| LISTON ROAD           | UNCLASSIFIED |
| HUNTSMANS LANE        | UNCLASSIFIED |
| HUBBARDS FARM ROAD    | UNCLASSIFIED |
| HALSTEAD ROAD         | CLASS III    |
| GLEMSFORD ROAD        | UNCLASSIFIED |
| FOXEARTH ROAD         | UNCLASSIFIED |
| CLAYPITS LANE         | UNCLASSIFIED |
| BUNTINGS LANE         | UNCLASSIFIED |
| BROOK HALL LANE NORTH | UNCLASSIFIED |
| BRADFIELDS FARM LANE  | UNCLASSIFIED |

List produced under section 36 of the Highways Act.

DISTRICT NAME: BRAINTREE

ROAD NAME PARISH NAME: <u>GESTINGTHORPE</u>



Information Correct at: 01-APR-2025

LOCATION

| AUDLEY END         | CLASS       |
|--------------------|-------------|
| CHURCH STREET      | CLASS       |
| DELVYN'S LANE      | UNCLASSIFIE |
| GESTINGTHORPE ROAD | CLASS       |
| HEDINGHAM ROAD     | CLASS       |
| HILL FARM LANE     | UNCLASSIFIE |
| MOAT STREET        | CLASS       |
| NETHER HILL        | CLASS       |
| NORTH END ROAD     | CLASS       |
| ODEWELLS LANE      | UNCLASSIFIE |
| POTKILN CHASE      | UNCLASSIFIE |
| SUDBURY ROAD       | CLASS       |
| TOTAL              | 12          |

List produced under section 36 of the Highways Act.

DISTRICT NAME: BRAINTREE

ROAD NAME PARISH N

PARISH NAME: GOSFIELD



Information Correct at: 01-APR-2025

LOCATION

| BRAINTREE ROAD        | A ROAD         |
|-----------------------|----------------|
| CHESTNUT AVENUE       | UNCLASSIFIED   |
| CHURCH ROAD           | CLASS III      |
| EDMUND GREEN          | UNCLASSIFIED   |
| GOSFIELD ROAD         | A ROAD         |
| GREENFIELDS           | UNCLASSIFIED   |
| GREENWAYS             | UNCLASSIFIED   |
| HALL DRIVE            | PRIVATE ROAD   |
| HALL DRIVE            | UNCLASSIFIED   |
| HALSTEAD ROAD         | CLASS III      |
| HALSTEAD ROAD         | A ROAD         |
| HAWKWOODS ROAD        | UNCLASSIFIED   |
| HEDINGHAM ROAD        | A ROAD         |
| HIGHLANDS             | UNCLASSIFIED   |
| MEADWAY               | PRIVATE ROAD   |
| MEADWAY               | PRIVATE STREET |
| MEADWAY               | UNCLASSIFIED   |
| NEW ROAD              | UNCLASSIFIED   |
| NUNS MEADOW           | UNCLASSIFIED   |
| PARKHALL ROAD         | CLASS III      |
| PETERSFIELD LANE      | UNCLASSIFIED   |
| RAYNE HATCH WOOD ROAD | CLASS III      |
| RUSSELLS ROAD         | UNCLASSIFIED   |
| THE LIMES             | UNCLASSIFIED   |
| THE LINDENS           | PRIVATE ROAD   |
| THE STREET            | A ROAD         |
| WOODLAND WAY          | UNCLASSIFIED   |
| TOTAL                 | 27             |

List produced under section 36 of the Highways Act.

DISTRICT NAME: BRAINTREE

ROAD NAME PARISH NAME: GREAT BARDFIELD

Information Correct at : 01-APR-2025

**Essex** Highways

LOCATION

| ALIENOR AVENUE      | UNCLASSIFIED                  |
|---------------------|-------------------------------|
| BARDFIELD CENTRE    | PRIVATE ROAD                  |
| BELL LANE           | CLASS III                     |
| BENDLOWES ROAD      | UNCLASSIFIED                  |
| BESLYNS ROAD        | UNCLASSIFIED                  |
| BRAINTREE ROAD      | CLASS III                     |
| BRIDGE STREET       | B ROAD                        |
| BROOK STREET        | CLASS III                     |
| BUSHETT FARM LANE   | UNCLASSIFIED                  |
| CASTLE SHOT         | PRIVATE ROAD                  |
| COOKS LANE          | UNCLASSIFIED                  |
| CROWN STREET        | CLASS III                     |
| DUNMOW ROAD         | ADJ. WHITE HOUSE PRIVATE ROAD |
| DUNMOW ROAD         | B ROAD                        |
| DURHAM CLOSE        | UNCLASSIFIED                  |
| HIGH STREET         | B ROAD                        |
| MEADOW VIEW         | PRIVATE ROAD                  |
| MILL CLOSE          | UNCLASSIFIED                  |
| MILL GREEN CLOSE    | PRIVATE ROAD                  |
| MILL ROAD           | UNCLASSIFIED                  |
| NEWLAND AVENUE      | UNCLASSIFIED                  |
| NORTHAMPTON MEADOW  | UNCLASSIFIED                  |
| NORTHFIELD          | PRIVATE ROAD                  |
| PARKGATE            | UNCLASSIFIED                  |
| VINE STREET         | B ROAD                        |
| WALTHAMS CROSS ROAD | UNCLASSIFIED                  |
| TOTAL               | 26                            |

List produced under section 36 of the Highways Act.

DISTRICT NAME: BRAINTREE

ROAD NAME PARISH NAME:

PARISH NAME: GREAT HENNY



Information Correct at: 01-APR-2025

LOCATION

| AMOS HILL            | UNCLASSIFIED |
|----------------------|--------------|
| APPLECROFT FARM ROAD | UNCLASSIFIED |
| CHURCH LANE          | UNCLASSIFIED |
| CLAY HILL            | UNCLASSIFIED |
| HENNY ROAD           | CLASS III    |
| HENNY STREET         | CLASS III    |
| LOSHOUSE FARM ROAD   | UNCLASSIFIED |
| STONEHOUSE FARM ROAD | UNCLASSIFIED |
| TYMPERLEY FARM ROAD  | UNCLASSIFIED |
| TOTAL                | 9            |

List produced under section 36 of the Highways Act.

DISTRICT NAME: BRAINTREE

ROAD NAME PARISH N

PARISH NAME: GREAT MAPLESTEAD



Information Correct at: 01-APR-2025

LOCATION

| ALDERFORD FARM ROAD   |    | UNCLASSIFIED |
|-----------------------|----|--------------|
| ALDERFORD STREET      |    | UNCLASSIFIED |
| BARRETTS HALL ROAD    |    | UNCLASSIFIED |
| BENNETTS ROAD         |    | UNCLASSIFIED |
| CHURCH STREET         |    | UNCLASSIFIED |
| DYNES HALL ROAD       |    | CLASS III    |
| GREAT MAPLESTEAD ROAD |    | CLASS III    |
| HOSDENS LANE          |    | UNCLASSIFIED |
| HULLS ROAD            |    | UNCLASSIFIED |
| LUCKING STREET        |    | CLASS III    |
| MAPLESTEAD HALL ROAD  |    | CLASS III    |
| MILL LANE             |    | UNCLASSIFIED |
| MONKS LODGE ROAD      |    | UNCLASSIFIED |
| TOTAL                 | 13 |              |

List produced under section 36 of the Highways Act.

DISTRICT NAME: BRAINTREE

ROAD NAME PARISH NAME: GREAT NOTLEY

Information Correct at: 01-APR-2025

**Essex** Highways

LOCATION

STATUS

| ALVERTON CLOSE   | UNCLASSIFIED |
|--|--------------|
| ASHDOWN CLOSE  | UNCLASSIFIED |
| AUDLEY CLOSE   | UNCLASSIFIED |
| AVENUE EAST  | UNCLASSIFIED |
| AVENUE WEST  | UNCLASSIFIED |
| AYLESBURY DRIVE  | UNCLASSIFIED |
| BLICKLING ROAD   | UNCLASSIFIED |
| BRANCASTER DRIVE   | UNCLASSIFIED |
| BRIDGE END LANE  | UNCLASSIFIED |
| BURGHLEY CLOSE   | UNCLASSIFIED |
| BUSINESS PARK LINK   | UNCLASSIFIED |
| BUSINESS PARK ROAD ROUNDABOUT  | UNCLASSIFIED |
| BUTTERMERE   | UNCLASSIFIED |
| CALDBECK WAY   | PRIVATE ROAD |
| CARPENTERS DRIVE   | UNCLASSIFIED |
| CHARLECOTE ROAD  | UNCLASSIFIED |
| CHATSWORTH AVENUE  | UNCLASSIFIED |
| CHATSWORTH AVENUE  | PRIVATE ROAD |
| CHESTNUT AVENUE  | UNCLASSIFIED |
| CHESTNUT AVENUE  | PRIVATE ROAD |
| CLEVEDON CLOSE   | UNCLASSIFIED |
| COLVILLE CLOSE   | UNCLASSIFIED |
| CONISTON CLOSE   | UNCLASSIFIED |
| COOPERS CRESCENT   | UNCLASSIFIED |
| CRUMMOCK CLOSE   | UNCLASSIFIED |
| CUCKOO WAY   | UNCLASSIFIED |
| CUCKOO WAY ROUNDABOUT  | UNCLASSIFIED |
| CUT HEDGE  | UNCLASSIFIED |
| DAPHNE CLOSE   | UNCLASSIFIED |
| DERWENT WAY  | UNCLASSIFIED |
| DRAYMANS GROVE   | UNCLASSIFIED |
| ELDER FIELD  | UNCLASSIFIED |
| ELLEN WAY  | UNCLASSIFIED |
| ELSHAM DRIVE   | PRIVATE ROAD |
| ELSHAM DRIVE   | UNCLASSIFIED |
| ENNERDALE AVENUE   | UNCLASSIFIED |
| FARRIERS WAY   | UNCLASSIFIED |
| FELBRIGG CLOSE   | UNCLASSIFIED |
| FRAMLINGHAM WAY  | PRIVATE ROAD |
| FRAMLINGHAM WAY  | UNCLASSIFIED |
| GARDEN VILLAGE WAY   | A ROAD       |
| GARDEN VILLAGE WAY<br>GARDEN VILLAGE WAY ROUNDABOUT AT BUSINESS PARK | A ROAD       |
| GARDEN VILLAGE WAY ROUNDABOUT CUCKOO WAY                             | A ROAD       |
| GARDEN VILLAGE WAY ROUNDABOUT SPRINGWOOD LINK                        | A ROAD       |
| GILPIN WAY   | UNCLASSIFIED |
| GRANTHAM AVENUE  | UNCLASSIFIED |
|  | UNCLASSIFIED |

List produced under section 36 of the Highways Act.

DISTRICT NAME: BRAINTREE

ROAD NAME PARISH NAME:

PARISH NAME: GREAT NOTLEY



Information Correct at : 01-APR-2025

LOCATION

STATUS

| GRASMERE CLOSE                   |                | UNCLASSIFIED |
|----------------------------------|----------------|--------------|
| GREAT LEIGHS BYPASS              |                | UNCLASSIFIED |
| GREAT NOTLEY AVENUE              |                | UNCLASSIFIED |
| HARDWICK CLOSE                   |                | UNCLASSIFIED |
| HARNHAM DRIVE                    |                | UNCLASSIFIED |
| HIDCOTE WAY                      |                | UNCLASSIFIED |
| HIGHCLERE ROAD                   |                | UNCLASSIFIED |
| ICKWORTH CLOSE                   |                | UNCLASSIFIED |
| LANGDALE                         |                | UNCLASSIFIED |
| LEVENS WAY                       |                | UNCLASSIFIED |
| LONDON ROAD                      |                | CLASS III    |
| LONDON ROAD ROUNDABOUT NORTH     |                | CLASS III    |
| LONG MEADOW                      |                | UNCLASSIFIED |
| LUDHAM HALL LANE                 |                | PRIVATE ROAD |
| MALLARD CLOSE                    |                | UNCLASSIFIED |
| MELFORD GROVE                    |                | UNCLASSIFIED |
| MILLERS DRIVE                    |                | PRIVATE ROAD |
| MILLERS DRIVE                    |                | UNCLASSIFIED |
| NOTLEY GREEN                     |                | UNCLASSIFIED |
| OFF GARDEN VILLAGE WAY           |                | UNCLASSIFIED |
| OFF QUEENBOROUGH LANE ROUNDABOUT |                | UNCLASSIFIED |
| PANNERS ROUNDABOUT               | JUNCTION B1256 | A ROAD       |
| PENSHURST PLACE                  |                | UNCLASSIFIED |
| PETWORTH CLOSE                   |                | PRIVATE ROAD |
| PETWORTH CLOSE                   |                | UNCLASSIFIED |
| PINTAIL CRESCENT                 |                | UNCLASSIFIED |
| PLOUGHMANS LANE                  |                | UNCLASSIFIED |
| POCHARD WAY                      |                | UNCLASSIFIED |
| PRIORY LANE                      |                | UNCLASSIFIED |
| QUEENBOROUGH LANE                |                | CLASS III    |
| QUEENBOROUGH LANE ROUNDABOUT     |                | CLASS III    |
| RAGLEY CLOSE                     |                | UNCLASSIFIED |
| RIDINGS AVENUE                   |                | UNCLASSIFIED |
| RYDAL WAY                        |                | UNCLASSIFIED |
| SADDLERS CLOSE                   |                | UNCLASSIFIED |
| SHELDUCK CRESCENT                |                | UNCLASSIFIED |
| SHERINGHAM DRIVE                 |                | UNCLASSIFIED |
| SHIRES CLOSE                     |                | UNCLASSIFIED |
| SKIDDAW CLOSE                    |                | UNCLASSIFIED |
| SORREL GROVE                     |                | UNCLASSIFIED |
| STANSTRETE FIELD                 |                | UNCLASSIFIED |
| TAILORS CLOSE                    |                | UNCLASSIFIED |
| TEAL CLOSE                       |                | UNCLASSIFIED |
| THATCHERS WAY                    |                | UNCLASSIFIED |
| THE CHASE                        |                | PRIVATE ROAD |
| THE SQUARE REAR ACCESS           |                | PRIVATE ROAD |

List produced under section 36 of the Highways Act.

DISTRICT NAME: BRAINTREE

ROAD NAME PARISH NAME: GREAT NOTLEY



Information Correct at: 01-APR-2025

LOCATION

| THIRLMERE CLOSE  |     | UNCLASSIFIED |
|------------------|-----|--------------|
| THORINGTON CLOSE |     | UNCLASSIFIED |
| TIMBERS CLOSE    |     | UNCLASSIFIED |
| TORVER CLOSE     |     | UNCLASSIFIED |
| TUFTED CLOSE     |     | UNCLASSIFIED |
| ULLSWATER CLOSE  |     | UNCLASSIFIED |
| WHITEGATES CLOSE |     | UNCLASSIFIED |
| WIGEON CLOSE     |     | UNCLASSIFIED |
| WINDERMERE DRIVE |     | UNCLASSIFIED |
| WOOD WAY         |     | UNCLASSIFIED |
| TOTAL            | 102 |              |

List produced under section 36 of the Highways Act.

DISTRICT NAME: BRAINTREE

ROAD NAME PARISH NAME: GREAT SALING



Information Correct at: 01-APR-2025

LOCATION

| BARDFIELD ROAD    | CLASS III    |
|-------------------|--------------|
| BARDFIELD ROAD    | UNCLASSIFIED |
| GLEBE ROAD        | CLASS III    |
| GREAT SALING ROAD | CLASS III    |
| MOUNTS FARM ROAD  | UNCLASSIFIED |
| NEW PASTURE LANE  | UNCLASSIFIED |
| PICCOTTS LANE     | UNCLASSIFIED |
| TOTAL             | 7            |

List produced under section 36 of the Highways Act.

DISTRICT NAME: BRAINTREE

ROAD NAME

PARISH NAME: GREAT YELDHAM



Information Correct at: 01-APR-2025

LOCATION

STATUS

| ARMSTRONG WAY       |       |    | UNCLASSIFIED |
|---------------------|-------|----|--------------|
| ARMSTRONG WAY       |       |    | PRIVATE ROAD |
| BARON WAY           |       |    | UNCLASSIFIED |
| BARON WAY           |       |    | PRIVATE ROAD |
| BRIDGE STREET       |       |    | CLASS III    |
| BUTLERS WAY         |       |    | UNCLASSIFIED |
| CARLETON CLOSE      |       |    | UNCLASSIFIED |
| CHURCH ROAD         |       |    | A ROAD       |
| CHURCHFIELDS        |       |    | UNCLASSIFIED |
| DICKETT'S HILL      |       |    | A ROAD       |
| DUNCAN RISE         |       |    | UNCLASSIFIED |
| EARLE GREEN         |       |    | PRIVATE ROAD |
| GOODCHILD WAY       |       |    | UNCLASSIFIED |
| GREAT OAK COURT     |       |    | PRIVATE ROAD |
| HIGH STREET         |       |    | A ROAD       |
| HIGHFIELDS          |       |    | UNCLASSIFIED |
| LEATHER LANE        |       |    | CLASS III    |
| LITTLE HYDE CLOSE   |       |    | UNCLASSIFIED |
| LITTLE HYDE ROAD    |       |    | PRIVATE ROAD |
| LITTLE HYDE ROAD    |       |    | UNCLASSIFIED |
| LITTLE YELDHAM ROAD |       |    | CLASS III    |
| MARKET GROVE        |       |    | UNCLASSIFIED |
| NORTH ROAD          |       |    | CLASS III    |
| OAKTREE GARDENS     |       |    | PRIVATE ROAD |
| POOLE STREET        |       |    | A ROAD       |
| POPLAR CLOSE        |       |    | PRIVATE ROAD |
| RIDGEWELL ROAD      |       |    | A ROAD       |
| STAMBOURNE ROAD     |       |    | CLASS III    |
| STATION VIEW        |       |    | PRIVATE ROAD |
| STATION VIEW        |       |    | UNCLASSIFIED |
| THE CROFT           |       |    | UNCLASSIFIED |
| TILBURY ROAD        |       |    | CLASS III    |
| TOPPESFIELD ROAD    |       |    | CLASS III    |
| WHITLOCK DRIVE      |       |    | UNCLASSIFIED |
|                     | TOTAL | 34 |              |

List produced under section 36 of the Highways Act.

DISTRICT NAME: BRAINTREE

ROAD NAME PARISH NAME:

PARISH NAME: GREENSTEAD GREEN



LOCATION

STATUS

| BIRCHWOOD ROAD       | UNCLASSIFIED |
|----------------------|--------------|
| BOURNEBRIDGE HILL    | A ROAD       |
| BRADLEYS LANE        | UNCLASSIFIED |
| BRAINTREE ROAD       | A ROAD       |
| BURTONS GREEN ROAD   | CLASS III    |
| CANGLE LANE          | UNCLASSIFIED |
| CHURCH ROAD          | CLASS III    |
| COLCHESTER ROAD      | A ROAD       |
| COLNE ENGAINE ROAD   | UNCLASSIFIED |
| CROCKLANDS           | UNCLASSIFIED |
| DEANS HALL ROAD      | CLASS III    |
| DYNES HALL ROAD      | CLASS III    |
| GRANGE HILL          | CLASS III    |
| GREENSTEAD HALL ROAD | CLASS III    |
| HALSTEAD ROAD        | A ROAD       |
| HEDINGHAM ROAD       | A ROAD       |
| HIGH BARN HALL ROAD  | UNCLASSIFIED |
| LANGLEY MILL ROAD    | UNCLASSIFIED |
| LETCHES LANE         | CLASS III    |
| LETCHES LANE         | UNCLASSIFIED |
| MOAT FARM ROAD       | UNCLASSIFIED |
| NEWHOUSE ROAD        | UNCLASSIFIED |
| OAK ROAD             | UNCLASSIFIED |
| PARLEY BEAMS ROAD    | CLASS III    |
| PLAISTOW GREEN ROAD  | CLASS III    |
| POST OFFICE ROAD     | UNCLASSIFIED |
| RAVENS HALL ROAD     | CLASS III    |
| RAYNE HATCH LANE     | UNCLASSIFIED |
| RICHARDSON LANE      | PRIVATE ROAD |
| RICHARDSON LANE      | UNCLASSIFIED |
| RUSSELLS ROAD        | UNCLASSIFIED |
| SLOE LANE            | UNCLASSIFIED |
| STANSTEAD HALL ROAD  | UNCLASSIFIED |
| STAR LANE            | UNCLASSIFIED |
| STISTED ROAD         | CLASS III    |
| SUDBURY ROAD         | A ROAD       |
| WATERS WAY           | UNCLASSIFIED |
| WATERS WAY           | PRIVATE ROAD |
| WHITE ASH GREEN      | CLASS III    |
| WHITINGS ROAD        | UNCLASSIFIED |
| ΤΟΤΑΙ 40             |              |

List produced under section 36 of the Highways Act.

DISTRICT NAME: BRAINTREE

ROAD NAME PARISH

PARISH NAME: HALSTEAD URBAN



Essex

LOCATION

STATUS

| ABELS ROAD         |               | UNCLASSIFIED   |
|--------------------|---------------|----------------|
| ACORN AVENUE       |               | UNCLASSIFIED   |
| ADAMS COURT        |               | PRIVATE ROAD   |
| APPLE TREE CLOSE   |               | UNCLASSIFIED   |
| ASH RISE           |               | UNCLASSIFIED   |
| ASHLONG GROVE      |               | UNCLASSIFIED   |
| BALLS CHASE        |               | UNCLASSIFIED   |
| BEECH AVENUE       |               | UNCLASSIFIED   |
| BENTALL CLOSE      |               | UNCLASSIFIED   |
| BERIDGE ROAD       |               | UNCLASSIFIED   |
| BLAMSTERS CRESCENT |               | UNCLASSIFIED   |
| BOIS HALL GARDENS  |               | UNCLASSIFIED   |
| BOURCHIER WAY      |               | UNCLASSIFIED   |
| BOURNE CLOSE       |               | UNCLASSIFIED   |
| BOX MILL LANE      |               | UNCLASSIFIED   |
| BRENDON DRIVE      |               | UNCLASSIFIED   |
| BREWERY DRIVE      |               | UNCLASSIFIED   |
| BREWSTER CLOSE     |               | UNCLASSIFIED   |
| BRIDGE STREET      |               | A ROAD         |
| BROOK FARM CLOSE   |               | UNCLASSIFIED   |
| BROOK STREET       |               | CLASS III      |
| BROOM HILL         | CHIPPING HILL | UNCLASSIFIED   |
| BROTON DRIVE       |               | UNCLASSIFIED   |
| BULLFINCH DRIVE    |               | UNCLASSIFIED   |
| BUTLER ROAD        |               | UNCLASSIFIED   |
| CHAFFINCH WAY      |               | UNCLASSIFIED   |
| CHAPEL HILL        |               | CLASS III      |
| CHAPEL STREET      |               | UNCLASSIFIED   |
| CHAPEL STREET      |               | PRIVATE STREET |
| CHERRY TREE CLOSE  |               | UNCLASSIFIED   |
| CHURCHILL AVENUE   |               | UNCLASSIFIED   |
| CLARE CLOSE        |               | UNCLASSIFIED   |
| CLARK FIELD        |               | PRIVATE ROAD   |
| CLOVERS            |               | UNCLASSIFIED   |
| COGGESHALL WAY     |               | UNCLASSIFIED   |
| COLCHESTER ROAD    |               | A ROAD         |
| COLNE ROAD         |               | CLASS III      |
| COLNE ROAD CLOSE   |               | UNCLASSIFIED   |
| COLNE VALLEY CLOSE |               | UNCLASSIFIED   |
| CONIES ROAD        |               | UNCLASSIFIED   |
| CONWAY CLOSE       |               | UNCLASSIFIED   |
| COOKS CLOSE        |               | UNCLASSIFIED   |
| COURTAULD CLOSE    |               | UNCLASSIFIED   |
| COURTLANDS         |               | PRIVATE ROAD   |
| CROSSFIELDS        |               | PRIVATE ROAD   |
| CUTTING DRIVE      |               | UNCLASSIFIED   |

List produced under section 36 of the Highways Act.

DISTRICT NAME: BRAINTREE

ROAD NAME PARISH NAME: HALSTEAD URBAN

Information Correct at: 01-APR-2025

Highways

Essex

LOCATION

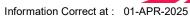
| DE VERES ROAD      | UNCLAS                     | SIFIED |
|--------------------|----------------------------|--------|
| DOOLEY ROAD        | UNCLAS                     | SIFIED |
| DORSET CLOSE       | FOO                        | TPATH  |
| EAST MILL          | PRIVATE                    | ROAD   |
| ELIZABETH WAY      | PRIVATE                    | ROAD   |
| ELM DRIVE          | UNCLAS                     | SIFIED |
| EVANS COURT        | UNCLAS                     | SIFIED |
| FACTORY LANE EAST  | UNCLAS                     | SIFIED |
| FACTORY LANE WEST  | UNCLAS                     | SIFIED |
| FENN ROAD          | UNCLAS                     | SIFIED |
| FIFTH AVENUE       | BLUEBRIDGE IND EST PRIVATE | ROAD   |
| FIRST AVENUE       | UNCLAS                     | SIFIED |
| FIRWOODS ROAD      | UNCLAS                     | SIFIED |
| FOURTH AVENUE      | UNCLAS                     | SIFIED |
| FRENCH CLOSE       | PRIVATE S                  | TREET  |
| GARDENERS ROAD     | UNCLAS                     | SIFIED |
| GODWIN CLOSE       | UNCLAS                     | SIFIED |
| GRANGE CLOSE       | UNCLAS                     | SIFIED |
| GREENBANKS         | PRIVATE                    | ROAD   |
| HALL CHASE         | PRIVATE                    | ROAD   |
| HAROLD CLOSE       | PRIVATE                    | ROAD   |
| HARVEY STREET      | UNCLAS                     | SIFIED |
| HAWTHORN CLOSE     | UNCLAS                     | SIFIED |
| HEAD STREET        | A                          | ROAD   |
| HEDINGHAM ROAD     | A                          | ROAD   |
| HERON WAY          | PRIVATE                    | ROAD   |
| HIGH STREET        | A                          | ROAD   |
| HIGHFIELDS         | UNCLAS                     | SIFIED |
| HOLMAN ROAD        | UNCLAS                     | SIFIED |
| HOLMES ROAD        | PRIVATE                    | ROAD   |
| HOLMES ROAD        | UNCLAS                     | SIFIED |
| HONEYWOOD ROAD     | UNCLAS                     | SIFIED |
| HOWE CHASE         | PRIVATE                    | ROAD   |
| JOHNSTON CLOSE     | UNCLAS                     | SIFIED |
| JUNIPER CLOSE      | UNCLAS                     | SIFIED |
| KESTREL RISE       | UNCLAS                     | SIFIED |
| KINGFISHER MEADOWS | UNCLAS                     | SIFIED |
| KINGS ROAD         | UNCLAS                     | SIFIED |
| KNOWLES CLOSE      | UNCLAS                     | SIFIED |
| LARKS RISE         | UNCLAS                     | SIFIED |
| LEE CLOSE          | PRIVATE                    | ROAD   |
| LINK ROAD          | UNCLAS                     | SIFIED |
| LOCK ROAD          | UNCLAS                     | SIFIED |
| LOWER FENN ROAD    | UNCLAS                     | SIFIED |
| MALLOWS FIELD      | UNCLAS                     | SIFIED |
| MANFIELD           | UNCLAS                     | SIFIED |
|                    |                            |        |

List produced under section 36 of the Highways Act.

DISTRICT NAME: BRAINTREE

ROAD NAME PARISH NAME:

PARISH NAME: <u>HALSTEAD URBAN</u>



Highways

Essex

LOCATION

STATUS

| MAPLE CLOSE         |                | UNCLASSIFIED   |
|---------------------|----------------|----------------|
| MARKET HILL         |                | A ROAD         |
| MARTIN'S ROAD       |                | UNCLASSIFIED   |
| MATHEWS CLOSE       |                | UNCLASSIFIED   |
| MAYDA CLOSE         |                | PRIVATE ROAD   |
| MEADOW CLOSE        |                | UNCLASSIFIED   |
| MEDINA COURT        |                | PRIVATE ROAD   |
| MICHAEL AVENUE      |                | UNCLASSIFIED   |
| MIDDLEFIELD         |                | PRIVATE ROAD   |
| MILL BRIDGE         |                | PRIVATE ROAD   |
| MILL BRIDGE         |                | UNCLASSIFIED   |
| MILL CHASE          |                | UNCLASSIFIED   |
| MILL GREEN          |                | UNCLASSIFIED   |
| MITCHELL AVENUE     |                | UNCLASSIFIED   |
| MITCHELL AVENUE CUT |                | PRIVATE ROAD   |
| MONKLANDS COURT     |                | UNCLASSIFIED   |
| MORLEY ROAD         |                | UNCLASSIFIED   |
| MORTON WAY          |                | PRIVATE STREET |
| MORTON WAY          |                | UNCLASSIFIED   |
| MOUNT HILL          |                | A ROAD         |
| MOUNT PLEASANT      |                | UNCLASSIFIED   |
| MOUNT RISE          |                | PRIVATE ROAD   |
| NEALE ROAD          |                | UNCLASSIFIED   |
| NETHER COURT        |                | UNCLASSIFIED   |
| NETHER PRIORY       |                | PRIVATE ROAD   |
| NEW STREET          |                | UNCLASSIFIED   |
| NIGHTINGALE DRIVE   |                | PRIVATE ROAD   |
| OAK COTTAGES ROAD   |                | UNCLASSIFIED   |
| OAK ROAD            |                | UNCLASSIFIED   |
| OAK YARD            |                | PRIVATE ROAD   |
| OLD TAN YARD        |                | PRIVATE ROAD   |
| ORCHARD AVENUE      |                | UNCLASSIFIED   |
| OSBORNE CLOSE       |                | UNCLASSIFIED   |
| OSPREY ROAD         |                | PRIVATE ROAD   |
| OXFORD ROAD         |                | UNCLASSIFIED   |
| OZIER FIELD         |                | PRIVATE ROAD   |
| OZIER FIELD         |                | UNCLASSIFIED   |
| PARK DRIVE          |                | UNCLASSIFIED   |
| PARKER WAY          |                | UNCLASSIFIED   |
| PARSONAGE STREET    |                | UNCLASSIFIED   |
| PEAR TREE CLOSE     |                | UNCLASSIFIED   |
| PITCHARDS           | TRINITY SCH CH | UNCLASSIFIED   |
| POPLAR CLOSE        |                | UNCLASSIFIED   |
| PORTWAY COURT       |                | UNCLASSIFIED   |
| PRETORIA ROAD       |                | UNCLASSIFIED   |
| PRIOR CLOSE         |                | UNCLASSIFIED   |

List produced under section 36 of the Highways Act.

DISTRICT NAME: BRAINTREE

ROAD NAME

PARISH NAME: HALSTEAD URBAN



Information Correct at: 01-APR-2025

LOCATION

STATUS

| RAMSEY ROAD                    | UNCLASSIFIED   |
|--------------------------------|----------------|
| RAVENS AVENUE                  | UNCLASSIFIED   |
| RAWLINSON CHASE                | UNCLASSIFIED   |
| RAWLINSON CHASE                | PRIVATE ROAD   |
| RAYNER WAY                     | UNCLASSIFIED   |
| REED MEADOW                    | PRIVATE ROAD   |
| REYNOLDS DRIVE                 | PRIVATE STREET |
| RIVER CLOSE                    | UNCLASSIFIED   |
| RONALD ROAD                    | UNCLASSIFIED   |
| ROSE YARD                      | PRIVATE ROAD   |
| ROSEMARY LANE                  | UNCLASSIFIED   |
| ROSEMARY LANE                  | PRIVATE ROAD   |
| ROUNDACRE                      | UNCLASSIFIED   |
| RYE HILLS                      | UNCLASSIFIED   |
| SAXON CLOSE                    | UNCLASSIFIED   |
| SCHOOL CHASE                   | PRIVATE STREET |
| SECOND AVENUE                  | UNCLASSIFIED   |
| SLOE HILL                      | CLASS III      |
| SLOUGH FARM ROAD               | UNCLASSIFIED   |
| SMITH GARDENS                  | PRIVATE STREET |
| SOUTH CLOSE                    | UNCLASSIFIED   |
| ST ANDREWS ROAD                | PRIVATE ROAD   |
| ST JAMES CLOSE                 | UNCLASSIFIED   |
| STANLEY ROAD                   | UNCLASSIFIED   |
| STANSTEAD ROAD                 | UNCLASSIFIED   |
| STARLING CLOSE                 | PRIVATE ROAD   |
| STEED CROFT                    | PRIVATE ROAD   |
| SUDBURY ROAD                   | A ROAD         |
| SWALLOW WALK                   | UNCLASSIFIED   |
| THE CAUSEWAY                   | UNCLASSIFIED   |
| THE CENTRE                     | UNCLASSIFIED   |
| THE PIPPINS                    | UNCLASSIFIED   |
| THE RAMSEY SCHOOL SERVICE ROAD | PRIVATE ROAD   |
| THE SLATE                      | UNCLASSIFIED   |
| THE TYTHINGS                   | UNCLASSIFIED   |
| THIRD AVENUE                   | UNCLASSIFIED   |
| THIRD AVENUE                   | PRIVATE ROAD   |
| THREE GATES CLOSE              | UNCLASSIFIED   |
| TIDINGS HILL                   | UNCLASSIFIED   |
| TRINITY MEWS                   | PRIVATE ROAD   |
| TRINITY ROAD                   | UNCLASSIFIED   |
| TRINITY STREET                 | A ROAD         |
| TWEED CLOSE                    | UNCLASSIFIED   |
| TYLNEYS ROAD                   | PRIVATE STREET |
| TYLNEYS ROAD                   | UNCLASSIFIED   |
| UPPER CHAPEL STREET            | PRIVATE STREET |
|                                |                |

List produced under section 36 of the Highways Act.

DISTRICT NAME: BRAINTREE

PARISH NAME: HALSTEAD URBAN ROAD NAME



Information Correct at: 01-APR-2025

LOCATION

STATUS

| UPPER FENN ROAD    |     | UNCLASSIFIED   |
|--------------------|-----|----------------|
| UPPER TRINITY ROAD |     | UNCLASSIFIED   |
| VICARAGE MEADOW    |     | PRIVATE ROAD   |
| WARREN ROAD        |     | UNCLASSIFIED   |
| WEAVERS ROW        |     | UNCLASSIFIED   |
| WELL FIELD         |     | UNCLASSIFIED   |
| WEST ROAD          |     | UNCLASSIFIED   |
| WHITE HORSE AVENUE |     | UNCLASSIFIED   |
| WILLOW WAY         |     | UNCLASSIFIED   |
| WINDMILL ROAD      |     | UNCLASSIFIED   |
| WINSTON WAY        |     | UNCLASSIFIED   |
| WINSTON WAY        |     | PRIVATE STREET |
| WRIGHT GROVE       |     | PRIVATE ROAD   |
| TOTAL              | 197 |                |

List produced under section 36 of the Highways Act.

DISTRICT NAME: BRAINTREE

ROAD NAME PARISH

PARISH NAME: <u>HATFIELD PEVEREL</u>



Information Correct at: 01-APR-2025

LOCATION

STATUS

| ARTHY CLOSE                            | UNCLASSIFIED   |
|--|----------------|
| ASH CLOSE                              | PRIVATE ROAD   |
| BAKER AVENUE                           | UNCLASSIFIED   |
| BEECH RISE                             | UNCLASSIFIED   |
| BELFRY AVENUE                          | PRIVATE STREET |
| BENNETT WAY                            | UNCLASSIFIED   |
| BIRKDALE RISE                          | PRIVATE STREET |
| BIRKDALE RISE                          | UNCLASSIFIED   |
| BOREHAM BYPASS                         | A ROAD         |
| BUMFORDS LANE                          | UNCLASSIFIED   |
| BURY LANE                              | PRIVATE ROAD   |
| BURY LANE                              | B ROAD         |
| BUTCHERS WAY                           | PRIVATE ROAD   |
| CHAPLIN DRIVE                          | PRIVATE ROAD   |
| CHESTNUT AVENUE                        | UNCLASSIFIED   |
| CHURCH ROAD                            | UNCLASSIFIED   |
| CONQUERORS CLOSE                       | UNCLASSIFIED   |
| CRABB'S HILL                           | UNCLASSIFIED   |
| CROSS WAY                              | PRIVATE ROAD   |
| DAMASES LANE                           | UNCLASSIFIED   |
| DE VERE CLOSE                          | UNCLASSIFIED   |
| ELIZABETH WAY                          | PRIVATE ROAD   |
| FERNDOWN WAY                           | UNCLASSIFIED   |
| FITCH CLOSE                            | PRIVATE ROAD   |
| FITCH CLOSE                            | UNCLASSIFIED   |
| GARDEN FIELD                           | UNCLASSIFIED   |
| GLEBEFIELD ROAD                        | UNCLASSIFIED   |
| GLENEAGLES WAY                         | UNCLASSIFIED   |
| GREEN CLOSE                            | PRIVATE ROAD   |
| HANBURY GROVE                          | PRIVATE ROAD   |
| HANBURY GROVE                          | PRIVATE STREET |
| HATFIELD PEVEREL BYPASS                | A ROAD         |
| HATFIELD ROAD NORTHBOUND SLIP FROM A12 | B ROAD         |
| HATFIELD ROAD NORTHBOUND SLIP TO A12   | B ROAD         |
| HATFIELD ROAD SOUTHBOUND SLIP TO A12   | B ROAD         |
| HAWTHORN ROAD                          | UNCLASSIFIED   |
| INGELRICA AVENUE                       | UNCLASSIFIED   |
| LABURNUM WAY                           | UNCLASSIFIED   |
| LINK ROAD                              | UNCLASSIFIED   |
| LONDON ROAD                            | B ROAD         |
| MALDON ROAD                            | B ROAD         |
| MANOR ROAD                             | UNCLASSIFIED   |
| MARINA ROAD                            | PRIVATE ROAD   |
| MORTIMER ROAD                          | UNCLASSIFIED   |
| MOWDEN HALL LANE                       | CLASS III      |
| MOWDEN HALL LANE                       | UNCLASSIFIED   |

List produced under section 36 of the Highways Act.

DISTRICT NAME: BRAINTREE

ROAD NAME PARISH NAME: HATFIELD PEVEREL

Highways Information Correct at: 01-APR-2025

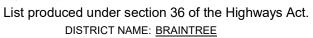
Essex

LOCATION

STATUS

| NEW ROAD                                     |           | UNCLASSIFIED   |
|--|-----------|----------------|
| NORTHBOUND SLIP TO HATFIELD PEVEREL          | BURY LANE | B ROAD         |
| NORTHBOUND SLIP TO HATFIELD PEVEREL          | BURY LANE | A ROAD         |
| NORTH-EAST SLIP FROM HATFIELD PEVEREL TO A12 |           | B ROAD         |
| NOUNSLEY ROAD                                |           | UNCLASSIFIED   |
| ORCHARD CLOSE                                |           | PRIVATE ROAD   |
| PEVEREL AVENUE                               |           | PRIVATE ROAD   |
| PRIORY CLOSE                                 |           | UNCLASSIFIED   |
| PRIORY FARM ROAD                             |           | UNCLASSIFIED   |
| PRIORY MEWS                                  |           | PRIVATE ROAD   |
| PROSPECT CLOSE                               |           | UNCLASSIFIED   |
| RANULPH WAY                                  |           | UNCLASSIFIED   |
| REMEMBRANCE AVENUE                           |           | UNCLASSIFIED   |
| ROMAN ROAD                                   |           | A ROAD         |
| ROOKERY CLOSE                                |           | UNCLASSIFIED   |
| ROWAN WAY                                    |           | UNCLASSIFIED   |
| RYE CLOSE                                    |           | UNCLASSIFIED   |
| SANDWICH CLOSE                               |           | PRIVATE STREET |
| SOUTHBOUND SLIP TO HATFIELD PEVEREL FROM A12 |           | A ROAD         |
| SPORTSMANS LANE                              |           | UNCLASSIFIED   |
| SPRING LANE                                  |           | CLASS III      |
| ST ANDREW'S ROAD                             |           | UNCLASSIFIED   |
| STATION ROAD                                 |           | CLASS III      |
| STATION TERRACE                              |           | PRIVATE ROAD   |
| STATION VIEW                                 |           | PRIVATE ROAD   |
| STONEPATH DRIVE                              |           | UNCLASSIFIED   |
| STRUTT CLOSE                                 |           | UNCLASSIFIED   |
| SUNNINGDALE FALL                             |           | UNCLASSIFIED   |
| SWAN CLOSE                                   |           | UNCLASSIFIED   |
| TERLING HALL ROAD                            |           | CLASS III      |
| TERLING ROAD                                 |           | CLASS III      |
| THE GREEN                                    |           | UNCLASSIFIED   |
| THE PINES                                    |           | UNCLASSIFIED   |
| THE STREET                                   |           | B ROAD         |
| TOULMIN ROAD                                 |           | UNCLASSIFIED   |
| ULTING ROAD                                  |           | CLASS III      |
| VICARAGE CRESCENT                            |           | UNCLASSIFIED   |
| WARREN END                                   |           | PRIVATE STREET |
| WEALE CLOSE                                  |           | PRIVATE ROAD   |
| WENTWORTH CLOSE                              |           | UNCLASSIFIED   |
| WICKHAM BISHOPS ROAD                         |           | UNCLASSIFIED   |
| WILLOW CRESCENT                              |           | UNCLASSIFIED   |
| WITHAM BYPASS                                |           | A ROAD         |
| WOODFIELD WAY                                |           | UNCLASSIFIED   |
| WOODHAM DRIVE                                |           | UNCLASSIFIED   |
| WOODLAND CLOSE                               |           | UNCLASSIFIED   |

| Highways and Transportation Department<br>List produced under section 36 of the Highways Act.<br>DISTRICT NAME: BRAINTREE | Infc | Essex<br>Highways | Page 59      |
|---|------|-------------------|--------------|
| ROAD NAME PARISH NAME: <u>HATFIELD PEVEREL</u>  | LO(  | CATION            | STATUS       |
| WORLDS END  |      |                   | CLASS III    |
| YEW TREE CLOSE  |      |                   | UNCLASSIFIED |
| TOTAL   | 94   |                   |              |



PARISH NAME: <u>HELIONS BUMPSTEAD</u> ROAD NAME



Information Correct at: 01-APR-2025

LOCATION

| CAMPS ROAD             |    | CLASS III    |
|------------------------|----|--------------|
| CHURCH HILL            |    | CLASS III    |
| COPY HILL              |    | CLASS III    |
| DRAPERS LANE           |    | UNCLASSIFIED |
| HAVERHILL BYPASS       |    | A ROAD       |
| HAVERHILL ROAD         |    | CLASS III    |
| HELIONS BUMPSTEAD ROAD |    | CLASS III    |
| MILL ROAD              |    | CLASS III    |
| SAGES END ROAD         |    | UNCLASSIFIED |
| STEEPLE BUMPSTEAD ROAD |    | CLASS III    |
| WATER LANE             |    | CLASS III    |
| TOTAL                  | 11 |              |

List produced under section 36 of the Highways Act.

 DISTRICT NAME:
 BRAINTREE

 PARISH NAME:
 KELVEDON

**Essex** Highways

Information Correct at : 01-APR-2025

LOCATION

STATUS

| ARGYLE COURT                | PRIVATE ROAD   |
|-----------------------------|----------------|
| AVOCET CLOSE                | UNCLASSIFIED   |
| BELLINGHAM PLACE            | UNCLASSIFIED   |
| BITTERN CLOSE               | UNCLASSIFIED   |
| BROCKWELL LANE              | PRIVATE ROAD   |
|                             | UNCLASSIFIED   |
| CHURCH ROAD                 | UNCLASSIFIED   |
| CHURCH STREET               | CLASS III      |
| COGGESHALL ROAD             | B ROAD         |
| CRANES LANE                 | A ROAD         |
| CRANES LANE                 | UNCLASSIFIED   |
| CROFT ROAD                  | UNCLASSIFIED   |
|                             | UNCLASSIFIED   |
| CUTLEY'S WOOD ROAD          | UNCLASSIFIED   |
| DOCWRA ROAD                 | UNCLASSIFIED   |
| DOUGHTON ROAD               | PRIVATE ROAD   |
|                             |                |
| DOUGHTON ROAD               |                |
| DOWCHES DRIVE               | PRIVATE ROAD   |
| DOWCHES GARDENS             | UNCLASSIFIED   |
|                             | UNCLASSIFIED   |
| EASTERFORD ROAD             | UNCLASSIFIED   |
| FEERING HILL                | B ROAD         |
| FULLERS CLOSE               | UNCLASSIFIED   |
| GADWALL REACH               | UNCLASSIFIED   |
| GARRARD WAY                 | PRIVATE ROAD   |
| GLEBE ROAD                  | UNCLASSIFIED   |
| GODWIT COURT                | UNCLASSIFIED   |
| GREYS PADDOCK               | PRIVATE ROAD   |
| HERON ROAD                  | UNCLASSIFIED   |
| HIGH STREET                 | B ROAD         |
| HIGHFIELDS LANE             | UNCLASSIFIED   |
| HOLE FARM ROAD              | FOOTPATH       |
| HOLLOW ROAD                 | CLASS III      |
| KELVEDON BYPASS             | A ROAD         |
| KINGFISHER WAY              | UNCLASSIFIED   |
| KINGS MEADOW COURT          | PRIVATE ROAD   |
| LAPWING DRIVE               | UNCLASSIFIED   |
| LONDON ROAD                 | B ROAD         |
| MALDON ROAD                 | CLASS III      |
| MALLARD CLOSE               | UNCLASSIFIED   |
| NEW ROAD                    | UNCLASSIFIED   |
| NORTHBOUND SLIP TO KELVEDON | A ROAD         |
| OBSERVER WAY                | UNCLASSIFIED   |
| ORCHARD ROAD                | PRIVATE STREET |
| PANTLING'S LANE             | UNCLASSIFIED   |
| PARKGATE ROAD               | CLASS III      |
|                             |                |

List produced under section 36 of the Highways Act.

DISTRICT NAME: BRAINTREE

PARISH NAME: KELVEDON ROAD NAME


Information Correct at: 01-APR-2025

LOCATION

Page 62

| RATCLIFF COURT                | PRIVATE ROAD   |
|-------------------------------|----------------|
| RIVERSIDE WAY                 | UNCLASSIFIED   |
| ROLLEY LANE                   | UNCLASSIFIED   |
| ROMAN ROAD                    | A ROAD         |
| ROWE CLOSE                    | PRIVATE ROAD   |
| SEABROOK ROAD                 | PRIVATE ROAD   |
| SHELLEY CLOSE                 | PRIVATE ROAD   |
| SNIVELLER'S LANE              | UNCLASSIFIED   |
| SOUTHBOUND SLIP FROM KELVEDON | B ROAD         |
| SOUTHBOUND SLIP FROM KELVEDON | A ROAD         |
| SPURGEON PLACE                | UNCLASSIFIED   |
| ST MARY'S ROAD                | UNCLASSIFIED   |
| STATION ROAD                  | B ROAD         |
| SWAN STREET                   | UNCLASSIFIED   |
| TEAL WAY                      | UNCLASSIFIED   |
| TERN CLOSE                    | UNCLASSIFIED   |
| THE CHASE                     | PRIVATE STREET |
| THE CLOISTERS                 | UNCLASSIFIED   |
| THE SUN CUT                   | UNCLASSIFIED   |
| THORNE ROAD                   | UNCLASSIFIED   |
| TREWS GARDENS                 | UNCLASSIFIED   |
| WAGTAIL PLACE                 | UNCLASSIFIED   |
| WIDGEON PLACE                 | UNCLASSIFIED   |
| TOTAL                         | 69             |





DISTRICT NAME: BRAINTREE

ROAD NAME PARISH NAME: LAMARSH

**Essex** Highways

Page 63

Information Correct at: 01-APR-2025

LOCATION

| ALPHAMSTONE ROAD  |    | UNCLASSIFIED |
|-------------------|----|--------------|
| BELL HILL         |    | CLASS III    |
| BURES ROAD        |    | CLASS III    |
| HENNY BACK ROAD   |    | UNCLASSIFIED |
| HENNY ROAD        |    | CLASS III    |
| HORNES GREEN ROAD |    | UNCLASSIFIED |
| LAMARSH HILL      |    | CLASS III    |
| LAMARSH ROAD      |    | UNCLASSIFIED |
| MOAT LANE         |    | UNCLASSIFIED |
| SPRINGETT'S HILL  |    | CLASS III    |
| TWINSTEAD ROAD    |    | UNCLASSIFIED |
| TOTAL             | 11 |              |

| Highways and Transportation Department<br>List produced under section 36 of the Highways Act.<br>DISTRICT NAME: <u>BRAINTREE</u> | Essex<br>Highwa<br>Information Correct at : 0 |              |
|--|---|--------------|
| ROAD NAME PARISH NAME: <u>LISTON</u>   | LOCATION                                      | STATUS       |
| LISTON LANE  |   | UNCLASSIFIED |
| LISTON ROAD  |   | UNCLASSIFIED |
| SUDBURY ROAD   |   | UNCLASSIFIED |
| TOTAL  | 3   |              |

| Highways and Transportation Department<br>List produced under section 36 of the Highways Act.<br>DISTRICT NAME: <u>BRAINTREE</u> | Essex<br>Highways |              |  |
|--|-------------------|--------------|--|
|  |                   | STATUS       |  |
| AMOS HILL  |                   | UNCLASSIFIED |  |
| LODGE FARM LANE  |                   | UNCLASSIFIED |  |
| RYES LANE  |                   | UNCLASSIFIED |  |
| WATERY LANE  |                   | UNCLASSIFIED |  |
| TOTAL  | 4                 |              |  |

List produced under section 36 of the Highways Act.

DISTRICT NAME: BRAINTREE

ROAD NAME

PARISH NAME: LITTLE MAPLESTEAD



Information Correct at: 01-APR-2025

LOCATION

| BENNETTS ROAD        |    | UNCLASSIFIED |
|----------------------|----|--------------|
| COCK ROAD            |    | UNCLASSIFIED |
| COLLINS ROAD         |    | UNCLASSIFIED |
| DEANS HALL LANE      |    | UNCLASSIFIED |
| DEANS HALL ROAD      |    | CLASS III    |
| GESTINGTHORPE ROAD   |    | CLASS III    |
| LITTLE LODGE ROAD    |    | UNCLASSIFIED |
| MAPLESTEAD HALL ROAD |    | CLASS III    |
| MAPLESTEAD ROAD      |    | CLASS III    |
| MILL LANE            |    | UNCLASSIFIED |
| OAK ROAD             |    | CLASS III    |
| PARKS FARM LANE      |    | UNCLASSIFIED |
| SCHOOL ROAD          |    | CLASS III    |
| STANLEY HALL ROAD    |    | UNCLASSIFIED |
| STONEYLANDS ROAD     |    | UNCLASSIFIED |
| SUDBURY ROAD         |    | A ROAD       |
| TOTAL                | 16 |              |

List produced under section 36 of the Highways Act.

DISTRICT NAME: BRAINTREE

ROAD NAME PARISH NAME: LITTLE YELDHAM



Information Correct at: 01-APR-2025

LOCATION

| BELCHAMP ROAD       | CLASS I     |
|---------------------|-------------|
| CHURCH GREEN        | UNCLASSIFIE |
| LITTLE YELDHAM ROAD | CLASS       |
| MASHEY ROAD         | UNCLASSIFIE |
| NORTH END ROAD      | CLASSI      |
| SCHOOL ROAD         | CLASSI      |
| UPPER HALL ROAD     | UNCLASSIFIE |
| TOTAL               | 7           |

| Highways and Transportation Department<br>List produced under section 36 of the Highways Act. | <b>Essex</b><br>Highwa               | Page 68      |  |
|---|--------------------------------------|--------------|--|
| DISTRICT NAME: <u>BRAINTREE</u>   | Information Correct at : 01-APR-2025 |              |  |
|   | LOCATION                             | STATUS       |  |
| BREAKMOOR HILL  |                                      | UNCLASSIFIED |  |
| MIDDLETON ROAD  |                                      | CLASS III    |  |
| RECTORY ROAD  |                                      | UNCLASSIFIED |  |
| SHEEPCOTE FARM LANE   |                                      | UNCLASSIFIED |  |
| THE STREET  |                                      | UNCLASSIFIED |  |
| TOTAL   | 5                                    |              |  |

List produced under section 36 of the Highways Act.

#### DISTRICT NAME: BRAINTREE


**Essex** Highways Page 69

PARISH NAME: OVINGTON ROAD NAME

Information Correct at: 01-APR-2025 STATUS

LOCATION

| ASHEN ROAD      | OVINGTON GRANGE | UNCLASSIFIED |
|-----------------|-----------------|--------------|
| BAKERS ROAD     |                 | UNCLASSIFIED |
| BRADLEY HILL    |                 | CLASS III    |
| CLARE ROAD      |                 | CLASS III    |
| OVINGTON ROAD   |                 | CLASS III    |
| UPPER FARM ROAD |                 | UNCLASSIFIED |
| TOTAL           | 6               |              |



DISTRICT NAME: BRAINTREE

ROAD NAME PARISH NAME: PANFIELD

Essex Highways

Information Correct at : 01-APR-2025

LOCATION

| BELL LANE                  |    | UNCLASSIFIED |
|----------------------------|----|--------------|
| CHURCH END                 |    | CLASS III    |
| HALL ROAD                  |    | UNCLASSIFIED |
| KETLEYS VIEW               |    | UNCLASSIFIED |
| KYNASTON ROAD              |    | CLASS III    |
| KYNASTON ROAD SERVICE ROAD |    | PRIVATE ROAD |
| MEADOW CLOSE               |    | UNCLASSIFIED |
| QUEENS GARDENS             |    | UNCLASSIFIED |
| SHALFORD ROAD              |    | CLASS III    |
| ST MARY'S CLOSE            |    | UNCLASSIFIED |
| THISTLEDOWN                |    | UNCLASSIFIED |
| TOTAL                      | 11 |              |

List produced under section 36 of the Highways Act.

DISTRICT NAME: BRAINTREE

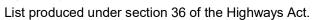
ROAD NAME PARISH NAME: <u>PEBMARSH</u>



Information Correct at: 01-APR-2025

LOCATION

| CATLEY CROSS      | CLASS III    |
|-------------------|--------------|
| CLAY HILLS        | CLASS III    |
| COLLINS ROAD      | UNCLASSIFIED |
| CRICKS ROAD       | CLASS III    |
| CROSS END ROAD    | UNCLASSIFIED |
| DAGWORTH ROAD     | CLASS III    |
| GARLANDS LANE     | UNCLASSIFIED |
| HAMSTERS CLOSE    | UNCLASSIFIED |
| KINGS MEAD        | UNCLASSIFIED |
| MAPLESTEAD ROAD   | CLASS III    |
| MILL LANE         | UNCLASSIFIED |
| OAK ROAD          | UNCLASSIFIED |
| PEBMARSH ROAD     | CLASS III    |
| STANLEY HALL ROAD | UNCLASSIFIED |
| THE STREET        | CLASS III    |
| TWINSTEAD ROAD    | UNCLASSIFIED |
| WATER LANE        | UNCLASSIFIED |
| TOTAL             | 17           |



DISTRICT NAME: BRAINTREE

ROAD NAME PARISH NAME: <u>PENTLOW</u>

Essex Highways

Information Correct at: 01-APR-2025

LOCATION

| BOWER HALL LANE | UNCLASS   | IFIED   |
|-----------------|-----------|---------|
| BUNTINGS LANE   | UNCLASS   | IFIED   |
| CHURCH STREET   | CLA       | ASS III |
| HOE LANE        | UNCLASS   | IFIED   |
| PENTLOW HILL    | CLA       | SS III  |
| PENTLOW LANE    | CLA       | SS III  |
| PENTLOW RIDGE   | PRIVATE F | ROAD    |
| PINKUAH LANE    | UNCLASS   | IFIED   |
| RIVER ROAD      | UNCLASS   | IFIED   |
| SCHOOL ROAD     | UNCLASS   | IFIED   |
| TOTAL           | 10        |         |

List produced under section 36 of the Highways Act.

DISTRICT NAME: BRAINTREE

ROAD NAME PARISH NAME: RAYNE

IE: RAYNE



Essex

LOCATION

STATUS

UNCLASSIFIED

UNCLASSIFIED

CLASS III

BARRACK YARD UNCLASSIFIED **BLYTHS WAY** UNCLASSIFIED **BRUNWIN ROAD** UNCLASSIFIED CAPEL CLOSE UNCLASSIFIED CAPEL ROAD UNCLASSIFIED DRAPERS CHASE UNCLASSIFIED DUNMOW ROAD A ROAD DUNMOW ROAD CLASS III ELM WALK UNCLASSIFIED ELM WALK PRIVATE ROAD FAIRY HALL LANE UNCLASSIFIED FOUNDRY WAY UNCLASSIFIED GATEWOODS LANE UNCLASSIFIED GORE LANE PRIVATE STREET GORE LANE UNCLASSIFIED GORE ROAD CLASS III **GRANARY HALT** UNCLASSIFIED HANCE LANE UNCLASSIFIED KIDDER ROAD UNCLASSIFIED LEYFIELDS UNCLASSIFIED LEYSIDE UNCLASSIFIED MAKEMORES UNCLASSIFIED MEDLEY ROAD UNCLASSIFIED MILL LANE UNCLASSIFIED MOUNTS FARM ROAD UNCLASSIFIED NEW ROAD CLASS III OLD CHALLIS RISE UNCLASSIFIED PHILIPS CLOSE UNCLASSIFIED PHILIPS ROAD UNCI ASSIFIED PICCOTTS LANE UNCLASSIFIED PODS LANE UNCLASSIFIED PUMP LANE UNCLASSIFIED QUEENBOROUGH LANE CLASS III RAYNE BYPASS A ROAD RAYNE ROAD CLASS III SCHOOL LANE CLASS III SCHOOL ROAD UNCLASSIFIED SCHOOL ROAD CLASS III SHALFORD ROAD UNCLASSIFIED SMITHS FIELD UNCLASSIFIED STATION ROAD UNCLASSIFIED SYMMONS CLOSE UNCLASSIFIED THE MALTINGS UNCLASSIFIED

THE RUSKINS

VAUGHAN CLOSE

Page 73

List produced under section 36 of the Highways Act.

#### DISTRICT NAME: BRAINTREE

PARISH NAME: RAYNE

ROAD NAME

**Essex** Highways Page 74 Information Correct at: 01-APR-2025 STATUS


LOCATION

PRIVATE ROAD

WARNER CLOSE

TOTAL

47



DISTRICT NAME: BRAINTREE

ROAD NAME PARISH NAME:

PARISH NAME: <u>RIDGEWELL</u>



Information Correct at: 01-APR-2025

LOCATION

| AIRFIELD ROAD       | UNCLASSIFIED |
|---------------------|--------------|
| ASHEN ROAD          | CLASS III    |
| BIRDBROOK ROAD      | UNCLASSIFIED |
| CHAPEL ROAD         | A ROAD       |
| CHURCH LANE         | UNCLASSIFIED |
| CHURCH LANE         | PRIVATE ROAD |
| COLNE SPRINGS       | UNCLASSIFIED |
| DRURY LANE          | CLASS III    |
| HALL LANE           | UNCLASSIFIED |
| MEADOWEND           | UNCLASSIFIED |
| MILL ROAD           | A ROAD       |
| MOAT FARM           | UNCLASSIFIED |
| ORCHARD CLOSE       | UNCLASSIFIED |
| RIDGEWELL ROAD      | A ROAD       |
| SPARKS LANE         | UNCLASSIFIED |
| STAMBOURNE ROAD     | CLASS III    |
| THE CAUSEWAY        | A ROAD       |
| THE GREEN           | UNCLASSIFIED |
| THE REEDS           | PRIVATE ROAD |
| THREE CHIMNEYS LANE | UNCLASSIFIED |
| TILBURY ROAD        | UNCLASSIFIED |
| TOTAL               | 21           |

List produced under section 36 of the Highways Act.

DISTRICT NAME: BRAINTREE

ROAD NAME PARISH NAM

PARISH NAME: RIVENHALL



Information Correct at: 01-APR-2025

LOCATION

| BEECH ROAD                         |           | UNCLASSIFIED   |
|------------------------------------|-----------|----------------|
| BLANCHEFORT GARDENS                |           | PRIVATE STREET |
| BRAXTED ROAD                       |           | CLASS III      |
| CHURCH ROAD                        |           | CLASS III      |
| COLEMANS BRIDGE                    |           | B ROAD         |
| FOXDEN                             |           | UNCLASSIFIED   |
| FOXMEAD                            |           | UNCLASSIFIED   |
| HAWKINS CLOSE                      |           | PRIVATE STREET |
| HENRY DIXON ROAD                   |           | CLASS III      |
| HORSESHOE DRIVE                    |           | PRIVATE STREET |
| LITTLE BRAXTED LANE                |           | UNCLASSIFIED   |
| LONDON ROAD                        | RIVENHALL | A ROAD         |
| LONDON ROAD                        |           | UNCLASSIFIED   |
| OAK ROAD                           |           | CLASS III      |
| OAK ROAD                           |           | UNCLASSIFIED   |
| PARK ROAD                          |           | CLASS III      |
| RECTORY LANE                       |           | UNCLASSIFIED   |
| RICKSTONES ROAD                    |           | CLASS III      |
| SOUTHBOUND SLIP FROM WITHAM TO A12 |           | B ROAD         |
| ST MARY'S ROAD                     |           | UNCLASSIFIED   |
| THE DRIVE                          |           | PRIVATE ROAD   |
| THE DRIVE                          |           | UNCLASSIFIED   |
| TUSSER CLOSE                       |           | UNCLASSIFIED   |
| WESTBOUND SLIP FROM A12 TO WITHAM  |           | B ROAD         |
| WITHAM BYPASS                      |           | A ROAD         |
| TOTAL                              | 25        |                |

List produced under section 36 of the Highways Act.

DISTRICT NAME: BRAINTREE

ROAD NAME PARISH I

PARISH NAME: SHALFORD



Information Correct at: 01-APR-2025

LOCATION

| BARRYFIELDS         | UNCLASSIFIED |
|---------------------|--------------|
| BOARDED BARNS ROAD  | UNCLASSIFIED |
| BRAINTREE ROAD      | B ROAD       |
| CLIFF CRESCENT      | PRIVATE ROAD |
| CLIFFIELD           | UNCLASSIFIED |
| CODHAMS LANE        | UNCLASSIFIED |
| CORKERS CUT         | UNCLASSIFIED |
| GARRETTS LANE       | UNCLASSIFIED |
| HULLS LANE          | UNCLASSIFIED |
| IRON BRIDGE LANE    | UNCLASSIFIED |
| JASPERS GREEN       | CLASS III    |
| LONES HOLE LANE     | UNCLASSIFIED |
| NICHOLS FARM ROAD   | UNCLASSIFIED |
| REDFANTS FARM ROAD  | UNCLASSIFIED |
| RINGERS LANE        | UNCLASSIFIED |
| SHALFORD GREEN ROAD | CLASS III    |
| SHALFORD ROAD       | CLASS III    |
| THE STREET          | B ROAD       |
| WATER HALL LANE     | UNCLASSIFIED |
| WATER LANE          | UNCLASSIFIED |
| TOTAL               | 20           |

List produced under section 36 of the Highways Act.

DISTRICT NAME: BRAINTREE

ROAD NAME

PARISH NAME: SIBLE HEDINGHAM

**Essex** Highways

LOCATION

| ABBEY MEADOW        | UNCLASSIFIED   |
|---------------------|----------------|
| ALDERFORD FARM ROAD | UNCLASSIFIED   |
| ALDERFORD STREET    | UNCLASSIFIED   |
| ALEXANDRA ROAD      | UNCLASSIFIED   |
| ALMSHOUSE GREEN     | CLASS III      |
| BAR HALL ROAD       | CLASS III      |
| BEECH GROVE         | UNCLASSIFIED   |
| BEWICK COURT        | UNCLASSIFIED   |
| BLACKMORE END ROAD  | CLASS III      |
| BLOIS HALL ROAD     | UNCLASSIFIED   |
| BLOOMS FARM LANE    | UNCLASSIFIED   |
| BRAINTREE ROAD      | A ROAD         |
| BROOK MEADOW        | UNCLASSIFIED   |
| BROOK TERRACE       | PRIVATE ROAD   |
| CAMBRIDGE AVENUE    | PRIVATE ROAD   |
| CARTERS ROAD        | UNCLASSIFIED   |
| CASTLE MEADOW       | UNCLASSIFIED   |
| CHRISTMAS FIELD     | UNCLASSIFIED   |
| CHRISTMAS FIELD     | PRIVATE ROAD   |
| CHURCH STREET       | UNCLASSIFIED   |
| COBBS FENN ROAD     | UNCLASSIFIED   |
| COLNE ROAD          | UNCLASSIFIED   |
| CYGNET COURT        | PRIVATE ROAD   |
| DELVIN END ROAD     | CLASS III      |
| ELM CLOSE           | UNCLASSIFIED   |
| EVERITT WAY         | PRIVATE ROAD   |
| FORREY GREEN        | UNCLASSIFIED   |
| FRIARS CLOSE        | UNCLASSIFIED   |
| GIBSON ROAD         | PRIVATE STREET |
| GRAVES HALL ROAD    | UNCLASSIFIED   |
| GRAYSMEAD           | UNCLASSIFIED   |
| HALSTEAD ROAD       | A ROAD         |
| HARROW CROSS ROAD   | UNCLASSIFIED   |
| HAWKWOOD ROAD       | UNCLASSIFIED   |
| HAWTHORNS           | UNCLASSIFIED   |
| HIGH STREET GREEN   | CLASS III      |
| HILLS ROAD          | PRIVATE ROAD   |
| HILTON WAY          | UNCLASSIFIED   |
| HORN HILL           | UNCLASSIFIED   |
| HULLS ROAD          | UNCLASSIFIED   |
| INNHAM HILL         | UNCLASSIFIED   |
| JUBILEE COURT       | UNCLASSIFIED   |
| LAMB LANE           | UNCLASSIFIED   |
| LISTONHALL CHASE    | UNCLASSIFIED   |
| MORRIS GREEN ROAD   | CLASS III      |
| OAK WALK            | UNCLASSIFIED   |
|                     |                |



List produced under section 36 of the Highways Act.

DISTRICT NAME: BRAINTREE

ROAD NAME PARISH NAME:

PARISH NAME: <u>SIBLE HEDINGHAM</u>



Information Correct at: 01-APR-2025

LOCATION

| OXFORD MEADOW     | UNCLASSIFIED |
|-------------------|--------------|
| PARKFIELDS        | UNCLASSIFIED |
| POTTER STREET     | A ROAD       |
| PRAYORS FARM ROAD | CLASS III    |
| QUEEN STREET      | A ROAD       |
| RECREATION ROAD   | UNCLASSIFIED |
| RECTORY MEADOW    | PRIVATE ROAD |
| RECTORY ROAD      | CLASS III    |
| RIPPERS COURT     | PRIVATE ROAD |
| RIVERSIDE WAY     | UNCLASSIFIED |
| ROOKWOODS ROAD    | UNCLASSIFIED |
| SCHOOL ROAD       | UNCLASSIFIED |
| SOUTHEY GREEN     | UNCLASSIFIED |
| SPARROW CLOSE     | UNCLASSIFIED |
| SPRING WAY        | UNCLASSIFIED |
| SPURGEON CLOSE    | UNCLASSIFIED |
| ST PETERS VIEW    | UNCLASSIFIED |
| STARLINGS HILL    | UNCLASSIFIED |
| STATION ROAD      | CLASS III    |
| SUGAR LANE        | UNCLASSIFIED |
| SUMMERFIELDS      | UNCLASSIFIED |
| SWAN CHASE        | UNCLASSIFIED |
| SWAN STREET       | A ROAD       |
| TATTERSALLS LANE  | UNCLASSIFIED |
| TOPPESFIELD ROAD  | CLASS III    |
| WARBURTON AVENUE  | UNCLASSIFIED |
| WEBSTER CLOSE     | UNCLASSIFIED |
| WETHERSFIELD ROAD | CLASS III    |
| WILLOW DENE       | UNCLASSIFIED |
| YELDHAM ROAD      | A ROAD       |
| TOTAL             | 76           |

List produced under section 36 of the Highways Act.

DISTRICT NAME: BRAINTREE PARISH NAME: SILVER END

ROAD NAME

**Essex** Highways

Information Correct at : 01-APR-2025

LOCATION

STATUS

Page 80

| ABRAHAM DRIVE      | UNCLASSIFIED   |
|--------------------|----------------|
| BOARS TYE ROAD     | CLASS III      |
| BOWERS CLOSE       | UNCLASSIFIED   |
| BRISTOL COURT      | UNCLASSIFIED   |
| BROADWAY           | UNCLASSIFIED   |
| BROADWAY COURT     | UNCLASSIFIED   |
| BROOMFIELD         | UNCLASSIFIED   |
| BUTCHER WAY        | PRIVATE ROAD   |
|                    | PRIVATE STREET |
|                    | PRIVATE STREET |
| CRITTALL CLOSE     | UNCLASSIFIED   |
| DANIEL WAY         | UNCLASSIFIED   |
|                    | PRIVATE STREET |
|                    |                |
|                    | PRIVATE ROAD   |
|                    | PRIVATE ROAD   |
|                    | PRIVATE ROAD   |
| FRANCIS COURT      | UNCLASSIFIED   |
| FRANCIS WAY        | UNCLASSIFIED   |
| GROOMS LANE        | UNCLASSIFIED   |
| JEWITT WAY         | PRIVATE ROAD   |
| JOSEPH GARDENS     | UNCLASSIFIED   |
| KERLOGUE CLOSE     | PRIVATE ROAD   |
|                    | UNCLASSIFIED   |
| MAGDALENE CRESCENT | UNCLASSIFIED   |
| MANORS WAY         | UNCLASSIFIED   |
| MASTERS GARDENS    | PRIVATE ROAD   |
| PARKGATE ROAD      | CLASS III      |
| QUANTRILL GROVE    | PRIVATE ROAD   |
| RACHAEL GARDENS    | UNCLASSIFIED   |
| RADLEY AVENUE      | PRIVATE ROAD   |
| RAVEN GARDENS      | PRIVATE ROAD   |
| REBECCA GARDENS    | UNCLASSIFIED   |
| RUNNACLES STREET   | UNCLASSIFIED   |
| SCHOOL ROAD        | UNCLASSIFIED   |
| SHEEPCOTES LANE    | UNCLASSIFIED   |
| SILVER STREET      | UNCLASSIFIED   |
| STRETFORD COURT    | UNCLASSIFIED   |
| TABNER CRESCENT    | PRIVATE ROAD   |
| TEMPLE LANE        | CLASS III      |
| THE GOSLINGS       | UNCLASSIFIED   |
| VALENTINE WAY      | UNCLASSIFIED   |
| WALTER WAY         | UNCLASSIFIED   |
| WEAVERSFIELD       | UNCLASSIFIED   |
| WESTERN CLOSE      | UNCLASSIFIED   |
| WESTERN LANE       | UNCLASSIFIED   |
| WESTERN ROAD       | CLASS III      |
|                    |                |

| Highways and Transportation Department<br>List produced under section 36 of the Highways Act.<br>DISTRICT NAME: <u>BRAINTREE</u> |    | Essex<br>Highways<br>Information Correct at : 01-APR-2 | Page 81      |  |
|--|----|--|--------------|--|
| ROAD NAME PARISH NAME: <u>SILVER END</u>   |    | LOCATION   | STATUS       |  |
| WOOD GROVE   |    |  | UNCLASSIFIED |  |
| WYLDS CLOSE  |    |  | PRIVATE ROAD |  |
| TOTAL  | 48 |  |              |  |

List produced under section 36 of the Highways Act.

DISTRICT NAME: BRAINTREE

ROAD NAME PARISH NAME: <u>STAMBOURNE</u>



Information Correct at: 01-APR-2025

LOCATION

| BIRDBROOK ROAD        |   | CLASS III   |
|-----------------------|---|-------------|
| CHAPEL END WAY        |   | CLASS III   |
| CHURCH ROAD           |   | CLASS III   |
| CORNISH HALL END ROAD |   | CLASS III   |
| FINCHINGFIELD ROAD    |   | CLASS III   |
| GRANGE LANE           | U | NCLASSIFIED |
| GREAT YELDHAM ROAD    |   | CLASS III   |
| MILL ROAD             |   | CLASS III   |
| WESLEY END ROAD       |   | CLASS III   |
| TOTAL                 | 9 |             |

List produced under section 36 of the Highways Act.

DISTRICT NAME: BRAINTREE

ROAD NAME

PARISH NAME: <u>STEEPLE BUMPSTEAD</u>



LOCATION

STATUS

Page 83

| ANN COLES CLOSE       | UNCLASSIFIED |
|-----------------------|--------------|
| BARKER CLOSE          | UNCLASSIFIED |
| BLOIS ROAD            | B ROAD       |
| BORRADALE COURT       | UNCLASSIFIED |
| BOWER HALL DRIVE      | UNCLASSIFIED |
| CHAPEL STREET         | B ROAD       |
| CHURCH STREET         | CLASS III    |
| CHURCHFIELDS DRIVE    | UNCLASSIFIED |
| CLAYWALL BRIDGE ROAD  | PRIVATE ROAD |
| EDITH CAVELL WAY      | UNCLASSIFIED |
| EGGSHELL LANE         | UNCLASSIFIED |
| FINCHINGFIELD ROAD    | B ROAD       |
| FREEZES BARNS         | UNCLASSIFIED |
| GEORGE GENT CLOSE     | UNCLASSIFIED |
| HAVERHILL ROAD        | B ROAD       |
| HELIONS ROAD          | CLASS III    |
| HEMPSTEAD ROAD        | B ROAD       |
| HERKSTEAD LANE        | UNCLASSIFIED |
| HILL LANE             | UNCLASSIFIED |
| HOME CLOSE            | UNCLASSIFIED |
| JOHN TIBAULD COURT    | UNCLASSIFIED |
| LION MEADOW           | UNCLASSIFIED |
| MALTINGS HOUSE ROAD   | UNCLASSIFIED |
| MILL CHASE            | UNCLASSIFIED |
| NORTH CRESCENT        | PRIVATE ROAD |
| NORTH CRESCENT        | UNCLASSIFIED |
| NORTH STREET          | B ROAD       |
| QUEEN EDITH DRIVE     | UNCLASSIFIED |
| ROBERT SUCKLING COURT | PRIVATE ROAD |
| ROWLEY HILL           | A ROAD       |
| ST MARYS WALK         | UNCLASSIFIED |
| SUCKLINGS YARD        | UNCLASSIFIED |
| THE CHASE             | PRIVATE ROAD |
| THE ENDWAY            | UNCLASSIFIED |
| WALTONS               | PRIVATE ROAD |
| WALTONS               | UNCLASSIFIED |
| WATER LANE            | B ROAD       |
| WHITEHOUSE FARM LINK  | UNCLASSIFIED |
| WOOLNOUGH CLOSE       | UNCLASSIFIED |
| YEWTREE FARM ROAD     | UNCLASSIFIED |
| ΤΟΤΑΙ 40              |              |

TOTAL

List produced under section 36 of the Highways Act.

DISTRICT NAME: BRAINTREE

ROAD NAME


PARISH NAME: <u>STISTED</u>



Information Correct at: 01-APR-2025

LOCATION

| BACK LANE             | CLASS III    |
|-----------------------|--------------|
| BACK LANE             | UNCLASSIFIED |
| BOULTWOOD FARM ROAD   | CLASS III    |
| BRAINTREE BYPASS      | A ROAD       |
| BROOK FARM ROAD       | CLASS III    |
| CHURCH FARM LANE      | UNCLASSIFIED |
| COGGESHALL ROAD       | A ROAD       |
| GOWERS FARM ROAD      | CLASS III    |
| KENTISH FARM ROAD     | CLASS III    |
| KERAMI LANE           | UNCLASSIFIED |
| KINGS LANE            | CLASS III    |
| LAMBERTS LANE         | UNCLASSIFIED |
| LORDSLAND LANE        | UNCLASSIFIED |
| MADGEMENTS ROAD       | UNCLASSIFIED |
| MILLES LANE           | UNCLASSIFIED |
| MOAT FARM ROAD        | UNCLASSIFIED |
| RAYNE HATCH LANE      | UNCLASSIFIED |
| RAYNE HATCH WOOD ROAD | CLASS III    |
| RECTORY ROAD          | CLASS III    |
| SARCEL                | UNCLASSIFIED |
| THE STREET            | CLASS III    |
| WATER LANE            | CLASS III    |
| WHITE HOUSE ROAD      | CLASS III    |
| WOODHOUSE FARM ROAD   | UNCLASSIFIED |
| WOOLMER GREEN ROAD    | CLASS III    |
| TOTAL                 | 25           |



DISTRICT NAME: BRAINTREE

ROAD NAME PARISH NAME: <u>STURMER</u>



Information Correct at: 01-APR-2025

LOCATION

| ABBOTTS COURT             |    | UNCLASSIFIED |
|---------------------------|----|--------------|
| AINS FORD ROAD            |    | UNCLASSIFIED |
| BUMPSTEAD ROAD            |    | B ROAD       |
| BUMPSTEAD ROAD ROUNDABOUT |    | A ROAD       |
| COUPALS ROAD              |    | CLASS III    |
| CRUNCH CROFT              |    | UNCLASSIFIED |
| DILLESTONE COURT          |    | UNCLASSIFIED |
| ELM COURT                 |    | UNCLASSIFIED |
| HAVERHILL BYPASS          |    | A ROAD       |
| HICKS WAY                 |    | UNCLASSIFIED |
| HILL LANE                 |    | UNCLASSIFIED |
| LINNETTS LANE             |    | UNCLASSIFIED |
| POPES COURT               |    | UNCLASSIFIED |
| ROWLEY HILL               |    | A ROAD       |
| ROWLEY HILL ROUNDABOUT    |    | A ROAD       |
| WALTONS                   |    | UNCLASSIFIED |
| WATER LANE                |    | B ROAD       |
| WOODS CLOSE               |    | UNCLASSIFIED |
| TOTAL                     | 18 |              |

List produced under section 36 of the Highways Act.

DISTRICT NAME: BRAINTREE

ROAD NAME PARISH NAME: <u>TERLING</u>

AME: TEDLINC



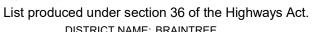
Information Correct at: 01-APR-2025

LOCATION

STATUS

Page 86

| BRAINTREE ROAD      |    | CLASS III    |
|---------------------|----|--------------|
| CHURCH ROAD         |    | CLASS III    |
| CROW POND ROAD      |    | CLASS III    |
| DOMS LANE           |    | UNCLASSIFIED |
| FAIRSTEAD HALL ROAD |    | UNCLASSIFIED |
| FAIRSTEAD ROAD      |    | CLASS III    |
| GAMBLES GREEN LANE  |    | UNCLASSIFIED |
| HATFIELD ROAD       |    | CLASS III    |
| HULL LANE           |    | UNCLASSIFIED |
| MILL LANE           |    | UNCLASSIFIED |
| NEW ROAD            |    | CLASS III    |
| NOAKES FARM ROAD    |    | UNCLASSIFIED |
| NORMAN HILL         |    | UNCLASSIFIED |
| OAKFIELD LANE       |    | PRIVATE ROAD |
| OWLS HILL           |    | CLASS III    |
| RIDLEY HALL LANE    |    | UNCLASSIFIED |
| ROLLS FARM LANE     |    | UNCLASSIFIED |
| SPARROWS FARM LANE  |    | UNCLASSIFIED |
| TERLING HALL ROAD   |    | CLASS III    |
| THE STREET          |    | UNCLASSIFIED |
| WALTHAM ROAD        |    | UNCLASSIFIED |
| WATHOBBS FARM ROAD  |    | UNCLASSIFIED |
| WITHAM ROAD         |    | CLASS III    |
| TOTAL               | 23 |              |



DISTRICT NAME: BRAINTREE

PARISH NAME: TILBURY JUXTA CLARE ROAD NAME



Information Correct at: 01-APR-2025

LOCATION

| AIRFIELD LANE             |   | UNCLASSIFIED |
|---------------------------|---|--------------|
| AIRFIELD ROAD             |   | UNCLASSIFIED |
| BELCHAMP ROAD             |   | CLASS III    |
| CLARE ROAD                |   | CLASS III    |
| OVINGTON ROAD             |   | CLASS III    |
| ST MARGARET'S CHURCH LANE |   | UNCLASSIFIED |
| TILBURY GREEN             |   | UNCLASSIFIED |
| TILBURY HALL CHASE        |   | UNCLASSIFIED |
| TILBURY HILL              |   | CLASS III    |
| TOTAL                     | 9 |              |

List produced under section 36 of the Highways Act.

DISTRICT NAME: BRAINTREE


ROAD NAME PARISH NAME: <u>TOPPESFIELD</u>



Information Correct at: 01-APR-2025

LOCATION

| CAMOISE CLOSE       | UNCLASSIFIED |
|---------------------|--------------|
| CHURCH LANE         | UNCLASSIFIED |
| GAINSFORD END ROAD  | CLASS II     |
| GAINSFORD HALL ROAD | UNCLASSIFIED |
| GREAT YELDHAM ROAD  | CLASS II     |
| HARROW HILL         | UNCLASSIFIED |
| LEWSEYS FARM ROAD   | UNCLASSIFIED |
| PARK LANE           | UNCLASSIFIED |
| QUYS FARM LANE      | UNCLASSIFIED |
| ROBINHOOD END       | CLASS II     |
| STAMBOURNE ROAD     | UNCLASSIFIED |
| STAMBOURNE ROAD     | CLASS II     |
| THE CAUSEWAY        | UNCLASSIFIED |
| THE STREET          | UNCLASSIFIED |
| THURSTONS FARM LANE | UNCLASSIFIED |
| TOPPESFIELD ROAD    | CLASS II     |
| WHITE HALL ROAD     | UNCLASSIFIED |
| TOTAL               | 17           |



DISTRICT NAME: BRAINTREE PARISH NAME: TWINSTEAD

ROAD NAME

Essex Highways

Information Correct at: 01-APR-2025

LOCATION

| CHURCH ROAD        |   | UNCLASSIFIED |
|--------------------|---|--------------|
| LORKIN'S LANE      |   | UNCLASSIFIED |
| LOSHOUSE FARM ROAD |   | UNCLASSIFIED |
| OLD ROAD           |   | UNCLASSIFIED |
| PEBMARSH ROAD      |   | UNCLASSIFIED |
| SUDBURY ROAD       |   | A ROAD       |
| THE GREEN          |   | UNCLASSIFIED |
| TOTAL              | 7 |              |

List produced under section 36 of the Highways Act.

DISTRICT NAME: BRAINTREE

ROAD NAME

PARISH NAME: WETHERSFIELD



Information Correct at: 01-APR-2025

LOCATION

| BAKERS CHASE         |       | UNCLASSIFIED |
|----------------------|-------|--------------|
| BEAZLEY END          |       | CLASS III    |
| BLACKMORE END ROAD   |       | CLASS III    |
| BRAINTREE ROAD       |       | B ROAD       |
| CODHAM MILL LANE     |       | UNCLASSIFIED |
| CODHAMS LANE         |       | UNCLASSIFIED |
| DOG CHASE            |       | UNCLASSIFIED |
| FAIRY FARM LANE      |       | UNCLASSIFIED |
| FINCHINGFIELD ROAD   |       | B ROAD       |
| GAINSFIELD FARM ROAD |       | UNCLASSIFIED |
| GRAY'S LANE          |       | UNCLASSIFIED |
| HEREWARD WAY         |       | UNCLASSIFIED |
| HIGH STREET          |       | CLASS III    |
| HIGH STREET          |       | B ROAD       |
| HUDSONS HILL         |       | CLASS III    |
| LONES HOLE LANE      |       | UNCLASSIFIED |
| LOWER GREEN ROAD     |       | UNCLASSIFIED |
| NEW BARNS LANE       |       | UNCLASSIFIED |
| OAK HILL             |       | UNCLASSIFIED |
| PARKHALL ROAD        |       | CLASS III    |
| READINGS LANE        |       | UNCLASSIFIED |
| SAFFRON CLOSE        |       | UNCLASSIFIED |
| SAFFRON GARDENS      |       | UNCLASSIFIED |
| SANDHILL LANE        |       | UNCLASSIFIED |
| SCHOOL GREEN ROAD    |       | CLASS III    |
| SCHOOL LANE          |       | UNCLASSIFIED |
| SHINBOROUGH LANE     |       | UNCLASSIFIED |
| SIBLE HEDINGHAM ROAD |       | CLASS III    |
| SILVER STREET        |       | B ROAD       |
| SUMMERS HALL ROAD    |       | CLASS III    |
| WATER HALL LANE      |       | UNCLASSIFIED |
| WAVERS FARM ROAD     |       | CLASS III    |
| WEST DRIVE           |       | UNCLASSIFIED |
| WHITE HALL ROAD      |       | UNCLASSIFIED |
| WIDLEYBROOK LANE     |       | UNCLASSIFIED |
|                      | TOTAL | 35           |

List produced under section 36 of the Highways Act.

DISTRICT NAME: BRAINTREE

ROAD NAME PARISH NAME: WHITE COLNE



Information Correct at: 01-APR-2025

LOCATION

| BOLEY ROAD          |    | UNCLASSIFIED |
|---------------------|----|--------------|
| BRAMBLES LANE       |    | UNCLASSIFIED |
| BROOKFIELD ROAD     |    | UNCLASSIFIED |
| BURES ROAD          |    | CLASS III    |
| CATLEY ROAD         |    | UNCLASSIFIED |
| CHASE WAY           |    | PRIVATE ROAD |
| COLCHESTER ROAD     |    | A ROAD       |
| COLNE PARK ROAD     |    | CLASS III    |
| COLNEFORD HILL      |    | A ROAD       |
| COUNTESS CROSS ROAD |    | UNCLASSIFIED |
| TYBURN HILL         |    | A ROAD       |
| TOTAL               | 11 |              |

List produced under section 36 of the Highways Act.

DISTRICT NAME: BRAINTREE

ROAD NAME PARISH NAME: WHITE NOTLEY



Information Correct at: 01-APR-2025

LOCATION

| CHURCH HILL     |   | CLASS III    |
|-----------------|---|--------------|
| GREEN LANE      |   | UNCLASSIFIED |
| HILL FARM ROAD  |   | UNCLASSIFIED |
| POLE LANE       |   | CLASS III    |
| STATION ROAD    |   | UNCLASSIFIED |
| THE STREET      |   | CLASS III    |
| VICARAGE AVENUE |   | UNCLASSIFIED |
| WITHAM ROAD     |   | CLASS III    |
| TOTAL           | 8 |              |

List produced under section 36 of the Highways Act.

DISTRICT NAME: BRAINTREE

ROAD NAME PARISH NAME: WICKHAM ST PAUL



Information Correct at: 01-APR-2025

LOCATION

| BROAD ROAD     | CLASS I     |
|----------------|-------------|
| CHURCH ROAD    | CLASSI      |
| HEDINGHAM ROAD | CLASS       |
| OLD ROAD       | UNCLASSIFIE |
| PARK ROAD      | CLASSI      |
| RECTORY LANE   | UNCLASSIFIE |
| SCHOOL ROAD    | UNCLASSIFIE |
| SHELLARDS LANE | UNCLASSIFIE |
| SUDBURY ROAD   | A ROA       |
| TOTAL          | 9           |

List produced under section 36 of the Highways Act.

DISTRICT NAME: BRAINTREE

ROAD NAME PARISH NAME: WITHAM





Information Correct at : 01-APR-2025

LOCATION

STATUS

Page 94

| ABERCORN WAY                 |         | UNCLASSIFIED |
|------------------------------|---------|--------------|
| ACACIA GARDENS               |         | UNCLASSIFIED |
| ALAN ROAD                    |         | UNCLASSIFIED |
| ALBERT ROAD                  |         | UNCLASSIFIED |
| ALDER WALK                   |         | UNCLASSIFIED |
| ALFREG ROAD                  |         | UNCLASSIFIED |
| ALLECTUS WAY                 |         | UNCLASSIFIED |
| ALUF CLOSE                   | REAR OF | UNCLASSIFIED |
| ARMIGER WAY                  |         | UNCLASSIFIED |
| ARMOND ROAD                  |         | UNCLASSIFIED |
| ASH FALL                     |         | UNCLASSIFIED |
| ASHBY ROAD                   |         | UNCLASSIFIED |
| ASHFIELDS                    |         | UNCLASSIFIED |
| ATLANTIC SQUARE              |         | PRIVATE ROAD |
| AUGUSTUS WAY                 |         | UNCLASSIFIED |
| AVENUE ROAD                  |         | UNCLASSIFIED |
| BAKER WAY                    |         | UNCLASSIFIED |
| BANTOCK WAY                  |         | UNCLASSIFIED |
| BARLEYFIELDS                 |         | UNCLASSIFIED |
| BARNARDISTON WAY             |         | UNCLASSIFIED |
| BARWELL WAY                  |         | UNCLASSIFIED |
| BELLCROFT                    |         | PRIVATE ROAD |
| BELLCROFT                    |         | UNCLASSIFIED |
| BELLFIELD CLOSE              |         | UNCLASSIFIED |
| BENTLEY ROAD                 |         | UNCLASSIFIED |
| BENTON CLOSE                 |         | UNCLASSIFIED |
| BEVINGTON MEWS               |         | PRIVATE ROAD |
| BIRCH CLOSE                  |         | UNCLASSIFIED |
| BLACKMAN WAY                 |         | UNCLASSIFIED |
| BLACKTHORN ROAD              |         | UNCLASSIFIED |
| BLACKWATER LANE              |         | PRIVATE ROAD |
| BLAKE ROAD                   |         | UNCLASSIFIED |
| BLISS CLOSE                  |         | UNCLASSIFIED |
| BLUE MILLS ROAD              |         | CLASS III    |
| BLUEBELL CLOSE               |         | UNCLASSIFIED |
| BLUNTS HALL DRIVE            |         | PRIVATE ROAD |
| BLUNTS HALL ROAD             |         | UNCLASSIFIED |
| BOONE PLACE                  |         | UNCLASSIFIED |
| BRAIN ROAD                   |         | UNCLASSIFIED |
| BRAINTREE ROAD               |         | B ROAD       |
| BRAMBLE ROAD                 |         | UNCLASSIFIED |
| BRAMSTON GREEN               |         | UNCLASSIFIED |
| BRENT CLOSE                  |         | UNCLASSIFIED |
| BRIARSFORD INDUSTRIAL ESTATE |         | PRIVATE ROAD |
| BRIDGE STREET                |         | B ROAD       |
| BRITTEN CRESCENT             |         | UNCLASSIFIED |
|                              |         |              |

List produced under section 36 of the Highways Act.

DISTRICT NAME: BRAINTREE PARISH NAME: WITHAM

ROAD NAME

Essex Highways

Information Correct at : 01-APR-2025

LOCATION

STATUS

Page 95

BROCK CLOSE UNCLASSIFIED **BRONTE ROAD** UNCLASSIFIED **BRYONY CLOSE** UNCLASSIFIED **BURDUN CLOSE** UNCLASSIFIED **BURE DRIVE** UNCLASSIFIED CALAMINT ROAD UNCLASSIFIED CAM WAY UNCLASSIFIED CAMPBELL ROAD UNCLASSIFIED CAMPION WAY UNCLASSIFIED CARRAWAYS UNCLASSIFIED CEDAR DRIVE UNCLASSIFIED CHALKS ROAD UNCLASSIFIED CHAPLIN MEWS UNCLASSIFIED CHARLOTTE WAY UNCLASSIFIED CHELMER ROAD UNCLASSIFIED CHEQUERS LANE PRIVATE ROAD CHERRY TREE RISE UNCLASSIFIED CHESS LANE UNCLASSIFIED CHIPPING HILL CLASS III CHIPPINGDELL UNCLASSIFIED CHRISTINA ROAD UNCLASSIFIED CHURCH STREET UNCLASSIFIED CLAUDIUS WAY UNCLASSIFIED CLAYSHOTTS DRIVE UNCLASSIFIED COACH HOUSE WAY UNCLASSIFIED COACH HOUSE WAY PRIVATE ROAD COLCHESTER ROAD **B**ROAD COLEMANS BRIDGE **B ROAD** COLLINGWOOD ROAD **B**ROAD COLNE CHASE UNCLASSIFIED CONRAD ROAD UNCLASSIFIED CONSTANCE CLOSE UNCLASSIFIED CONSTANTINE ROAD UNCLASSIFIED UNCLASSIFIED CORNEL CLOSE CRESSING ROAD **B ROAD** UNCLASSIFIED CRITTALL ROAD CROFT WAY UNCLASSIFIED **CROMWELL WAY** UNCLASSIFIED CROSS ROAD UNCLASSIFIED **CROUCH DRIVE** UNCLASSIFIED CUPPERS CLOSE UNCLASSIFIED CUT THROAT LANE UNCLASSIFIED CYPRESS ROAD UNCLASSIFIED DANCING DICKS LANE UNCLASSIFIED DART CLOSE UNCLASSIFIED DAWSON WAY UNCLASSIFIED

List produced under section 36 of the Highways Act.

DISTRICT NAME: BRAINTREE PARISH NAME: WITHAM

ROAD NAME

Essex Highways

Page 96

Information Correct at: 01-APR-2025

LOCATION

STATUS

DEFORD ROAD UNCLASSIFIED DENGIE CLOSE UNCLASSIFIED **DENHOLM COURT** PRIVATE ROAD DON COURT UNCLASSIFIED DOROTHY SAYERS DRIVE PRIVATE ROAD DOROTHY SAYERS DRIVE UNCLASSIFIED DOUGLAS GROVE UNCLASSIFIED DRURY ROAD UNCLASSIFIED DRURY ROAD UNCLASSIFIED DU CANE PLACE UNCLASSIFIED DUNCOMBE CLOSE UNCLASSIFIED EARLSMEAD UNCLASSIFIED EASTON ROAD UNCLASSIFIED EASTWAYS UNCLASSIFIED EBENEZER CLOSE UNCLASSIFIED EDEN CLOSE UNCLASSIFIED EDINBURGH CLOSE UNCLASSIFIED EDMUND ROAD UNCLASSIFIED ELDERBERRY GARDENS UNCLASSIFIED ELGAR DRIVE UNCLASSIFIED ELIZABETH AVENUE UNCLASSIFIED ELM RISE UNCLASSIFIED ENTERPRISE COURT UNCLASSIFIED ENTERPRISE COURT PRIVATE ROAD EPPING WAY UNCLASSIFIED EPPING WAY PRIVATE ROAD **EVERITT COURT** UNCLASSIFIED FABER ROAD UNCLASSIFIED FAL DRIVE UNCLASSIFIED FAULKBOURNE ROAD UNCLASSIFIED FAULKBOURNE ROAD CLASS III FLORA ROAD CLASS III FOREST ROAD UNCLASSIFIED FOSTER COURT PRIVATE ROAD FOXGLOVE CLOSE UNCLASSIFIED FREEBOURNES COURT PRIVATE ROAD FREEBOURNES ROAD UNCLASSIFIED GAY BOWERS WAY UNCLASSIFIED **GERSHWIN BOULEVARD** UNCLASSIFIED **GIMSON CLOSE** UNCLASSIFIED GLEBE CRESCENT UNCLASSIFIED GODRIC ROAD UNCLASSIFIED GRACES CLOSE UNCLASSIFIED **GRAHAM BROWN WALK** UNCLASSIFIED GREENFIELD UNCLASSIFIED **GREENWELL ROAD** UNCLASSIFIED

List produced under section 36 of the Highways Act.

DISTRICT NAME: BRAINTREE PARISH NAME: WITHAM

ROAD NAME



Information Correct at : 01-APR-2025

LOCATION

STATUS

Page 97

**GRIGGS WAY** PRIVATE ROAD **GRIGGS WAY** UNCLASSIFIED **GUITHAVON COURT** PRIVATE ROAD **GUITHAVON RISE** PRIVATE ROAD **GUITHAVON ROAD** UNCLASSIFIED **GUITHAVON STREET** UNCLASSIFIED **GUITHAVON VALLEY** UNCLASSIFIED HADRIANS CLOSE UNCLASSIFIED HALCYON CLOSE UNCLASSIFIED HALFACRES UNCLASSIFIED HAMBLE CLOSE UNCLASSIFIED HARDY WALK UNCLASSIFIED HAREBELL DRIVE UNCLASSIFIED HATFIELD ROAD **B** ROAD HATFIELD ROAD NORTHBOUND SLIP FROM A12 **B**ROAD HATFIELD ROAD NORTHBOUND SLIP TO A12 **B ROAD** HATFIELD ROAD SOUTHBOUND SLIP TO A12 **B** ROAD HAWKES ROAD UNCLASSIFIED HAWTHORN RISE UNCLASSIFIED HAYGREEN ROAD UNCLASSIFIED HELFORD COURT UNCLASSIFIED HEMINGWAY ROAD UNCLASSIFIED HENDERSON WAY UNCLASSIFIED HIGHFIELDS ROAD UNCLASSIFIED HODGES HOLT PRIVATE ROAD HOLLY WALK UNCLASSIFIED HOLLYBANK UNCLASSIFIED HOLST AVENUE UNCLASSIFIED HOMEFIELD ROAD UNCLASSIFIED HONEYSUCKLE WAY UNCLASSIFIED HORNER PLACE UNCLASSIFIED HOWBRIDGE HALL ROAD UNCLASSIFIED HOWBRIDGE ROAD UNCLASSIFIED HUMBER ROAD UNCLASSIFIED JANMEAD UNCLASSIFIED JUNIPER CRESCENT UNCLASSIFIED JUVINA CLOSE UNCLASSIFIED KING EDWARD WAY UNCLASSIFIED **KINGS CHASE** UNCLASSIFIED **KINLOCH CHASE** UNCLASSIFIED KYNASTON PLACE UNCLASSIFIED LABURNUM WAY UNCLASSIFIED LARCH GROVE UNCI ASSIFIED LARKSPUR CLOSE PRIVATE ROAD UNCLASSIFIED LAURENCE AVENUE LAVENDER CLOSE PRIVATE ROAD

List produced under section 36 of the Highways Act.

DISTRICT NAME: BRAINTREE PARISH NAME: WITHAM

ROAD NAME

OUSE CHASE

Essex Highways

Information Correct at : 01-APR-2025

LOCATION

STATUS

UNCLASSIFIED

Page 98

LAWN CHASE PRIVATE ROAD LIFCHILD CLOSE UNCLASSIFIED LIME CLOSE UNCLASSIFIED LOCKRAM LANE UNCLASSIFIED LONGFIELD UNCLASSIFIED LUARD WAY UNCLASSIFIED MAGNOLIA CLOSE UNCLASSIFIED MAIDMENT CRESCENT UNCLASSIFIED UNCLASSIFIED MALDON ROAD MALDON ROAD **B** ROAD MALTINGS COURT UNCLASSIFIED MALTINGS LANE CLASS III MALYON ROAD UNCLASSIFIED MANOR ROAD UNCLASSIFIED MAPLE DRIVE UNCLASSIFIED MARKET LANE UNCLASSIFIED MAYLAND ROAD PRIVATE ROAD MAYLAND ROAD UNCLASSIFIED MEDWAY AVENUE UNCLASSIFIED MERSEY ROAD UNCLASSIFIED MILL LANE UNCLASSIFIED MILLBRIDGE ROAD UNCLASSIFIED MILTON ROAD UNCLASSIFIED MONKS COURT PRIVATE ROAD MORRISON DRIVE UNCLASSIFIED MORTIMER WAY UNCLASSIFIED MOSS ROAD PRIVATE ROAD MOSS ROAD UNCLASSIFIED MOTTS LANE **B** ROAD MOTTS LANE UNCLASSIFIED MULBERRY GARDENS UNCLASSIFIED MUNRO ROAD UNCLASSIFIED NESS WALK UNCLASSIFIED NEWLAND STREET **B** ROAD NEWLANDS DRIVE UNCLASSIFIED NICHOLAS COURT UNCLASSIFIED NIGHTINGALE CLOSE PRIVATE ROAD NORTHBOUND SLIP FROM A12 TO WITHAM **B ROAD** NORTHBOUND SLIP FROM WITHAM TO A12 **B ROAD** OAK FALL UNCLASSIFIED OLIVER PLACE UNCLASSIFIED **OLIVERS DRIVE** UNCLASSIFIED ORCHARDS UNCLASSIFIED **ORCHID AVENUE** PRIVATE ROAD OSBERT ROAD UNCLASSIFIED

List produced under section 36 of the Highways Act.

DISTRICT NAME: BRAINTREE PARISH NAME: WITHAM

ROAD NAME

Essex Highways

Information Correct at: 01-APR-2025

LOCATION

STATUS

Page 99

OWERS ROAD UNCLASSIFIED OXLIP ROAD UNCLASSIFIED PAGE CLOSE UNCLASSIFIED PALM CLOSE UNCLASSIFIED PANTILE CLOSE UNCLASSIFIED PASTURE ROAD UNCLASSIFIED PATTISON CLOSE UNCLASSIFIED PAYNE CLOSE UNCLASSIFIED PEG MILLARS LANE UNCLASSIFIED PELLY AVENUE UNCLASSIFIED PENNYROYAL CRESCENT UNCLASSIFIED PERRY ROAD PRIVATE ROAD PERRY ROAD UNCLASSIFIED PERRY WAY UNCLASSIFIED PHILIP ROAD UNCLASSIFIED **PINE GROVE** UNCLASSIFIED PINE GROVE PRIVATE ROAD **PINKHAM DRIVE** PRIVATE ROAD PITT AVENUE UNCLASSIFIED PONDHOLTON DRIVE UNCLASSIFIED POPLAR CLOSE UNCLASSIFIED CLASS III POWERS HALL END PRIMROSE PLACE UNCLASSIFIED PRYOR CLOSE UNCLASSIFIED PURCELL ROAD UNCLASSIFIED RANDALL CLOSE UNCLASSIFIED **RAVEL AVENUE** UNCLASSIFIED **REDWOOD CLOSE** UNCLASSIFIED REID ROAD UNCLASSIFIED **RICHARDS CLOSE** PRIVATE ROAD RICKSTONES ROAD CLASS III **RIVER VIEW** PRIVATE ROAD ROSEBAY CLOSE UNCLASSIFIED **ROWAN WAY** UNCLASSIFIED RUSSELL CLOSE UNCLASSIFIED SAULS AVENUE UNCLASSIFIED SAULS BRIDGE CLOSE UNCLASSIFIED SAXON DRIVE UNCLASSIFIED SCARLETTS CLOSE UNCLASSIFIED SCOTFIELD MEWS PRIVATE ROAD SCOTFIELD MEWS UNCLASSIFIED SHAW ROAD UNCLASSIFIED SHORTRIDGE COURT UNCLASSIFIED SIWARD ROAD UNCLASSIFIED SNEEZUM WALK FOOTPATH SNEEZUM WALK PRIVATE ROAD

List produced under section 36 of the Highways Act.

DISTRICT NAME: BRAINTREE

ROAD NAME PARISH NAME:

PARISH NAME: WITHAM



Information Correct at: 01-APR-2025

LOCATION

STATUS

⊃age 100

| SNEEZUM WALK                       | UNCLASSIFIED |
|------------------------------------|--------------|
| SNOWDROP CLOSE                     | UNCLASSIFIED |
| SOUTHBOUND SLIP TO WITHAM FROM A12 | B ROAD       |
| SOUTHCOTE ROAD                     | UNCLASSIFIED |
| SPA ROAD                           | UNCLASSIFIED |
| SPARKEY CLOSE                      | UNCLASSIFIED |
| SPEEDWELL CLOSE                    | UNCLASSIFIED |
| SPINKS LANE                        | UNCLASSIFIED |
| SPRUCE CLOSE                       | UNCLASSIFIED |
| ST NICHOLAS CLOSE                  | UNCLASSIFIED |
| ST NICHOLAS ROAD                   | UNCLASSIFIED |
| STAINER CLOSE                      | UNCLASSIFIED |
| STATION ROAD                       | PRIVATE ROAD |
| STATION ROAD                       | UNCLASSIFIED |
| STEPFIELD                          | UNCLASSIFIED |
| STEVENS ROAD                       | UNCLASSIFIED |
| STOURTON ROAD                      | UNCLASSIFIED |
| SUPERSTORE ROAD                    | UNCLASSIFIED |
| SYCAMORE CLOSE                     | UNCLASSIFIED |
| TAMAR AVENUE                       | UNCLASSIFIED |
| TAVERNERS WALK                     | PRIVATE ROAD |
| TEES CLOSE                         | UNCLASSIFIED |
| TEIGN DRIVE                        | UNCLASSIFIED |
| TEMPLAR PLACE                      | PRIVATE ROAD |
| TEMPLARS CLOSE                     | PRIVATE ROAD |
| TEMPLEMEAD                         | UNCLASSIFIED |
| TERLING ROAD                       | CLASS III    |
| THE AVENUE                         | UNCLASSIFIED |
| THE GROVE                          | UNCLASSIFIED |
| THE GROVE ROUNDABOUT               | UNCLASSIFIED |
| THE PADDOCKS                       | UNCLASSIFIED |
| THE RETREAT                        | UNCLASSIFIED |
| TIBERIUS GARDENS                   | UNCLASSIFIED |
| TITHE CLOSE                        | UNCLASSIFIED |
| TOWN END FIELD                     | UNCLASSIFIED |
| TRENT ROAD                         | UNCLASSIFIED |
| TUCKER DRIVE                       | UNCLASSIFIED |
| TUCKER DRIVE                       | PRIVATE ROAD |
| TUDOR CLOSE                        | PRIVATE ROAD |
| TURSTAN ROAD                       | UNCLASSIFIED |
| UPPER ACRES                        | UNCLASSIFIED |
| VANE COURT                         | UNCLASSIFIED |
| VIRGIL ROAD                        | UNCLASSIFIED |
| WAKELIN WAY                        | UNCLASSIFIED |
| WALNUT CLOSE                       | UNCLASSIFIED |
| WALNUT DRIVE                       | UNCLASSIFIED |
|                                    |              |

| Highways and Transportation Department<br>List produced under section 36 of the Highways Act.<br>DISTRICT NAME: <u>BRAINTREE</u> | Essex<br>Highways<br>Information Correct at : 01-APR-2025 |              |
|--|---|--------------|
|  | LOCATION  | STATUS       |
| WHEATEAR INDUSTRIAL ESTATE   |   | PRIVATE ROAD |
| WHEATON ROAD   |   | UNCLASSIFIED |
| WHITE HORSE LANE   |   | UNCLASSIFIED |
| WHITEHALL COURT  |   | PRIVATE ROAD |
| WHITEWAYS COURT  |   | UNCLASSIFIED |
| WICKHAM ROAD   |   | UNCLASSIFIED |
| WILLOW RISE  |   | UNCLASSIFIED |
| WINDSOR CLOSE  |   | UNCLASSIFIED |
| WITHAM BYPASS  |   | A ROAD       |
| WITHAM LODGE   |   | UNCLASSIFIED |
| WITHAM ROAD  |   | B ROAD       |
| WULVESFORD   |   | FOOTPATH     |
| YARE AVENUE  |   | UNCLASSIFIED |
| YEW CLOSE  |   | UNCLASSIFIED |

TOTAL

336