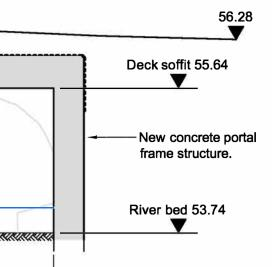


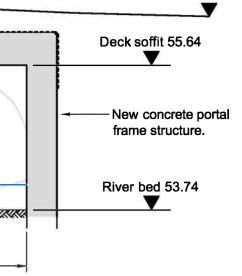
Carriageway surface

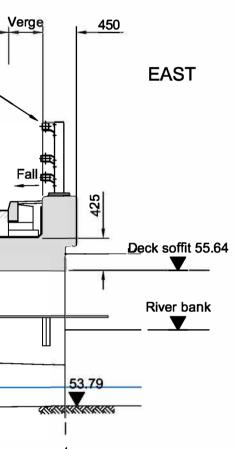
NOTES

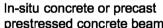
3.

- 1. Dimensions are in millimetres unless noted otherwise.
- 2. Levels are in metres above Ordnance Survey datum.









Rev.							
	Date	Descrip	tion of revision	Drawn	Checked	Review'd	Approv'
DRA	WING STAT	US				-	
		P	RELIMIN	IARY			
		Esse	Y				
		Higr	iway				
	sex Highv						
			toria Road South al: 0345 6037631		ssex Co	ounty Co	ouncil
SCH						_	
	6-						
	3		R STAT			JE	
		ECC E	BRIDGE	No. 14	26		
DRA	WING TITLE	:					
DRA	WING TITLE						
DRA		PRO	POSED				
DRA		PRO	POSED AL ARR/			T	
	G				/IEN		
		PRO			/IEN		0
DES	G				/EN		0
DES	G			REVIEWED	/EN	PPROVE	0
DESI		PRO ENERA DRAWN DATE	CHECKED DATE	REVIEWED		PPROVE)
DES		PRO ENERA DRAWN DATE	CHECKED DATE	ANGEN REVIEWED DATE LE AT A1 (841X594		PPROVE)
DES DATI DRA DI LE		PRO ENERA DRAWN DATE DATE	CHECKED DATE	ANGEN REVIEWED DATE LE AT A1 (841X594		PPROVE)
DES DATI DRA DI LE	G IGNED E WING UNITS MENSIO EVELS IN	PRO ENERA DRAWN DATE DATE SU.N.O. NS IN MILLIME METRES	CHECKED DATE	ANGEN REVIEWED DATE LE AT A1 (841X594		APPROVEI DATE	
DES DATI DRA DI LE	G IGNED E WING UNITS MENSIO EVELS IN	PRO ENERA DRAWN DATE DATE DATE SU.N.O. NS IN MILLIME METRES BR14	AL ARRA CHECKED DATE DATE SCAL 26-01-12	ANGEN REVIEWED DATE LE AT A1 (841X594		APPROVEI DATE	
DES DATI DRA DI LE	G IGNED E WING UNITS MENSIO EVELS IN	PRO ENERA DRAWN DATE DATE SU.N.O. NS IN MILLIME METRES	AL ARRA CHECKED DATE DATE SCAL 26-01-12	ANGEN REVIEWED DATE LE AT A1 (841X594		APPROVEI DATE	