TL995 282



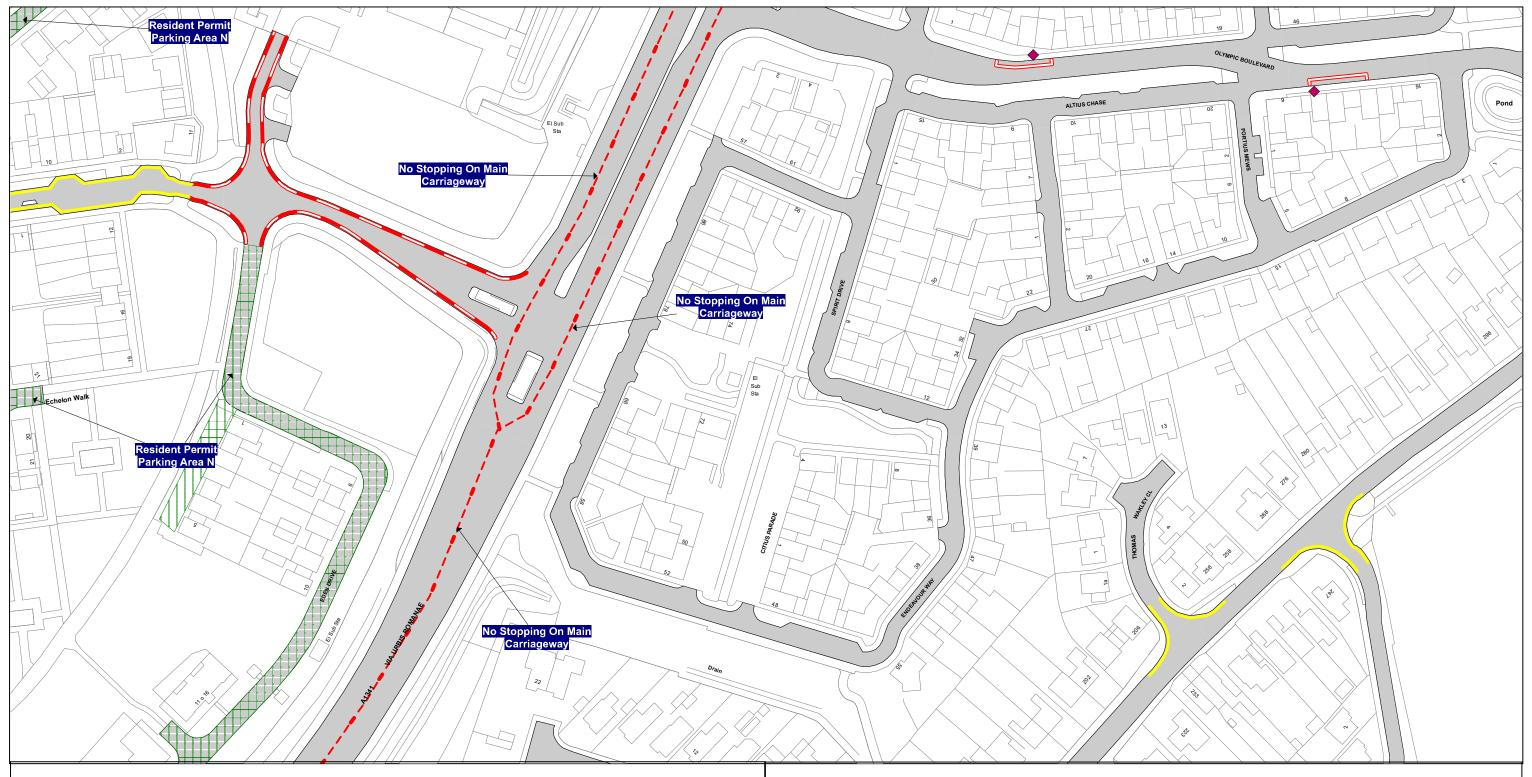
The North Essex Parking Partnership PO Box 5575 Town Hall Colchester CO1 9LT



Essex County Council County Hall Chelmsford Essex

Sheet Revision Number: DRAFT

Sheet Active From: 01/11/2019



SEE STATIC MAP SCHEDULE LEGEND FOR RESTRICTIONS DISPLAYED



**Scale -** 1:1250

@ A3

Metres

100

# Title - North Essex Partnership -Street Waiting, Loading and Parking Plans

Produced from Ordnance Survey 1:1250 mapping with permission of the Controller of Her Majesty's Stationary Office (c) Crown Copyright Licence No. 100019602.

Unauthorised reproduction infringes Crown Copyright and may lead to prosecution or Civil Proceedings

TL995 282



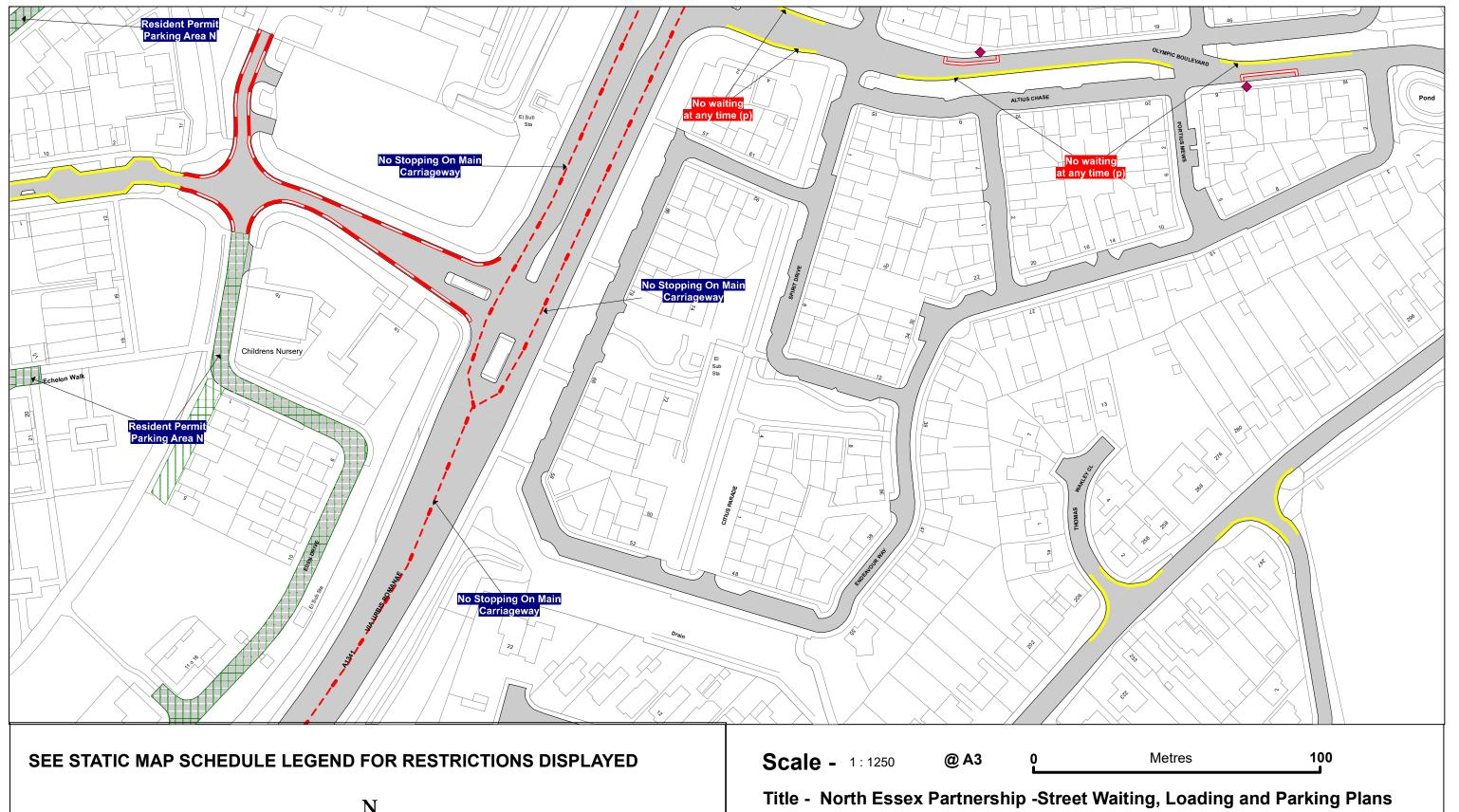
The North Essex Parking Partnership PO Box 5575 Town Hall Colchester CO1 9LT



Essex County Council County Hall Chelmsford Essex

Sheet Revision Number:

Sheet Active From:



Produced from Ordnance Survey 1:1250 mapping with permission of the Controller of Her Majesty's Stationary Office (c) Crown Copyright Licence No. OS AC0000823868.

Unauthorised reproduction infringes Crown Copyright and may lead to prosecution or Civil Proceedings

TL995 285



The North Essex Parking Partnership PO Box 5575 **Town Hall** Colchester CO19LT

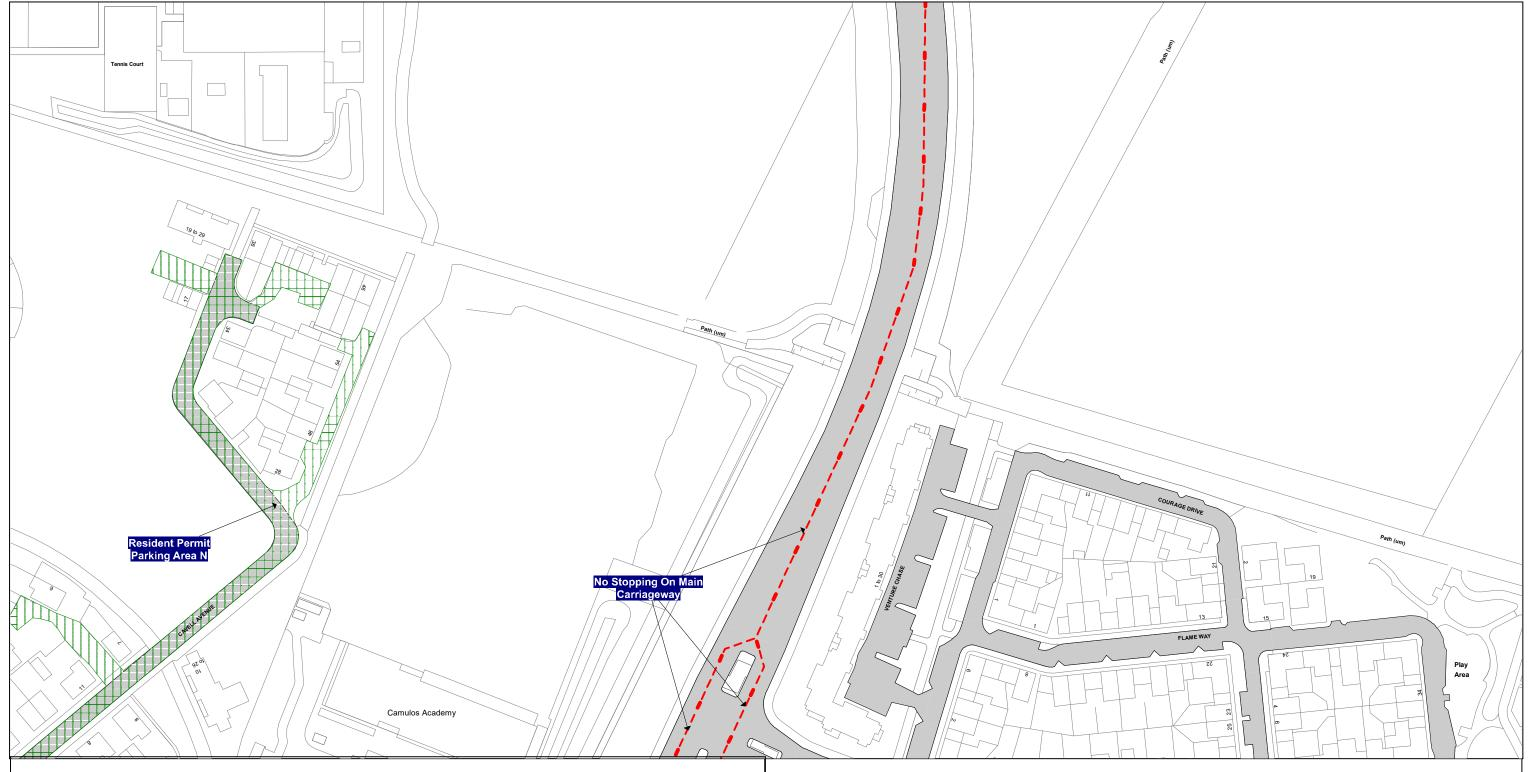


**Essex County Council County Hall** Chelmsford **Essex** 

**Sheet Revision Number:** 

Sheet Active From:

01/11/2019



### SEE STATIC MAP SCHEDULE LEGEND FOR RESTRICTIONS DISPLAYED



**Scale -** 1:1250

@ A3

Metres

100

### Title - North Essex Partnership -Street Waiting, Loading and Parking Plans

Produced from Ordnance Survey 1:1250 mapping with permission of the Controller of Her Majesty's Stationary Office (c) Crown Copyright Licence No. OS AC0000823868.
Unauthorised reproduction infringes Crown Copyright and may lead to prosecution or Civil Proceedings

TL995 285



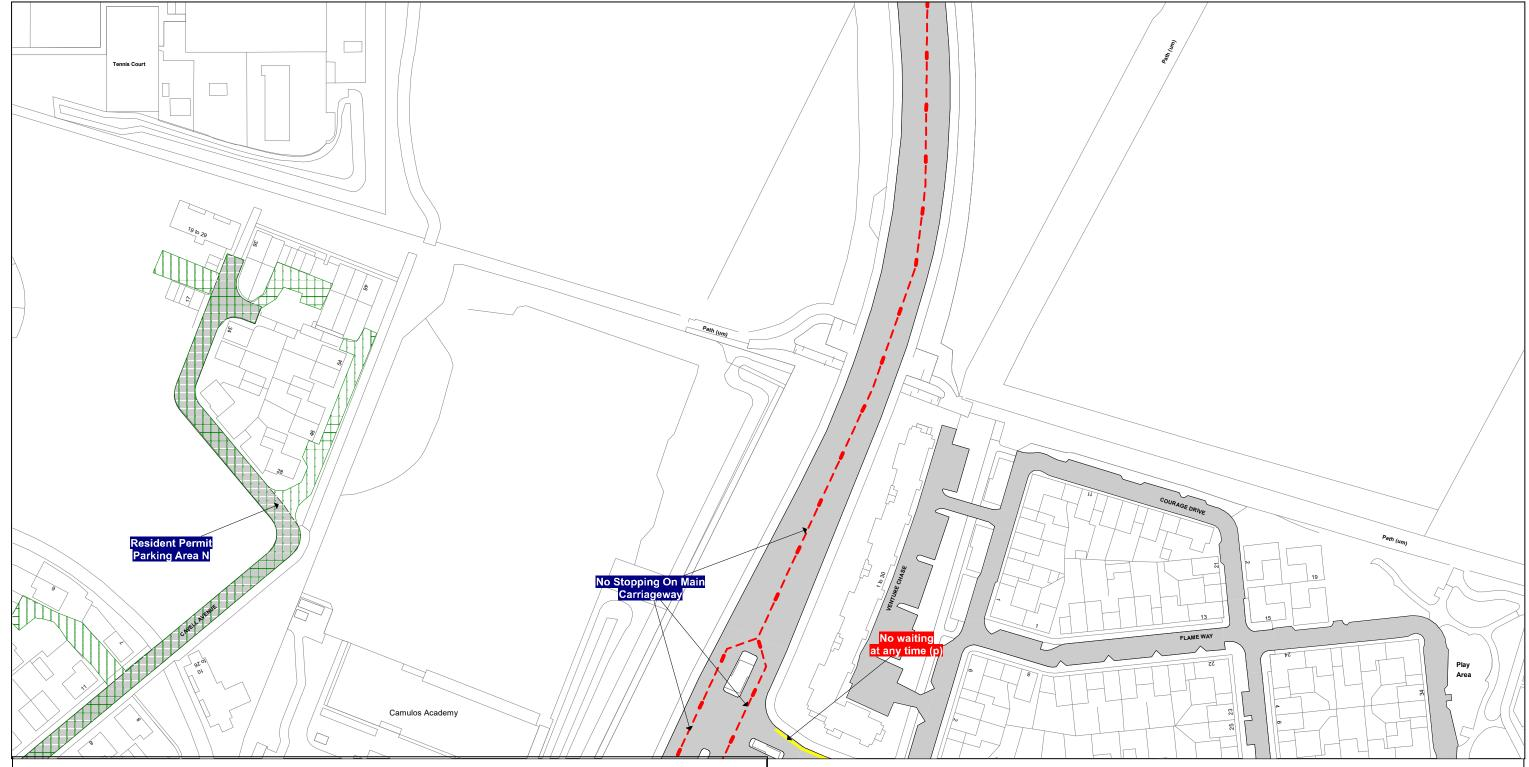
The North Essex Parking Partnership PO Box 5575 Town Hall Colchester CO1 9LT



Essex County Council County Hall Chelmsford Essex

Sheet Revision Number:

Sheet Active From:



SEE STATIC MAP SCHEDULE LEGEND FOR RESTRICTIONS DISPLAYED



**Scale -** 1:1250

@ A3

Metres

100

### Title - North Essex Partnership -Street Waiting, Loading and Parking Plans

Produced from Ordnance Survey 1:1250 mapping with permission of the Controller of Her Majesty's Stationary Office (c) Crown Copyright Licence No. OS AC0000823868. Unauthorised reproduction infringes Crown Copyright and may lead to prosecution or Civil Proceedings



# STATIC MAP SCHEDULE LEGEND

DATE: 01/04/2021

Pa**g**e 1 of 1

Orders, Non-Orders
Schedule shading patterns and restriction descriptions
Map Grid: Static Map Schedules

Order Types	———— Permit Parking Place
24hr Clearway	Prohibition of Verge Parking
Car Club Parking Place	Residents Parking Place
Disabled Badge Holders Parking	Restricted Parking Zone
Electric Vehicle Charging Place	Shared Use Parking Place
********* Entrance Marking (Mandatory)	———— Taxi Rank
———— Limited Waiting	• • • • Urban Clearway
Loading Place	Non-Order Types
Motorcycle Parking Place	Advisory Bay
No Loading	Advisory Disabled Bay
No Loading At Any Time	Bus Stand
No Waiting	Bus Stop
No Waiting At Any Time	Highways England Trunk Road
Other Bay	Keep Clear Entrance Marking (advisory)
————— Payment Parking Place	Pedestrian Crossing
Pedestrian Zone	Unrestricted Bay
Permit Parking Area	