	SECTION 31A HIGHWAYS ACT 1980: REGISTER OF DECLARATIONS MADE UNDER SECTION 31(6) OF THE HIGHWAYS ACT 1980									
DEEDS REGISTRY CATALOGUE NUMBER 1	UNIQUE OR DISCRETE REFERENCE NUMBER 1A	DATE OF RECEIPT 2	1. NAME AND ADDRESS OF PERSON DECLARING 2. LANDOWNER 3	1. GEOGRAPHICAL LOCATION 2. OS GRID REF 4	INTENDED EFFECT OF DECLARATION 5	PARISH 6	DATE CEASES EFFECT 7	REMARKS 8	LINK TO COPY OF STATEMENT OR DECLARATION 9	
C/PW 1	1	Unknown.	1. William Curtis. Berwick Manor Farm, Rainham, Essex. 2. As above.	1. Berwick Ponds and Berwick Manor Farm.	To admit to public footpaths only.	Originally Rainham. In 1934: Hornchurch Urban District. From 01/04/1965: The London Borough of Havering. At present not within Essex.	0/00/000	Deposited under Section 1 (3) of the Rights of Way Act, 1932. The public footpaths are depicted on the map but the boundary/extent of the landholding is not obvious.	link	
C/PW 1A	662	Unknown.	 Effie Klenau. The Clock House, Great Hallingbury, Essex. As above. 	1. The Clock House.	To admit to no public rights of way over the land.	Great Hallingbury.		Deposited under Section 1 (3) of the Rights of Way Act, 1932. The public footpaths are marked on the map but the boundary/extent of the landholding is not entirely depicted.	link	
C/PW 2	2	Unknown.	 Fenn, Wright & Co., Agents for Mr G F Cobbold. 146 High street, Colchester. G F Cobbold. Address not stated. 	1. Alresford Hall Estate.	To admit to no public rights of way over the land.	Alresford; Thorrington.	00/00/00	Deposited under Section 1 (3) of the Rights of Way Act, 1932.	link	

TYPE OF DOCUMEN AND DATI 10	Т
Statement comprising a letter dated 14/01/34 and plan.	
Statement da 05/02/34 and plan.	ted
Statement comprising a letter dated 01/02/34 and plan.	

Page 1 of 308

C/PW 3	3	Unknown.	1. Alfred Savill & Sons, Agents for Thames Land Co. Ltd. 51A, Lincolns Inn Fields, London, W.C.2. 2. Thames Land Co. Ltd. Address not stated.	1. Estate at West Thurrock, Essex.	To admit to public footpaths only.	Originally Aveley; South Ockendon; Stifford; West Thurrock. Subsequently Grays Thurrock. Now in Thurrock Borough. At present not within Essex.	00/00/00	Deposited under Section 1 (3) of the Rights of Way Act, 1932. The letter dated 02/02/34 states that a short description of the ways was enclosed but is not filed with the deposited documents. A further letter from Alfred Savill & Sons dated 09/04/34, together with a map, agreeing to a further public footpath being shown on the deposited plan, is filed with the original deposited documents.	link
C/PW 3A	669	Unknown.	 C. E. Fitzgerald, Clerk to the Council, Rayleigh Urban District Council. Full name not stated. Council Offices, 28, High Street, Rayleigh, Essex. Rayleigh Urban District Council. Address as above. 	1. Land in Weir Gardens, Rayleigh.	To admit to no public rights of way over the land.	Rayleigh.	00/00/00	Deposited under Section 1 (3) of the Rights of Way Act, 1932.	link
C/PW 4A	670		 The Secretary, Premises Ltd. Name not stated. Curzon Street, Slough, Bucks. Premises Ltd. Address as above. 	1. Land at Nos. 69 to 73a High Street, Brentwood.	To admit to no public rights of way over the land.	Brentwood.	00/00/00	Deposited under Section 1 (3) of the Rights of Way Act, 1932. The depositor has not stated their name and their signature is indecipherable.	link

Statement comprising a letter dated 02/02/34 and plan. plan. Statement comprising a letter dated 19/02/43. Statement comprising a letter dated 19/02/43.				
comprising a letter dated 19/02/43. Statement comprising a letter dated 19/12/47 and	comprising a letter dated 02/02/34 and plan.			
comprising a letter dated 19/12/47 and	comprising a letter dated 19/02/43.			
	comprising a letter dated 19/12/47 and			

Page 2 of 308

C/PW 5A	671	Unknown.	 Andrew Ernest Womersley. Linton Lodge, Crescent Road, Enfield, Middlesex. As above. 	1. Land forming part of the site of the war- damaged premises immediately to the east of the site of the Ordnance Arms Public House, Highbridge Street, Waltham Abbey.	To admit to no public rights of way over the land. To confirm that there is no intention to dedicate the land as part of the highway and that a temporary footway to be constructed over the land is not dedicated to the public.	Waltham Abbey.	00/00/00	Deposited under Section 1 (3) of the Rights of Way Act, 1932.	link
C/PW 5A	672	Unknown.	 The Secretary, The Cannon Brewery Company Limited. St. John's Street, City of London. Name not stated, The Cannon Brewery Company Limited. Address as above. 	1. Land forming part of the site of the war- damaged premises formerly known as the Ordnance Arms Public House, Highbridge Street, Waltham Abbey.	To admit to no public rights of way over the land. To confirm that there is no intention to dedicate the land as part of the highway and that a temporary footway to be constructed over the land is not dedicated to the public.	Waltham Abbey.	00/00/00	Deposited under Section 1 (3) of the Rights of Way Act, 1932. The depositor has not stated their name and their signature is indecipherable.	link
C/PW 6A		Unknown.	 William G. Harlow, Director of Aldous Successors Limited. Full name not stated. Brightlingsea, Essex. Aldous Successors Limited. Address as above. 	 Land on the north side of Copperas Road at junction with Tower Street. Grid reference:- 	To extend the previous statutory declaration to record and preserve the rights of Aldous Successors Limited over the land referred to.	Brightlingsea.	00/00/00	Deposited under Section 1 (3) of the Rights of Way Act, 1932. The depositor, whose name is thought to be William G Harlow, has not stated their name and their signature is indecipherable.	link

Statement da 09/07/48 and plan.	ted
Statement da 03/08/48 and plan.	ted
Statutory Declaration comprising a letter dated 05/09/57 and plans - a Site Plan, reference A.E.63,1 and Location Plan	ce a

Page 3 of 308

C/PW 8A	4	Unknown.	 J. C. Key, Upminster Estates, on behalf of the landowner. Full name not stated. 59 Station Road, Upminster, Essex. Not stated. Address not stated. 	1. Land at the west end of Waldgrave Gardens, Upminster.	To admit to no public rights of way over the land.	Originally Hornchurch Urban District. From 01/04/1965: The London Borough of Havering. At present not within Essex.	00/00/00	Presumed to be deposited under the Rights of Way Act, 1932.	link
C/PW 10	5	Unknown.	 Not Stated, thought to be R. S. G. Burke. Auberies, Sudbury, Suffolk. As above. 	1. Auberies Estate.	To admit to public footpaths only.	Bulmer; Gestingthorpe; Little Henny; Middleton. Part also lies in Suffolk.	00/00/00	Deposited under Section 1 (4) of the Rights of Way Act, 1932. The depositor, whose name is thought to be R S G Burke, has not stated their name and their signature is indecipherable.	link
C/PW 10A	651	Unknown.	 George Hudson. The Lodge, Shenfield Road, Brentwood, Essex. Not stated. Address not stated. 	1. Not Stated. [Thought to be the Rose and Crown Hotel, East Street, which lies in Colchester.]	To admit to no public rights of way over the land.	Colchester.	00/00/00	Details of the landholding are not stated. The landholding is identified from the plan, which is untitled.	link
C/PW 11	6	Unknown.	 Name not stated, Thought to be A. W. Grant, Bursar, Brasenose College, Oxford. Brasenose College, Oxford. Address not stated. 	1. Tiptofts Manor Farm.	To admit to public footpaths only.	Originally Saffron Walden; Wimbish. From 01/04/2004: Sewards End; Wimbish.	00/00/00	The parish of Sewards End was created on 01/04/04. Deposited under Section 1 (4) of the Rights of Way Act, 1932. The depositor, whose name is thought to be A W Grant, has not stated their name and their signature is indecipherable. The landowner is identified as "THE	link

Statement comprising a letter dated 13/05/58 and plans - a Site Plan, referend "A", and a Location Plan	ce
Statement comprising a letter dated 12/07/34 and plan.	
Statement d a 18/03/64 and plan.	
Statement on Rights of Way Form 2 dated 03/08/34 and plan.	/ -

	050				Terretorit		00/00/00	PRINCIPAL AND SCHOLARS OF THE KING`S HALL AND COLLEGE OF BRASENOSE IN OXFORD" on the plan.	
C/PW 11A	652	Unknown.	1. C. P. Edwards for Estate Surveyor, British Railways Eastern Region. Full name not stated. Great Northern House, 79-81 Euston Road, London, NW1.	1. Upminster: Private Footpath between Berkeley Close and Hall lane.	To admit to no public rights of way over the land.	Originally Hornchurch Urban District. From 01/04/1965: The London Borough of Havering. At present not within Essex.	00/00/00	Deposited under Section 34 of the Highways Act, 1959.	link
C/PW 12	7	Unknown.	 Alfred Savill & Sons, Noice, on behalf of the Boothby Heathcote Estate. 51A, Lincolns Inn Fields, London, W.C.2. Boothby Heathcote Estate. Address not stated. 	1. Boothby Heathcote Estate.	To admit to three public rights of way over the land.	Originally Chingford Urban District. In 1938: Municipal Borough of Chingford. From 01/04/1965: The London Borough of Waltham Forest. At present not within Essex.	00/00/00	Deposited under the Rights of Way Act, 1932. The classification of the three public rights of way is not stated.	link
C/PW 12A	653	Unknown.	 E. Edwards, Son & Noice on behalf of Domino Investments Limited. Full name not stated. High Street, Billericay, Essex. Domino Investments Limited. Domino, Eversley, Basingstoke, Hampshire. 	1 Hatch Road, Pilgrims Hatch.	To admit to no public rights of way over the land.	Brentwood (Unparished).	00/00/00	Deposited under the Rights of Way Act, 1932. Brentwood (Unparished) is not named in the document.	link
C/PW 13	8	Unknown.	 Alfred Savill & Sons, Agents for T. R. F. Barrett Lennard. 51A, Lincolns Inn Fields, London, W.C.2. T. R. F. Barrett- Lennard. Address not stated. 	1. Belhus Estate, Aveley.	To admit to one public right of way over the land.	Originally Aveley; Hornchurch Urban District; Rainham; Wennington. In 1934: Aveley; Hornchurch Urban District.	00/00/00	Deposited under the Rights of Way Act, 1932. Hornchurch Urban District, Wennington and Rainham are not named in the document. The classification	link

Statement comprising a letter dated 19/01/65 and plan.	
Statement comprising a letter from Alf Savill & Sons dated 16/08/3 together with list of the thre public rights c way and plan	84 a e of
Statement comprising a letter dated 03/11/65 and plan.	
Statement comprising a letter dated 05/09/34 and plan.	

Page 5 of 308

						In 1936:		of the public right	
						Hornchurch Urban District; Thurrock Urban District. From 01/04/1965: The London Borough of Havering; Thurrock Urban District. From 01/04/1974: The London Borough of Havering; Thurrock Borough. At present not within Essex.		of way is not stated.	
C/PW 13A	654	Unknown.	 The Clerk of the Joint Police Authority, Essex and Southend-on-Sea Joint Police Authority. County Hall, Chelmsford. Essex and Southend- on-Sea Joint Police Authority. Address as above. 	1. Land in Barfield Road.	To admit to no public rights of way over the land.	West Mersea.	00/00/00	Deposited under Section 34 (4) of the Highways Act 1959. The depositor, whose name is thought to be J. S. Mills, has not stated their name and their signature is indecipherable.	link
C/PW 18	13	Unknown.	 Alfred Savill & Sons, Agents for The Estate of James Tabor`s Trustees. 51A, Lincolns Inn Fields, London, W.C.2. The Estate of James Tabor`s Trustees. Address not stated. 	1. The Estate of James Tabor`s Trustees.	To admit to one public right of way over the land.	Originally Bocking; Braintree Urban District; Stisted. In 1934, Braintree and Bocking Urban District; Stisted. In 1974, Braintree and Bocking; Stisted.	00/00/00	Deposited under the Rights of Way Act, 1932. Accompanied by a covering letter dated 28/01/35 from Alfred Savill & Sons. The classification of the public right of way is not stated.	00/00/00
C/PW 18A	12	Unknown.	 L. V. Collings, for and on behalf of the Secretary of State for Defence. Full name not stated. Address not stated. The Secretary of State for Defence. Address not stated. 	1. The Ministry of Defence Establishment at High Garrett.	To admit to no public rights of way over the land.	Braintree and Bocking.	00/00/00	Deposited under Section 34 (6) of the Highways Act 1959. Braintree and Bocking is not named in the document. The landholding is referred to as "Ministry of	link

Statement da 09/02/71 and plan.	ted
Statement da 28/01/35 and plan.	ted
Statement comprising a copy letter (no on letterhead paper) dated 24/05/74 and plan.	ot

Page 6 of 308

								Defence Freehold Estate" and "High Garrett" on the accompanying plan.	
C/PW 20	15	Unknown.	 Alfred Savill & Sons, Agents for The Estate of James Tabor`s Trustees. 51A, Lincolns Inn Fields, London, W.C.2. The Estate of James Tabor`s Trustees. Address as above. 	 The Estate of James Tabor`s Trustees. Definitive Map Sheet: TL70NW. 	To admit to seven public rights of way over the land.	Great Baddow.	00/00/00	Deposited under the Rights of Way Act, 1932. Accompanied by a covering letter dated 28/01/35 from Alfred Savill & Sons. The classification of the public right of way is not stated.	link
C/PW 23a	667	Unknown.	1. F.Richardson, Company Secretary, for and on behalf of Charrington and Company Limited, duly authorised agents for the owners of the land, Bass Limited. Anchor House, Mile End, London, E1 4UL. 2. Bass Limited. Address as above.	1. Tenterfield - Dunmow. 2. Definitive Map Sheet: TL62SW. Grid reference:- 563202, 222044.	To admit to no public rights of way over the land.	Great Dunmow.	00/00/00	Appropriate parish not stated.	link
C/PW 23a	668	Unknown.	 Frank Richardson, Company Secretary of Charrington and Company Limited, authorised to make this Declaration by Bass Limited. Branston Crescent, Petts Wood, London Borough of Bromley. Full address not stated. Bass Limited. Address as above. 	1. Tenterfields Dunmow Essex. 2. Definitive Map Sheet: TL62SW. Grid reference:- 563202, 222044.	To admit to no public rights of way over the land.	Great Dunmow.	00/00/00	Appropriate parish not stated.	link

Statement da 28/01/35 and plan.	ted
Statement comprising a deposited on 17/02/78 and letter dated 01/04/78 from Charrington a Company Limited.	a
Statutory Declaration d 08/11/78 and plan.	ated

Page 7 of 308

C/PW 45	35	Unknown.	 Nora Gray. Peacock Hill, Burtons Green, Near Halstead, Essex. As above. 	1. Land at Burtons Green.	To admit to public rights of carriageway, bridleway and footway over a part of the land which is shown coloured green on the plan.	Greenstead Green and Halstead Rural.	00/00/00	Deposited under Section 1 (4) of the Rights of Way Act, 1932. Accompanied by a covering letter dated 24/06/40 from W.A.Smith, Morton & Son. The receipt of the aforementioned documents was acknowledged by a letter dated 23/06/40, a copy of which is filed therewith.	Link
C/PW 53	43	Unknown.	 Roland Adams. Gubbions Hall, Great Leighs. As above. 	1. Gubbions Hall.	To admit to one public footpath only.	Great Leighs.	00/00/00	Deposited under Section 1 (4) of the Rights of Way Act, 1932.	link
C/PW 74	64	Unknown.	 An unidentified person for Chief Executive and Clerk, Essex County Council. Address not stated. Essex County Council. Address not stated. 	 Hadleigh Country Park. Definitive Map Sheets: TQ78NE, TQ88NW. Grid references:- 579493, 186008; 579834, 185557. 	To admit to public rights of way on foot only.	Benfleet.	00/00/00	Deposited under Section 34 (6) of the Highways Act, 1959. Appropriate parish not stated. The depositor has not stated their name and their signature is indecipherable. The landholding comprises two parcels.	link

Statement da 03/05/40 and plan.	
Statement da 18/07/49 and plan.	ted
Statement da 06/04/77 and plan.	ted

Page 8 of 308

C/PW 76	70	Unknown.	 John Heading, Defence Land Agent in the Department of the Environment, for and on behalf of The Secretary of State For Defence. Address not stated. The Secretary of State For Defence. Address not stated. 	1. Not stated. Assumed to be Land at Waltham Abbey, being identified as such on the accompanying plan.	To confirm the deposit of a statement and plan on 26/03/74; to admit to no additional public rights of way since.	Waltham Abbey.	00/00/00	Deposited under Section 34 (6) of the Highways Act, 1959. Previously catalogued under C/PW 95.	link
C/PW 76	90	Unknown.	 David Michael Leslie Munton in the Ministry of Defence for and on behalf of The Secretary of State For Defence. Address not stated. The Secretary of State For Defence. Address not stated. 	1. Waltham Abbey RARDE.	To confirm the deposit of a statement and plan on 26/03/74; to admit to no additional public rights of way since 06/03/78, being the date of the lodgement of a previous Declaration.	Waltham Abbey.	00/00/00	Accompanied by a covering letter dated 30/08/89 from D. Munton ARICS, Defence Land Agent, for and on behalf of The Secretary of State for Defence.	link
C/PW 89	<mark>84</mark>							Now catalogued under C/PW 162.	
C/PW 91		Unknown.						Document now catalogued under C/PW 226?	
C/PW 93	63	Unknown.	 Nelson Murray Swinney, Assistant Clerk of the Essex County Council. Address not stated. Essex County Council. Address not stated. 	1. Belhus Woods Country Park;	To confirm the deposit of a statement and plans on 01/09/82; to admit to no additional public rights of way since.		00/00/00	Appropriate parishes not stated.	link
C/PW 93	65	Unknown.	 An unidentified person, Assistant Clerk of the Essex County Council. Address not stated. Essex County Council. Address not stated. 	 Not stated. Hadleigh Castle Country Park. Definitive Map Sheets: TQ78NE, TQ88NW. Grid references:- 579610, 186150; 579688, 185560. 	To admit as public rights of way the ways showncoloured blue on the plans submitted at the meeting held on 14 May 1982.	Benfleet.	00/00/00	Appropriate parish not stated. The depositor has not stated their name and their signature is indecipherable. The landholding comprises two parcels.	link

Statutory Declaration da 12/03/80 and plan numbere 67C/74.	
Statutory Declaration d 30/08/89 and plan numbere Gt. Lon. 47.	
Statutory Declaration d	
09/11/82. <mark>No plan</mark> deposited.?	ated

Page 9 of 308

1		1	1	I	1			1	1
C/PW 93	68	Unknown.	 Richard George Herbert Rigby, Recreational Land Management Officer on the staff of the County Planning Department of Essex County Council. Address not stated. Essex County Council. Address not stated. 	2. Grid references:-			00/00/00	Appropriate parishes not stated.	link
C/PW 95	<mark>70</mark>							Now catalogued under C/PW 76.	
C/PW 98	None allocated.	Unknown.	 David Michael Leslie Munton for and on behalf of The Secretary of State For Defence. Address not stated. The Secretary of State For Defence. Address not stated. 	1. Not stated. Stated to be RAF Wethersfield in the accompanying letter.	To confirm the deposit of a statement and plan on 14/12/77; to admit to no additional public rights of way since 27/08/81, being the date of the lodgement of a previous Declaration.	Finchingfield; Sible Hedingham; Toppesfield; Wethersfield.	00/00/00	Accompanied by a covering letter dated 30/08/89 from D. Munton ARICS, Defence Land Agent, for and on behalf of The Secretary of State for Defence advising that the latter states that no ways have been dedicated as highways. The documents deposited on 27/08/81 are missing.	link
C/PW 98	None allocated.	Unknown.	 Stuart Mark Fox BSc ARICS, for and on behalf of The Secretary of State For Defence. Address not stated. The Secretary of State For Defence. Address not stated. 	1. Not stated. Stated to be RAF Wethersfield in the accompanying letter.	To confirm the deposit of a statement and plan on 30/08/89 to admit to no additional public rights of way since 27/08/81, being the date of the lodgement of a previous Declaration.	Finchingfield; Sible Hedingham; Toppesfield; Wethersfield.	00/00/00	Accompanied by a covering letter dated 25/08/95 from S M Fox BSc ARICS, Deputy Defence Land Agent East, for and on behalf of The Secretary of State for Defence advising that the latter states that no ways have been	link

Statutory Declaration d 25/04/94 and plans one marked "A" an one marked "	two nd
Statutory Declaration d 30/08/89 and plan numbere TL 73 SW.	
Statutory Declaration d 25/08/95 and plan.	ated

Page 10 of 308

								dedicated as highways. The documents deposited on 27/08/81 are missing.		
C/PW 106	103	Unknown.	1. H. G. Cattell, FSI, FLAS, duly authorised Agent of Lord Edward Hay. Full name not stated. Balls Park Estate Office, Hertford, Herts. 2. Lord Edward Hay. Hill Hall, Theydon Mount, Essex.	1. Land at Hill Hall.	To admit to one public right of way over the land.	Theydon Mount.	00/00/00	Deposited under Section 1 (4) of the Rights of Way Act, 1932.	link	
C/PW 108	952	Unknown.	 Derek Adlam, duly authorised by Essex Gliding Club Ltd. Hillfield Avenue, London, N8 7DS. Essex Gliding Club Ltd. Address as above. 	 Land which Essex Gliding Club Ltd. own shown edged in red on the plan attached to the Statement. Definitive Map Sheets: TL74SW, SE. Grid reference:- 575280, 241980. 	To admit to no public rights of way over the land.	Ashen; Tilbury Juxta Clare.	00/00/00	Appropriate parishes not stated, The accompanying plans serve both Statement and Statutory Declaration, Previously catalogued in ELS List under C/PW 235.	link	
C/PW 108	315	Unknown.	 Derek Adlam, duly authorised by Essex Gliding Club Ltd. Hillfield Avenue, London, 87DS. Essex Gliding Club Limited. Address as above. 	 Land edged red on the plan attached to the Statement. Definitive Map Sheets: TL74SW, SE. Grid reference:- 575280, 241980. 	To confirm the deposit of a statement and plans on an unspecified date; to admit to no additional public rights of way since.	Ashen; Tilbury Juxta Clare.	00/00/00	Appropriate parishes not stated. The accompanying plans serve both Statement and Statutory Declaration. Previously catalogued in ELS List under C/PW 235.	link	

Statement da 05/07/34 and plan.	ted
Statement da 30/12/94 and plans.	
Statutory Declaration d 30/12/94 and plans.	aloa

Page 11 of 308

C/PW 108	317	Unknown.	 Derek Adlam, duly authorised by Essex Gliding Club Limited. Hillfield Avenue, London, 8 7DS. Essex Gliding Club Ltd. Address as above. 	 Land at Ridgewell Airfield, Pannells Ash, Ashen, Sudbury, Suffolk, CO10 8JU. Definitive Map Sheets: TL74SW, SE. Grid reference:- 575280, 241980. 	To confirm the deposit of a statement and plan on 30/12/94; to admit to no additional public rights of way since.	Ashen; Tilbury Juxta Clare.	00/00/00	One appropriate parish - Tilbury Juxta Clare not stated. Previously catalogued under C/PW 235.	link
C/PW 108	316	04/01/06	 Derek Adlam, duly authorised by Essex Gliding Club Limited. Hillfield Avenue, London, N8 7DS. Essex Gliding Club Limited. Address as above. 	 Land at Ridgewell Airfield, Pannells Ash, Ashen, Sudbury, Suffolk, CO10 8JU. Definitive Map Sheets: TL74SW, SE. Grid reference:- 575280, 241980. 	To confirm the deposit of a statement and plan on 30/09/94 (<i>sic</i>); to admit to no additional public rights of way since.	Ashen; Tilbury Juxta Clare.	00/00/00	One appropriate parish - Tilbury Juxta Clare not stated. Previously catalogued under C/PW 235. The corresponding Statement is dated 30/12/94.	link
C/PW 109	106	26/06/95	 P. Woodford. Full name not stated. Upper Raypits Farm, Canewdon, Essex, SS4 3SE. M. W. Woodford. Full name not stated. Bolt Hall Farm, Canewdon, SS4 3SA. An unidentified person, Name not stated. Address as above. Sylvia M. Woodford Full name not stated. Address as above. 	 Bolt Hall Farm, Upper Raypits Farm and Shuttleworths and Moons Farm and Chamberlains Farm Ashingdon. Definitive Map Sheets: TQ89NE, SE, TQ99NW, Grid references:- 589180, 195770; 586810, 194630. 	To admit to public footpaths only.	Ashingdon; Canewdon.	00/00/00	The landholding comprises two parcels.	link
C/PW 109	107	07/07/95	 Alfred Woodford. Sylvia M. Woodford. Full name not stated. Paul Woodford. Mark Woodford. Addresses not stated. As above. 	 Bolt Hall Farm, Upper Raypits Farm and Shuttleworths and Moons Farm and Chamberlains Farm (Ashingdon). Definitive Map Sheets: TQ89NE, SE, TQ99NW, Grid references:- 589180, 195770; 	To confirm the deposit of a statement and plans on 07/06/95; to admit to no additional public rights of way since the statement dated 07/06/95; to	Ashingdon; Canewdon.	00/00/00	The permissive path referred to is used by local residents by invitation only; the route is closed on one day each year. The landholding comprises two parcels.	link

Statutory Declaration dated 20/12/99 and plan.
Statutory Declaration dated 30/12/05 and plan.
Statement dated 07/06/95 and two plans.
Statutory Declaration dated 03/07/95 and two plans together with a letter dated 03/07/95 advising the existence of a permissive path.

Page 12 of 308

· · · · · · · · · · · · · · · · · · ·			1				1	1	
				586810, 194630.	admit to one permissive footpath only over the land.				
C/PW 109	105	Unknown.	1. Mark Woodford, Paul Woodford, Partners, A & S Woodford & Sons. Mill Hatch, Bolt Hall Farm, Lark Hill Road, Canewdon, Essex, SS4 3SA. 2. As above.	 Not stated. Assumed to be Bolt Hall Farm, Upper Raypits Farm and Shuttleworths and Moons Farm and Chamberlains Farm (Ashingdon). Definitive Map Sheets: TQ89NE, SE, TQ99NW, Grid references:- 589180, 195770; 586810, 194630. 	To renew the statutory declaration submitted six years ago for the next six years.	Ashingdon; Canewdon.	00/00/00	The landholding comprises two parcels.	link
C/PW 109	437	19/08/04	 Mark Woodford. Bolt Hall Farm, Canewdon, Esssex. Paul Woodford. Upper Raypits Farm, Canewdon, Essex. As above. 	 Bolt Hall Farmland, Upper Raypits Farm, Shuttleworths, Moons Farm and Chamberlains Farm. Definitive Map Sheets: TQ89NE, SE, TQ99NW, Grid references:- 589180, 195770; 586810, 194630. 	To admit to public footpaths only.	Ashingdon; Canewdon.	00/00/00	Previously catalogued under C/PW 323. The landholding comprises two parcels.	link
C/PW 110	108	Unknown.	1. Laura Judson, Legal Administrator authorised to sign on behalf of the Woodland Trust. Autumn Park, Dysart Road, Grantham, Lincolnshire. NG31 6LL. 2. The Woodland Trust. Address as above.	 Holland Marsh, Clacton-on-Sea, Essex. Definitive Map Sheets: TM11NE, TM21NW. Grid reference:- 620075, 219530. 	To admit to no public rights of way over the land.	Frinton and Walton.	00/00/00	Appropriate parish not stated.	link

Statement comprising a letter dated 21/11/00 and plan. The plan is missing.	
Statement da 09/08/04 and plans.	
Statement da 20/12/94 and plans.	

Page 13 of 308

C/PW 110	109	Unknown.	 Wendy Higlett, Legal Administrator authorised to sign on behalf of the Woodland Trust. Address not stated. The Woodland Trust. Address not stated. 	1. Holland Mill Wood, Great Holland, Essex. 2. Definitive Map Sheets: TM11NE, TM21NW. Grid reference:- 620075, 219530.	To confirm the deposit of a statement and plan on 20/12/94; to admit to no additional public rights of way since.	Frinton and Walton.	00/00/00	Appropriate parish not stated.	link
C/PW 110	110	07/05/10	1. Averil Harold, Legal Officer authorised to sign on behalf of the Woodland Trust. Autumn Park, Dysart Road, Grantham, Lincolnshire, NG31 6LL. 2. The Woodland Trust. Address as above.	1. Holland Mill Wood, Great Holland. 2. Definitive Map Sheets: TM11NE, TM21NW. Grid reference:- 620075, 219530.	To confirm the deposit of a statutory declaration on 21/08/00; to admit to no additional public rights of way since.	Frinton and Walton.	00/00/00	Appropriate parish not stated.	link
<mark>C/PW 110</mark>	<mark>699</mark>							Now catalogued under C/PW 556.	
C/PW 111	112	Unknown.	1. Peter J. Fairs. Full name not stated. Warrens Farm, Great Tey, Colchester, Essex, CO6 1AG. 2. As above.	1. Newbarn and Brookhouse Farms, Great Tey, Essex. 2. Definitive Map Sheet: TL82NE. Grid references:- 588574, 226489; 588890, 226326; 588406, 226025; 588354, 225762.	To admit to public footpaths only; to permit the public to use the way shown brown on the plan on foot only, such use to be by way of revocable licence only, to be determined at such date as Peter J. Fairs may chose and notify to the Council.	Great Tey.	00/00/00	The landholding comprises four parcels. The plan does not show the entire landholding.	link
C/PW 111	113	Unknown.	 Peter John Fairs. Warrens Farm, Great Tey, Essex, As above. 	1. Newbarn and Brookhouse Farms, Great Tey, Essex. 2. Definitive Map Sheet: TL82NE. Grid references:- 588574, 226489; 588890, 226326; 588406, 226025; 588354, 225762.	To confirm the deposit of a statement and plan on 15/05/95; to admit to no additional public rights of way since the statement dated 14/05/95.	Great Tey.	00/00/00	The landholding comprises four parcels. The plan does not show the entire landholding.	link

Statutory Declaration d 21/08/00 and plan.	ated
Statutory Declaration d 26/04/10 and plan.	ated
Statement da 14/05/95 and plan.	ted
Statutory Declaration d 15/05/95 and plan marked "PJF".	ated

Page 14 of 308

										T
C/PW 111	116	Unknown.	1. Peter John Fairs. Warrens Farm, Great Tey, Essex, 2. As above.	1. Newbarn and Brookhouse Farms, Great Tey, Essex. 2. Definitive Map Sheet: TL82NE. Grid references:- 588574, 226489; 588890, 226326; 588406, 226025; 588354, 225762.	To confirm the deposit of a statement and plan on 15/05/95; to confirm the deposit of a statutory declaration and plan on 16/05/95; to admit to no additional public rights of way since.	Great Tey.	00/00/00	The landholding comprises four parcels. The plan does not show the entire landholding.	link	
C/PW 111	114	18/05/05	 Peter John Fairs. Warrens Farm, Great Tey, Essex, As above. 	1. Newbarn and Brookhouse Farms, Great Tey, Essex. 2. Definitive Map Sheet: TL82NE. Grid references:- 588574, 226489; 588890, 226326; 588406, 226025; 588354, 225762.	To confirm the deposit of a statement and plan on 15/05/95; to confirm the deposit of a statutory declaration and plan on 16/05/95; to confirm the deposit of a statutory declaration and plan on 17/05/00; to admit to no additional public rights of way since.	Great Tey.	00/00/00	The landholding comprises four parcels. The plan does not show the entire landholding.	link	
C/PW 111	115	24/05/10	 Peter John Fairs. Warrens Farm, Great Tey, Essex, As above. 	1. Newbarn and Brookhouse Farms, Great Tey, Essex. 2. Definitive Map Sheet: TL82NE. Grid references:- 588574, 226489; 588890, 226326; 588406, 226025; 588354, 225762.	To confirm the deposit of a statement and plan on 15/05/95; to confirm the deposit of a statutory declaration and plan on 16/05/95; to confirm the deposit of a statutory declaration and plan on 17/05/00; to confirm the	Great Tey.	00/00/00	The landholding comprises four parcels.	link	

Statutory Declaration d 16/05/00 and plan marked "PJF1".	ated
Statutory Declaration d 12/05/05 and plan marked "PJF1".	ated
Statutory Declaration d 21/05/10 and plan marked "PJF1".	ated

Page 15 of 308

				1					
					deposit of a statutory declaration and plan on 21/05/05; to admit to no additional public rights of way since.				
C/PW 112	116	Unknown.	 Stuart Mark Fox, BSc, ARICS, on behalf of the Secretary of State for Defence. Ministry of Defence, Defence Lands Service (East), Block A, Brooklands Avenue, Cambridge, CB2 2DA. The Secretary of State for Defence. Address as above. 	 Chelmsford (Pitfield House Estate). Definitive Map Sheet: TL70NW. Grid reference:- 571839, 205534. 	To admit to no public rights of way over the land.	Great Baddow.	00/00/00	Appropriate parish not stated. The document states that the land lies in Chelmsford. Accompanied by a covering letter dated 12/05/95 from the Deputy Defence Land Agent East, on behalf of the Secretary of State for Defence.	link
C/PW 113	951	15/08/95	1. J. M. Davis (Mrs.), Trustee, Coda Wildlife Trust. Full name not stated. The Cottage, Oak Hill, Wethersfield, Braintree, Essex, CM7 4AJ. 2. Coda Wildlife Trust. Address as above.	 The Brookes Reserve, Tumblers Green. Definitive Map Sheet: TL82NW. Grid reference:- 581080, 226730. 	To admit to public bridleways only.	Stisted.	00/00/00	Appropriate parish not stated. The landholding is leased to the Essex Wildlife Trust.	link
C/PW 113	117	17/08/95	 Jean M. Davis on behalf of Coda Wildlife Trust. Full name not stated. Address not stated. Coda Wildlife Trust. Address not stated. 	 The Brookes Reserve, Tumblers Green. Definitive Map Sheet: TL82NW. Grid reference:- 581080, 226730. 	To confirm the deposit of a map (with which a statement was deposited although the latter was not mentioned) on 11/08/95; to admit to no additional public rights of way.	Stisted.	00/00/00	Appropriate parish not stated. The document is printed on Essex Wildlife Trust letterhead paper.	link

Statutory Declaration dated 12/05/95 and plan.
Statement comprising a letter dated 11/08/95 and plan.
Statutory Declaration dated 15/08/95. No plan deposited.

Page 16 of 308

						·			
C/PW 114	118	Unknown.	1. Andrew Ernest	1. Land shown	To confirm that	Waltham Abbey.	0 0/00/00	Deposited under	link
			Womersley. Linton Lodge, Crescent Road, Enfield, Middlesex. 2. As above.	coloured pink on the plan attached forming part of the site of the war-damaged premises immediately to the east of the site of the Ordnance Arms Public House, Highbridge Street, Waltham Abbey. 2. Definitive Map Sheet: TL30SE. Grid reference:- 537808, 200577.	there is no intention to dedicate the land as part of the highway and that a temporary footway to be constructed over the land is not dedicated to the public.			Section 1 (3) of the Rights of Way Act, 1932.	
C/PW 115	119	Unknown.	 The Secretary, The Cannon Brewery Company Limited. St. John's Street, City of London. Name not stated, The Cannon Brewery Company Limited. Address as above. 	1. Land shown coloured pink on the plan attached forming part of the site of the war-damaged premises formerly known as the Ordnance Arms P.H., Highbridge Street, Waltham Abbey. 2. Definitive Map Sheet: TL30SE. Grid reference:- 537790, 200573.	To confirm that there is no intention to dedicate the land as part of the highway and that a temporary footway to be constructed over the land is not dedicated to the public.	Waltham Abbey.	00/00/00	Deposited under Section 1 (3) of the Rights of Way Act, 1932. The depositor has not stated their name and their signature is indecipherable.	link
C/PW 116	120	24/04/96	1. John Selby North Lewis as solicitor to and duly authorised by the Owners. Cross House, Westgate Road, Newcastle upon Tyne, NE99 1SB. 2. Thomas Aydon Bates.	 Land at Upminster. Definitive Map Sheet: Unknown. Grid reference:- unknown. 	To confirm the deposit of a statement and plan by the owners in April 1994; to confirm the deposit of a statutory declaration and plan by the	The London Borough of Havering. Not within the administrative area of Essex County Council.	00/00/00	The document states that the land lies in Upminster. There appears to be no record of the statement made in April 1994 and the statutory	Link

Statement dated 09/07/48 and plan No. 2967/2/B.
Statement dated 03/08/48 and plan No. 2967/1/B.
Statutory Declaration dated 22/04/96. No plan deposited.

Page 17 of 308

·									
			Nilston Rigg, Langley-on-Tyne, Hexham, Northumberland, NE47 5LD. Alistair Fairbairn Downie. 12 Bedford Park Mansions, The Orchard, London, W4 1JY.		owners in April 1990 and to admit to no additional public rights of way since.			declaration made in April 1990 having been received. In the absence of a plan, it is not possible to verify the location of the landholding.	
C/PW 117	121	Unknown.	1. Laura Judson, Legal Administrator, authorised to sign on behalf of the Woodland Trust. Autumn Park, Dysart Road, Grantham, Lincolnshire. NG31 6LL. 2. The Woodland Trust. Address as above.	1. Hatch Farm, Brentwood, Essex. 2. Definitive Map Sheets: TQ68NW, TQ69SW. Grid reference:- 562090, 190670.	To admit that there are ways over the land shown in red on the attached plan which have been dedicated as public highways.	Originally Brentwood. From 01/04/2003: Brentwood; Herongate and Ingrave.	00/00/00	The parish of Herongate and Ingrave was created on 01/04/03. Accompanied by a covering letter dated 15/02/96 from The Woodland Trust.	link
C/PW 118	122	Unknown.	1. Pendril Arthur Bentall. Little Wakering Wick, Great Wakering, Southend, Essex, SS3 0JL. Arthur Bentall. 156 Little Wakering Road, Great Wakering, Southend-on-Sea, Essex, SS3 0JN. 2. As above.	1. Wick Farm, Home Farm, Halfway House Farm, Mill Barn Farm, Parsonage Farm, Dam Farm and Great Wakering Common, collectively known as Little Wakering Wick. 2. Definitive Map Sheets: TQ98NW, NE, TQ99SW, SE. Grid reference:- 594390, 188650.	To admit to public footpaths only.	Barling Magna; Great Wakering.	00/00/00	Accompanied by a covering letter dated 22/12/95 from Whirledge & Nott.	link

Statement da 15/02/96 and	
plan.	
Statement da 21/12/95 and	ted
plan.	

Page 18 of 308

C/PW 118	123	22/01/96	 Pendril Arthur Bentall. Arthur Bentall. Addresses not stated. As above. 	1. Wick Farm, Home Farm, Halfway House Farm, Mill Barn, Parsonage Farm, Dam Farm and Great Wakering Common, collectively known as Little Wakering Wick. 2. Definitive Map Sheets: TQ98NW, NE, TQ99SW, SE. Grid reference:- 594390, 188650.	To confirm the deposit of a statement and plan on 21/12/95; to admit to no additional public rights of way since the statement dated 21/12/95.	Barling Magna; Great Wakering.	00/00/00	Accompanied by a covering letter dated 19/01/96 from Whirledge & Nott.	link
C/PW 118	124	16/08/04	 Pendril Arthur Bentall. Little Wakering Wick, Gt. Wakering, Essex. Arthur Bentall. 156 Little Wakering Road, Gt. Wakering, Essex. As above. 	1. Wick Farm, Home Farm, Halfway House Farm, Mill Barn Farm, Parsonage Farm, Dam Farm and Great Wakering Common, collectively known as Little Wakering Wick. 2. Definitive Map Sheets: TQ98NW, NE, TQ99SW, SE. Grid reference:- 594390, 188650.	To admit to public footpaths only.	Barling Magna; Great Wakering.	00/00/00		link
C/PW 118	125	08/05/07	 Pendril Arthur Bentall. Little Wakering Wick Farm, Gt. Wakering. Arthur Bentall. 156 Little Wakering Road, Gt Wakering Southend, Essex. As above. 	1. Wick Farm, Home Farm, Halfway House Farm, Mill Barn Farm, Parsonage Farm, Dam Farm and Great Wakering Common, collectively known as Little Waking (<i>sic</i>) Wick. 2. Definitive Map Sheets: TQ98NW, NE, TQ99SW, SE. Grid reference:- 594390, 188650.	To admit to public footpaths only.	Barling Magna; Great Wakering.	00/00/00		link

Statutory Declaration da 17/01/96 and plan.	ated
Statement da 03/08/04 and plan.	ted
Statement da 27/04/07 and plan.	ted

Page 19 of 308

C/PW 118	126	03/07/07	 Pendril Arthur Bentall. Arthur Bentall. Addresses not stated. As above. 	1. Wick Farm, Home Farm, Halfway House Farm, Mill Barn Farm, Parsonage Farm, Dam Farm and Great Wakering Common, collectively known as Little Waking (<i>sic</i>) Wick. 2. Definitive Map Sheets: TQ98NW, NE, TQ99SW, SE. Grid reference:- 594390, 188650.	To confirm the deposit of a statement and plan on 03/05/07; to admit to no additional public rights of way since the statement dated 03/05/07.	Barling Magna; Great Wakering.	00/00/00		link
C/PW 119	127	Unknown.	 Anthony Irlam. Address not stated. As above. 	 South Hall Farm Oakley Road Dovercourt Harwich. Definitive Map Sheets: TM22NW, TM23SW. Grid reference:- 623190, 229770. 	To admit to public footpaths only.	Ramsey and Parkeston.	00/00/00	Appropriate parishes not stated. The document states that the land lies in the parish of Ramsey Harwich Essex.	link
C/PW 120	128	Unknown.	 Peter Barry Woolnough, Company Secretary of Brett Gravel Ltd. St. Pauls House, Warwick Lane, London, EC4P 4BN. Brett Gravel Ltd. Address as above. 	1. Land at Little Mollands. 2. Definitive Map Sheets: TQ58SE, TQ68SW. Grid references:- 559692, 182035; 560339, 182045.	To admit to no public rights of way over the land.	Originally Thurrock. From 01/04/98: Thurrock Borough. Not within the administrative area of Essex County Council.	00/00/00	Appropriate parish not stated. Location stated to be "Ockendon" in the Register maintained by Essex Legal Services. The landholding comprises two parcels. From 01/04/98 in Thurrock Council, a Unitary Authority, so no longer within the administrative area of Essex County Council.	Link

Statutory Declaration dated 26/06/07 and plan.
Statement dated 30/07/95 and plan.
Statement dated 01/11/95 and two plans.

Page 20 of 308

C/PW 121								No documents found in Deeds Registry box or catalogued in ELS List under C/PW 121 as at 27/01/14.		
C/PW 122	129	Unknown.	 Simon J. Upton (the sole beneficiary to the 1974 P. V. Upton Settlement Trust). Full name not stated. Furness Farm, Margaretting, Ingatestone, Essex. As above. 	1. Coptfold Hall Estate, Margaretting, Ingatestone, Essex. 2. Definitive Map Sheet: TL60SE. Grid references:- 565809, 204399; 566380, 203120; 567310, 203740.	To admit to public footpaths only.	Highwood; Margaretting; Writtle.	00/00/00	Two appropriate parishes - Highwood and Writtle - not stated. The landholding comprises three parcels. The accompanying plan serves both Statement and Statutory Declaration.	link	
C/PW 122	130	Unknown.	1. Simon J. Upton (the sole beneficiary to the 1974 P. V. Upton Settlement Trust) on behalf of the 1974 P. V. Upton Settlement Trust. Full name not stated. Furness Farm, Coptfold Hall, Margaretting, Ingatestone, Chelmsford, Essex, CM4 0HB. 2. As above.	1. Coptfold Hall Estate. 2. Definitive Map Sheet: TL60SE. Grid references:- 565809, 204399; 566380, 203120; 567310, 203740.	To confirm the deposit of a statement and plan on 12/01/96; to admit to no additional public rights of way since the statement dated 12/01/96.	Highwood; Margaretting; Writtle.	00/00/00	Appropriate parishes not stated. The corresponding Statement is dated 06/02/96. The landholding comprises three parcels. The accompanying plan serves both Statement and Statutory Declaration.	link	

Statement da 06/02/96 and plan.	ted
Statutory Declaration d 12/01/96 and plan.	

Page 21 of 308

C/PW 123	131	Unknown.	1. J. B. Pallett. Full name not stated. Long Meadow, Back Lane, East Hanningfield, Chelmsford, Essex, CM3 8BL. 2. As above.	1. Long Meadow, Back Lane, East Hanningfield, Chelmsford, Essex, CM3 8BL. 2. Definitive Map Sheet: TL70SE. Grid reference:- 576730, 201094.	To admit to public footpaths only.	East Hanningfield.	00/00/00		link
C/PW 123	953	Unknown.	1. J. B. Pallett. Full name not stated. Long Meadow, Back Lane, East Hanningfield, Chelmsford, Essex, CM3 8BL. 2. As above.	 Long Meadow, Back Lane, East Hanningfield, Chelmsford, Essex, CM3 8BL. Definitive Map Sheet: TL70SE. Grid reference:- 576730, 201094. 	To confirm the deposit of a statement and plan on 07/02/96; to admit to no additional public rights of way since.	Writtle.	00/00/00		link
C/PW 124	132	Unknown.	1. C. J.Thorogood. Full name not stated. Skeggs Farm, Writtle Road, Chelmsford, Essex, CM1 3ET. 2. As above.	1. Skeggs Farm and Rollestons Farm. 2. Definitive Map Sheet: TL60NE. Grid references:- 568667, 206600; 568276, 205951; 567062, 205752; 567765, 205524; 566269, 205264; 566873, 205502; 567721, 205226.			00/00/00	The date stated on the document is 07/02/ 66 ; the corresponding Statutory Declaration confirms the date of deposit as 07/02/96. The landholding comprises seven parcels.	link
C/PW 124	955	Unknown.	1. Christopher John Thorogood. Skeggs Farm, Writtle, Chelmsford, Essex, CM1 3ET. 2. As above.	1. Skeggs Farm and Rollestons Farm. 2. Definitive Map Sheet: TL60NE. Grid references:- 568667, 206600; 568276, 205951; 567062, 205752; 567765, 205524; 566269, 205264; 566873, 205502; 567721, 205226.	To confirm the deposit of a statement and plan on 07/02/96; to admit to no additional public rights of way since.	Writtle.	00/00/00	The landholding comprises seven parcels.	link

Statement dated 17/01/96 and plan.
Statutory Declaration dated 17/01/96.
Statement dated 07/02/66 (<i>sic</i>).
Statutory Declaration dated 14/03/96.

Page 22 of 308

C/PW 125								No documents found in Deeds Registry box or catalogued in ELS List under C/PW 125 as at 27/01/14.	
C/PW 126	133	22/09/95	1. Pamela Kershaw, Clerk of the Little Baddow Parish Council authorised by them to make this statement on their behalf. "Sundown", Landisdale, Danbury, Chelmsford, Essex, CM3 4QR. 2. Little Baddow Parish Council. Address as above.	 Poors Piece, Little Baddow. Definitive Map Sheet: TL70NE. Grid reference:- 578849, 206162. 	To admit to no public rights of way over the land.	Little Baddow.	00/00/00		link
C/PW 126	954	06/10/95	1. Pamela Kershaw, Clerk of the Little Baddow Parish Council authorised by them to make this statutory declaration on their behalf. "Sundown", Landisdale, Danbury, Chelmsford, Essex, CM3 4QR. 2. Little Baddow Parish Council Address as above.	1. Poors Piece, Little Baddow. 2. Definitive Map Sheet: TL70NE. Grid reference:- 578849, 206162.	To confirm the deposit of a statement and plan on 19/09/95; to admit to no additional public rights of way since.	Little Baddow.	00/00/00		link
C/PW 127	134	Unknown.	1. William M. Rix. Full name not stated. Lodge Farm, Gt. Horkesley, Colchester. 2. As above.	1. Rookery Farm, Ridgnalls Farm, Whitepark Farm. Laurel Farm, Lodge Farm, Gt. Horkesley. 2. Definitive Map Sheets: TL92NE, TL93SE. Grid references:- 598016, 232848; 598820, 232440;	To admit to public footpaths, public bridleways and public byways only.	Boxted; Great Horkesley; Little Horkesley.	00/00/00	Two appropriate parishes - Boxted and Little Horkesley - not stated. No byways or bridleways are shown within the landholding on the accompanying	link

Statement da 19/09/95 and plan.	ted
Statutory Declaration d 03/10/95 and plan.	ated
Statement da 02/02/96 and plan titled "LODGE FAR ESTATE, GR HORKESLEY ESSEX".	RM EAT

Page 23 of 308

·									
				596864, 232158; 597387, 231939; 598580, 232010; 598272, 231292; 598594, 231128; 598322, 230573.				plan although referred to in the document. Accompanied by a covering letter dated 02/02/96 from P. G. Rix (Farms) Ltd. The landholding comprises eight parcels.	
C/PW 127	135	Unknown.	 An unidentified person, perhaps J.C. Rix. Name not stated. Lodge farm, Great Horkesley, Colchester. As above. 	1. Not stated. Assumed to be Rookery Farm, Ridgnalls Farm, Whitepark Farm, Laurel Farm, Lodge Farm, Gt. Horkesley. 2. Definitive Map Sheets: TL92NE, TL93SE. Grid references:- 598016, 232848; 598820, 232440; 596864, 232158; 597387, 231939; 598580, 232010; 598272, 231292; 598594, 231128; 598322, 230573.	To confirm the deposit of a statement and plan on 08/03/96; to admit to no additional public rights of way since.	Boxted; Great Horkesley; Little Horkesley.	00/00/00	Appropriate parishes not stated. The depositor has not stated their name and their signature is indecipherable. No plan is attached to the document. The landholding comprises eight parcels.	link
C/PW 128	136	Unknown.	 Peter Barry Woolnough, Company Secretary of Brett Gravel Ltd. Pauls House, Warwick Lane, London, EC4P 4BN. Brett Gravel Ltd. Address as above. 	1. Sandon Farm. 2. Definitive Map Sheets: TL70SW, SE. Grid references:- TL7403, TL7404, TL7503 and TL7504.	To admit to public footpaths only.	Sandon.	00/00/00	OS Grid References stated to be TL7403, TL7404, TL7503 and TL7504. No plan is attached to the document although referred to therein. In the absence of a plan, it is not possible to verify the location of the landholding.	link

Statutory Declaration d 08/03/96.	ated	
Statement da 01/11/95 and plan. The plan is missing.	ted	

Page 24 of 308

C/PW 128	783	05/01/12	 Clive Richard Sherliker, General Manager of Group Estates for Robert Brett & Sons Ltd. 150 Aldersgate Street, London, EC1A 4AB. Robert Brett & Sons Ltd. Address as above. 	1. Sandon Farm. 2. Definitive Map Sheets: TL70SW, SE. Grid references:- TL7403, TL7404, TL7503 and TL7504.	To confirm the deposit of a statement and plan on 01/11/95 and a Statutory Declaration on 11/01/02; to admit to no additional public rights of way since.	Sandon.	00/00/00	OS Grid References stated to be TL7403, TL7404, TL7503 and TL7504. In the absence of a plan, it is not possible to verify the location of the landholding.	link
C/PW 129	138	Unknown.	 I. M. Monks as a Trustee of the Hinxton Estate on behalf of himself and the other Trustees of the Hinxton Estate. Full name not stated. Address not stated. Trustees of the Hinxton Estate. Address not stated. 	1. Land edged brown on the attached map. 2. Definitive Map Sheets: TL54NW, SW. Grid references:- 551116, 245978; 551320, 244380; 551870, 244200; 550170, 243996; 550272, 243804; 550464, 243994; 550571, 244094; 550524, 243692; 550762, 243327.	To admit to public footpaths and a Road Used as a Public Path only.	Great Chesterford.	00/00/00	Appropriate parish not stated. The landholding comprises nine parcels. Accompanied by a covering letter dated 09/02/95 from Bidwells, Cambridge.	link
C/PW 129	139	Unknown.	 I. M. Monks as a Trustee of F. A. L. Robinson's 1991 Settlement on behalf of himself and the other Trustees of F. A. L. Robinson's 1991 Settlement. Full name not stated. Address not stated. Trustees of F. A. L. Robinson's 1991 Settlement. Address not stated. Address not stated. 	 Land edged brown on the attached map. Definitive Map Sheet: TL54SW. Grid reference:- 551149, 243059. 	To admit to no public rights of way over the land.	Great Chesterford.	00/00/00	Appropriate parish not stated. The attached plan shows 1 parcel of land in Great Chesterford. Accompanied by a covering letter dated 09/02/95 from Bidwells, Cambridge.	link
C/PW 129	140	Unknown.	 I. M. Monks, Bidwells, as authorised agents to F. A. L. Robinson. Full name not stated. Address not stated. F. A. L Robinson. Full name not stated. Address not stated. 	1. Land edged brown on the attached map. 2. Definitive Map Sheets: TL54NW, SW. Grid references:- 551480, 244770; 550683, 243476; 551670, 243710;	To admit to public footpaths only.	Great Chesterford.	00/00/00	Appropriate parish not stated. The landholding comprises six parcels. Accompanied by a covering letter dated 09/02/95 from Bidwells,	link

Statutory Declaration dated 04/01/12. No plan deposited.
Statement dated 10/02/95 and plan titled "THE HINXTON ESTATE".
Statement dated 10/02/95 and plan titled "GRAZING AT GREAT CHESTERFORD ".
Statement dated 10/02/95 and plan titled "MILL & DELL`S FARMS GREAT CHESTERFORD ".

Page 25 of 308

				551143, 243126; 551286, 243089; 551390, 242988.				Cambridge.	
<mark>C/PW 130</mark>	None							Now catalogued under C/PW 245.	
C/PW 131								No documents found in Deeds Registry box or catalogued in ELS List under C/PW 131 as at 27/01/14.	
C/PW 132	141	Unknown.	1. Christine Hamilton (C. E. Hamilton (Mrs)). Hannah`s, Onslow Green, Barnston, Dunmow, Essex, CM6 3PP. 2. As above.	 Land from the A130 road to the bridleway (as indicated approximately, in red, on the enclosed map). Definitive Map Sheet: TL61NW. Grid reference:- 564663, 219716. 	To admit to no public rights of way over the land.	Barnston.	00/00/00	Identified as OS Parcel 6673 on the accompanying plan.	link
C/PW 133	142	07/06/96	 John Wootton for Bidwells on behalf of A. D. R. Micklem. Address not stated. A. D. R. Micklem. Full name not stated. Address not stated. 	1. The land edged green on the attached map. 2. Definitive Map Sheets: TL61NE, SE, TL71SW. Grid references:- 568160, 214840; 569020, 214570; 567570, 213980; 569210, 213950; 569460, 214260; 569860, 214110; 570830, 214740; 570524, 213900; 570627, 213905; 570705, 214022; 572040, 214130; 567390, 212800; 568570, 213110; 567980, 212370; 568440, 212370; 569048, 212440;	To admit to public footpaths and public bridleways only.	Broomfield; Chignall; Great Waltham; Little Waltham; Pleshey.	00/00/00	Appropriate parishes not stated. The landholding comprises twenty parcels.	link

Statement comprising a letter dated 11/01/05 and plan.	
Statement da 05/06/96 and plan titled "LANGLEYS ESTATE".	ted

Page 26 of 308

				567720, 212160; 568550, 211970; 569586, 213171; 570772, 213133.					
C/PW 133	154	27/08/96	1. Alexander Micklem, Chatham Hall. Full address not stated. 2. As above.	1. The Langleys Estate. 2. Definitive Map Sheets: TL61NE, SE, TL71SW. Grid references:- 568160, 214840; 569020, 214570; 567570, 213980; 569210, 213950; 569460, 214260; 569860, 214110; 570830, 214740; 570524, 213900; 570627, 213905; 570705, 214022; 572040, 214130; 567390, 212800; 567980, 212370; 568440, 212370; 568440, 212370; 568440, 212370; 569048, 212440; 567720, 212160; 568550, 211970; 569586, 213171; 570772, 213133.	To confirm the deposit of a statement and plan on 05/06/96; to admit to no additional public rights of way since.	Broomfield; Chignall; Great Waltham; Little Waltham; Pleshey.	00/00/00	Appropriate parishes not stated. Previously catalogued under C/PW 140. One parcel of land shown edged green on the plan accompanying the Statement dated 05/06/96 is not so shown on the plan accompanying this Statutory Declaration. The landholding comprises nineteen parcels.	Link
C/PW 133	256	05/08/98	1. Sarah Caroline Georgiana Micklem. Langleys, Great Waltham, Chelmsford, Essex, CM2 1AH. 2. As above.	1. Langleys Estate, Great Waltham, Chelmsford, Essex, CM2 1AH. 2. Definitive Map Sheets: TL61NE, SE, TL71NW, SW. Grid references:- 569100, 214870; 569462, 215206; 569564, 215128; 570840, 214730; 571840, 214370; 570150, 213730; 570490, 214350; 570490, 214330; 570860, 213810; 571180, 213390; 568980, 213250; 569780, 212870;	To confirm the deposit of a statement and plan on 22/06/98; to admit to no additional public rights of way since.	Broomfield; Great Waltham; Little Waltham.	00/00/00	Two appropriate parishes - Broomfield and Little Waltham - not stated. Previously catalogued under C/PW 196. The landholding comprises sixteen parcels.	link

Statuto Declara 12/07/9 plan.	ation d 96 and	ated
Statuto Declar 28/07/9 plan.	ation d	ated

Page 27 of 308

				570680, 212920; 568930, 212750; 570190, 212320; 569560, 212010.					
C/PW 133	720	31/08/10	1. Sarah Caroline Georgiana Micklem. Langleys, Great Waltham, Chelmsford, CM3 1AH. 2. As above.	1. The Langleys Estate. 2. Definitive Map Sheets: TL61NE, SE, TL71NW, SW. Grid references:- 569100, 214870; 569462, 215206; 569564, 215128; 570840, 214730; 571840, 214730; 570150, 213730; 570490, 214350; 571150, 214330; 570860, 213810; 571180, 213390; 568980, 213250; 569780, 212870; 570680, 212920; 568930, 212750; 570190, 212320; 569560, 212010.	To admit to public footpaths and public byways only.	Broomfield; Great Waltham; Little Waltham.	00/00/00	The landholding comprises sixteen parcels.	link
C/PW 133	759	19/05/11	 Sarah Caroline Georgiana Micklem. Address not stated. As above. 	1. Langleys, Great Waltham, Essex. 2. Definitive Map Sheets: TL61NE, SE, TL71NW, SW. Grid references:- 569100, 214870; 569462, 215206; 569564, 215128; 570840, 214730; 571840, 214370; 570150, 213730; 570490, 214350; 570490, 214350; 571150, 213300; 570860, 213810; 571180, 213390; 568980, 212870; 569780, 212870; 570680, 212920; 568930, 212750; 570190, 212320; 569560, 212010.	To confirm the deposit of a statement and plan on 27/08/10; to admit to no additional public rights of way since.	Broomfield; Great Waltham; Little Waltham.	00/00/00	Appropriate parishes not stated. The landholding comprises sixteen parcels.	link

Statement da 27/08/10 and plan.	ted
Statutory Declaration d 17/05/11 and plan.	ated

Page 28 of 308

	4 4 0	Intraction	1 John Emant Faula	1 Charfield LI-	To odmit to multi-	Drophysod	00/00/00		- امنا
C/PW 134	143	Unknown.	1. John Ernest Fowler. Crown Farm, London Road, Romford, Essex. George Ronald Capel Cure. Blake Hall,Ongar, Essex, CM5 0DG. Robert Felix Erith. Shrubs Farm, Lamarsh, Bures, Essex, CO8 5EA. 2. As above.	1. Shenfield Hall Estate, Brentwood, Essex. 2. Definitive Map Sheets: TQ59NE, TQ69NW. Grid references:- 561540, 197460; 561080, 196020; 560280, 195480; 560772, 195442; 562580, 196380.	To admit to public footpaths only.	Brentwood; Doddinghurst; Mountnessing.	00/00/00	One appropriate parish - Doddinghurst - not stated. The landholding comprises five parcels.	link
C/PW 134	144	Unknown.	1. John Ernest Fowler. Crown Farm, London Road, Romford, Essex. George Ronald Capel Cure. Blake Hall, Ongar, Essex, CM5 0DG. Robert Felix Erith. Shrubs Farm, Lamarsh, Bures, Essex, CO8 5EA. 2. As above.	1. Shenfield Hall Estate, Brentwood, Essex. 2. Definitive Map Sheets: TQ59NE, TQ69NW. Grid references:- 561540, 197460; 561080, 196020; 560280, 195480; 560772, 195442; 562580, 196380.	To confirm the deposit of a statement and plan on 18/02/97; to admit to no additional public rights of way since the statement dated 07/02/97.	Brentwood; Doddinghurst; Mountnessing.	00/00/00	Two appropriate parishes - Doddinghurst and Mountnessing - not stated. The landholding comprises five parcels.	link
C/PW 135	146	Unknown.	 David Morris Camp. Roydon Lea Farm, Harlow, Essex. As above. 	1. Roydon Lea Farm. 2. Definitive Map Sheet: TL41SW. Grid references:- 542930, 211200; 542550, 210730.	To admit to public footpaths only.	Harlow.	00/00/00	The document states that the land lies in the parish of Little Parndon, Harlow. The landholding comprises two parcels.	link
C/PW 135	145	Unknown.	 David Morris Camp. Address not stated. As above. 	1. Roydon Lea Farm. 2. Definitive Map Sheet: TL41SW. Grid references:- 542930, 211200;	To confirm the deposit of a statement and plan on 14/10/96; to admit to no	Harlow.	00/00/00	Appropriate parish not stated. The landholding comprises two parcels.	link

Statement da 07/02/97 and plan.	ted	
Statutory Declaration d 22/01/98 and plan marked "FCE1".	ated	
Statement da 14/10/96 and plan.	ted	
Statutory Declaration a plan dated 16/10/96. The plan is	nd	

Page 29 of 308

			1				1	Newland	
				542550, 210730.	additional public rights of way since the statement dated 14/10/96.			No plan is attached to the document although referred to therein.	
<mark>C/PW 136</mark>	<mark>155</mark>							Now catalogued under C/PW 141.	
C/PW 137	148	Unknown.	 Roger Francis Hart, Director, Great Cowbridge Grange Farm Limited. Address not stated. Great Cowbridge Grange Farm Limited. Address not stated. 	1. Great Cowbridge Grange Farm Limited. 2. Definitive Map Sheets: TQ 69NW, NE, SE. Grid references:- 565833, 195044; 565572, 195672.	To admit to public footpaths only.	Originally Brentwood; Billericay. From 01/04/2003: Billericay; Mountnessing.	00/00/00	Parish boundary change between Brentwood and Mountnessing on 01/04/03. Accompanied by a covering letter dated 21/03/96 from Capstick Dale & Partners, Solicitors, Hornchurch, together with two additional copies of the plan. The landholding comprises two parcels. The accompanying plan serves both Statement and Statutory Declaration.	link
C/PW 137	149	Unknown.	 Roger Francis Hart. Great Cowbridge Grange Farm, London Road, Billericay, Essex, CM12 9HR. Great Cowbridge Grange Farm Limited. Address as above. 	1. Great Cowbridge Grange Farm, London Road, Billericay. 2. Definitive Map Sheets: TQ 69NW, NE, SE. Grid references:- 565833, 195044; 565572, 195672.	To confirm the deposit of a statement and plan on 07/03/96; to admit to no additional public rights of way since.	Originally Brentwood; Billericay. From 01/04/2003: Billericay; Mountnessing.	00/00/00	Previously catalogued under C/PW 138. Parish boundary change between Brentwood and Mountnessing on 01/04/03. The landholding comprises two parcels. The accompanying plan serves both Statement and Statutory Declaration.	link

<mark>missing.</mark>	
Statement da	ted
07/03/96 and	
plan.	
Statutory	
Declaration d	ated
07/03/96.	

Page 30 of 308

							-		-
C/PW 138	149							Now catalogued under C/PW 137.	
C/PW 139	150	30/06/97	 Roger Michael Kingston, Trustee of Edward Kingston Deceased. 44A St Georges Drive, London, SW1V 4BT. Charles William Kingston, Trustee of Edward Kingston Deceased. Portinscale Road, London, SW15 2HZ. Anthony Charles Kingston, Trustee of Edward Kingston Deceased. The Weald, Pebble Hill Road, Betchworth, Surrey. Edward Norman Kingston, Trustee of Edward Kingston Deceased. Great Wheatley Farm, Rayleigh, Essex, SS6 7AR. As above. 	1. Great Wheatley. 2. Definitive Map Sheets: TQ79SE, TQ89SW. Grid reference:- 579309, 190707.	To admit to public footpaths only.		00/00/00	Accompanied by a covering letter dated 25/06/97 from Whirledge & Nott, Rochford.	link
C/PW 139	151	03/02/99	 An unidentified person, Trustee of Edward Kingston Deceased. Name not stated. Address not stated. W. Kingston, Trustee of Edward Kingston Deceased. Full name not stated. Address not stated. 	1. Great Wheatleys. 2. Definitive Map Sheets: TQ79SE, TQ89SW. Grid reference:- 579309, 190707.	To confirm the deposit of a statement and plan on 27/06/97; to admit to no additional public rights of way since the statements dated 07/05/97, 13/05/97 and	Rayleigh.	00/00/00	Appropriate parish not stated. One of the depositors has not stated their name and their signature is indecipherable.	link

Statement da 15/05/97 and plan.	ted
Statutory Declaration d 15/01/99 and plan.	ated

Page 31 of 308

			 E. N. Kingston, Trustee of Edward Kingston Deceased. Full name not stated. Address not stated. 2. As above. 		<u>15/05/97.</u>				
C/PW 139	152	14/05/07	1. An unidentified person, Trustee of Edward Kingston Deceased. Name not stated. The Weald, Pebble Hill Road, Betchworth, Surrey. RH3 7BP. Simon Kingston, Trustee of Edward Kingston Deceased. 26 Cromwell Road, Little Dunmow, Essex, CM6 3GE. An unidentified person, Trustee of Edward Kingston Deceased. Name not stated. 29 High Street, Alconbury, Huntingdon, PE28 4DS An unidentified person, Trustee of Edward Kingston Deceased. Name not stated. 29 High Street, Alconbury, Huntingdon, PE28 4DS An unidentified person, Trustee of Edward Kingston Deceased. Name not stated. 2 Gilbert Close, Rayleigh, Essex, SS6 8QR. 2. As above.	1. Great Wheatley. 2. Definitive Map Sheets: TQ79SE, TQ89SW. Grid reference:- 579309, 190707.	To admit to public footpaths only.	Rayleigh.	00/00/00	Some of the depositors have not stated their names and their signatures are indecipherable.	link
C/PW 139	153	14/08/07	1. A. C. E. Kingston, Trustee of Edward Kingston Deceased. Full name not stated. Address not stated. S. N. Kingston, Trustee of Edward Kingston Deceased.	1. Great Wheatley. 2. Definitive Map Sheets: TQ79SE, TQ89SW. Grid reference:- 579309, 190707.	To confirm the deposit of a statement and plan on 05/05/07; to admit to no additional public rights of way since the	Rayleigh.	00/00/00	Appropriate parish not stated. The Statutory Declaration mentions bridleways yet none are shown within the	Link

Statement da 05/05/07 and plan.	ted
Statutory Declaration d 31/07/07 and plan.	ated

Page 32 of 308

			Full name not stated. Address not stated. M. Kingston, Trustee of Edward Kingston Deceased. Full name not stated. Address not stated. D. J. Kingston, Trustee of Edward Kingston Deceased. Full name not stated. Address not stated. 2. As above.		statement dated 05/05/07.			landholding on the accompanying plan nor mentioned in the corresponding Statement.	
C/PW 140	<mark>154</mark>							Now catalogued under C/PW 133.	
C/PW 141	156	Unknown.	 C. R. Boyle, Trustee, Bradwell Estate. Full name not stated. R. A. Deakin, Trustee, Bradwell Estate. Full name not stated H. B. Walrond, Trustee, Bradwell Estate. Full name not stated. C/o Strutt & Parker, Coval Hall, Chelmsford, Essex, CM1 2QF. As above. 	1. Bradwell Estate. 2. Definitive Map Sheet: TL82SW. Grid references:- 581340, 222690; 582160, 222140; 581020, 222360; 581490, 222120; 581890,221630; 580920, 221470; 580240, 221510.	To admit to public footpaths only.	Bradwell.	00/00/00	The landholding comprises seven parcels. Accompanied by a covering letter dated 17/10/96 from Strutt & Parker, Chelmsford.	link
C/PW 141	155	Unknown.	 Caroline Rachel Boyle. Address not stated. Robina Anne Deakin. Address not stated. Humphrey Bill Walrond. Address not stated. As above. 	1. Land shown edged red on the plan attached to this declaration. 2. Definitive Map Sheet: TL82SW. Grid references:- 581340, 222690; 582160, 222140; 581020, 222360; 581490, 222120; 581890,221630; 580920, 221470; 580240, 221510.	To confirm the deposit of a statement and plan on 17/10/96; to admit to no additional public rights of way since.	Bradwell.	00/00/00	Appropriate parish not stated. Previously catalogued under C/PW 136. The accompanying plans serve both Statement and Statutory Declaration. The landholding comprises seven parcels.	link

Statement da 09/10/96 and plan marked ' Bradwell Esta Footpaths" ar "B015-1".	'The ite -
Statutory Declaration da 28/01/97 and plan marked ' Bradwell Esta Footpaths" ar "B015-1".	'The ite -

Page 33 of 308

C/PW 141	158	Unknown.	 Caroline Rachel Boyle. Address not stated. Paul George Deakin. Address not stated. Humphrey Bill Walrond. Address not stated. Paul Jonathan Fosh. Address not stated. A above. 	1. The Bradwell Estate, Braintree, Essex. 2. Definitive Map Sheet: TL82SW. Grid references:- 581340, 222690; 582160, 222140; 580530, 222860; 581020, 222360; 581490, 222120; 581890, 221630; 580920, 221470; 580240, 221510.	To confirm the deposit of a statement and plan on 17/10/96; to admit to no additional public rights of way since the statements dated 17/10/96 and 09/09/02; to admit to no additional public rights of way since.	Bradwell.	00/00/00	Appropriate parish not stated. The landholding comprises eight parcels.	link
C/PW 141	157	Unknown.	 Caroline Rachel Boyle. Address not stated. Robina Anne Deakin. Address not stated. Humphrey Bill Walrond. Address not stated. Paul Jonathan Fosh. Address not stated. A above. 	1. Land shown edged red on the plan attached to the declaration. 2. Definitive Map Sheet: TL82SW. Grid references:- 581340, 222690; 582160, 222140; 580530, 222860; 581020, 222360; 581490, 222120; 581890, 221630; 580920, 221470.	To confirm the deposit of a statement and plan on 17/10/96; to admit to no additional public rights of way since.	Bradwell.	00/00/00	Appropriate parish not stated. The landholding comprises seven parcels.	link
C/PW 142	159	Unknown.	 J. W. Robinson. Full name not stated. Canewdon Hall, Canewdon, Essex. As above. 	1. Three Ashes Farm. 2. Definitive Map Sheets: TQ88NE, TQ89SE. Grid reference:- 587911, 189842.	To admit to public footpaths only.	Rochford.	00/00/00	Previously catalogued in ELS List under C/PW 143.	link
C/PW 142	160	Unknown.	 John Walter Robinson. Address not stated. As above. 	1. Three Ashes Farm. 2. Definitive Map Sheets: TQ88NE, TQ89SE. Grid reference:- 587911, 189842.	To confirm the deposit of a statement and plan on 03/04/97; to admit to no additional public rights of way since the statement dated 01/04/97.	Rochford.	00/00/00	Previously catalogued under C/PW 143.	link

Statutory Declaration dated 26/06/07 and plan.
Statutory Declaration dated 19/09/02 and plan titled "The Bradwell Estate".
Statement dated 01/04/97 and plan.
Statutory Declaration dated 11/04/97 and plan.

Page 34 of 308

C/PW 142	161	28/01/08	1. Sally Anne Stokes. Lower Whyburns Farm, Daws Heath Road, Rayleigh, Essex, SS6 7NP. 2. As above.	1. Three Ashes. 2. Definitive Map Sheets: TQ88NE, TQ89SE. Grid reference:- 587911, 189842.	footpaths only.	Rochford.	00/00/00	Previously catalogued under C/PW 143.	link
C/PW 142	163	09/05/08	 Sally Anne Stokes. Address not stated. As above. 	1. Three Ashes Farm. 2. Definitive Map Sheets: TQ88NE, TQ89SE. Grid reference:- 587911, 189842.	To confirm the deposit of a statement and plan on 23/01/08; to admit to no additional public rights of way since the statement dated 23/01/08.	Rochford.	00/00/00	Previously catalogued under C/PW 143.	link
C/PW 143	<mark>159</mark>							Now catalogued under C/PW 142 and was so catalogued in the Deeds Registry.	
C/PW 143	<mark>160</mark>							Now catalogued under C/PW 142.	
C/PW 143	<mark>161</mark>							Now catalogued under C/PW 142.	
C/PW 143	<mark>162</mark>							Document missing as at 06/02/14.	
C/PW 143	<mark>163</mark>							Now catalogued under C/PW 142.	
C/PW 144	164	Unknown.	1. Mary Anne Hughes. Mill House, Layer de la Haye, Colchester, Essex, CO2 OJZ 2. As above.	1. Mill Field. 2. Definitive Map Sheet: TL92SE. Grid reference:- 598175, 220416.	To admit to public footpaths only.	Layer de la Haye.	00/00/00		link

Statement da 23/01/08 and plan.	ted
Statutory Declaration d 02/05/08 and plan.	ated
Statutory Declaration da 05/12/07?	ated
Statement da 01/03/97 and plan.	ted

Page 35 of 308

C/PW 144	209	Unknown.	 Mary Anne Hughes. Address not stated. As above. 	1. Mill Field. 2. Definitive Map Sheet: TL92SE. Grid reference:- 598175, 220416.	To confirm the deposit of a statement and plan on 11/04/97; to admit to no additional public rights of way since the statement dated 01/03/97.	Layer de la Haye.	00/00/00	Previously catalogued under C/PW 171.	link
C/PW 144	423	19/01/04	1. Mrs M. A. Hughes. Full name not stated. Mill House, Layer de la Haye, Colchester, CO2 OJZ. 2. As above.	1. Mill Field. 2. Definitive Map Sheet: TL92SE. Grid reference:- 598175, 220416.	To admit to public footpaths and public bridleways only.	Layer de la Haye.	00/00/00	Previously catalogued under C/PW 314.	link
C/PW 144	424	Unknown.	 Mary Anne Hughes. Address not stated. As above. 	1. Mill Field. 2. Definitive Map Sheet: TL92SE. Grid reference:- 598175, 220416.	To confirm the deposit of a statement and plan on 15/01/04; to admit to no additional public rights of way since the statement dated 09/01/04.	Layer de la Haye.	00/00/00	Appropriate parish not stated. Previously catalogued under C/PW 314.	link
C/PW 144	941	30/09/13	 Mary Anne Hughes. Address not stated. As above. 	1. Mill Field, Layer de la Haye, Colchester, Essex. 2. Definitive Map Sheet: TL92SE. Grid reference:- 598175, 220416.	To confirm the deposit of a statement and plan on 15/01/04; to confirm the deposit of a statutory declaration and plan dated 15/04/04 on 20/04/04; to admit to no additional public rights of way since the statement dated 15/01/04 and the statutory declaration dated 15/04/04.	Layer de la Haye.	00/00/00		link

Statutory Declaration d 10/08/97 and plan.	ated
Statement da 09/01/04 and plan.	ted
Statutory Declaration d 15/04/04 and plan.	ated
Statutory Declaration d 25/09/13 and plan.	ated

Page 36 of 308

		•		•		-	-		
C/PW 145	165	Unknown.	 Barrie Nigel Hughes, Mill House, Layer de la Haye, Colchester, Essex, CO2 OJZ. Freda Joan Hughes. Byways, High Road, Layer de la Haye, Colchester, Essex. As above. 	1. Mill House. 2. Definitive Map Sheet: TL92SE. Grid reference:- 597947, 220657.	To admit to public footpaths only.	Colchester; Layer de la Haye.	00/00/00	Accompanied by a covering letter dated 11/04/97 from Whirledge & Nott, Rochford.	link
C/PW 146	168	Unknown.	1. Barrie Nigel Hughes as Managing Director of Layer Mills Ltd. Mill House, Layer de la Haye, Colchester, Essex, CO2 OJ2. 2. Layer Mills Ltd. Address as above.	 Layer Mills Mushroom Farm. Definitive Map Sheet: TL92SE. Grid reference:- 598107, 220,683. 	To admit to public footpaths only.	Colchester.	00/00/00	Appropriate parish not stated. The document states that the land lies in the parish of Layer de la Haye.	link
C/PW 146	169	Unknown.	 Barrie Nigel Hughes as Managing Director of Layer Mills Limited. Address not stated. Layer Mills Ltd. Address not stated. 	1. Layer Mills Mushroom Farm. 2. Definitive Map Sheet: TL92SE. Grid reference:- 598107, 220,683.	To confirm the deposit of a statement and plan on 11/04/97; to admit to no additional public rights of way since the statement dated 05/03/97.	Colchester.	00/00/00	Appropriate parish not stated.	link
C/PW 146	166	Unknown.	 B. N. Hughes, Managing Director of the land known as Layer Mills Mushroom Farm. Full name not stated. Mill House, Layer de la Haye, Colchester, CO2 OJ2. As above. 	1. Layer Mills Mushroom Farm. 2. Definitive Map Sheet: TL92SE. Grid reference:- 598107, 220,683.	To admit to public footpaths and public bridleways only.	Colchester.	00/00/00	Appropriate parish not stated. The document states that the land lies in the parish of Layer de la Haye.	link

Statement da 05/03/97 and plan.	
Statement da 05/03/97 and plan.	ted
Statutory Declaration d 10/08/97 and plan.	
Statement da 09/01/04 and plan.	ted

Page 37 of 308

C/PW 146	167	Unknown.	 Barrie Nigel Hughes as Managing Director of Layer Mills Ltd. Address not stated. Layer Mills Ltd. Address not stated. 	1. Layer Mills Mushroom Farm. 2. Definitive Map Sheet: TL92SE. Grid reference:- 598107, 220,683.	To confirm the deposit of a statement and plan on 15/01/04; to admit to no additional public rights of way since the statement dated 09/01/04.	Colchester.	00/00/00	Appropriate parish not stated.	link
C/PW 146	940	30/09/13	 Barrie Nigel Hughes, as Managing Director of Layer Mills Limited. Address not stated. Layer Mills Ltd. Address not stated. 	1. Layer Mills Mushroom Farm, Layer de la Haye, Colchester, Essex. 2. Definitive Map Sheet: TL92SE. Grid reference:- 598107, 220,683.	To confirm the deposit of a statement and plan on 15/01/04; to confirm the deposit of a statutory declaration and plan dated 15/04/04 on 20/04/04; to admit to no additional public rights of way since the statement dated 15/01/04 and the statutory declaration dated 15/04/04.	Colchester.	00/00/00		link
C/PW 147	170	07/04/97	 Wendy Higlett, Legal Administrator authorised to sign on behalf of the Woodland Trust. Autumn Park, Dysart Road, Grantham, Lincolnshire, NG31 6LL. The Woodland Trust. Address as above. 	 Land at Little Wheatleys Chase, Rayleigh, Essex. Definitive Map Sheet: TQ79SE. Grid reference:- 578803, 191072. 	To admit to public footpaths only.	Rawreth; Rayleigh.	00/00/00	One appropriate parish - Rawreth - not stated.	link
C/PW 147	171	30/01/03	 Sarah Priestman, Trainee Land Agent authorised to sign on behalf of the Woodland Trust. Address not stated. The Woodland Trust. 	1. Wheatley Wood, Rayleigh, Essex. 2. Definitive Map Sheet: TQ79SE. Grid references:- 578375, 191306; 579151, 190955.	To confirm the deposit of a statement and plan on 02/04/97; to admit to no additional public rights of way	Rawreth; Rayleigh.	00/00/00	One appropriate parish - Rawreth - not stated. The corresponding Statement is dated 02/04/97,	Link

Statutory Declaration d 15/04/04 and plan.	ated
Statutory Declaration d 25/09/13 and plan.	ated
Statement da 02/04/97 and plan.	ted
Statutory Declaration da 27/01/03 and plan.	ated

Page 38 of 308

·				1		a	r	1	1
			Address not stated.		since the statement dated 14/02/97 (<i>sic</i>) other than those footpaths marked on the plan accompanying this declaration.			not 14/02/97. The landholding comprises two parcels.	
C/PW 147	882	14/12/12	 Averil Harold, Legal Officer authorised to sign on behalf of the Woodland Trust. Kempton Way, Grantham, Lincolnshire, NG31 6LL. The Woodland Trust. Address as above. 	1. Wheatley Wood, Rayleigh. 2. Definitive Map Sheet: TQ79SE. Grid references:- 578375, 191306; 579151, 190955.	To confirm the deposit of a statutory declaration and plan on 27/01/03; to admit to no additional public rights of way since the statutory declaration dated 27/01/03 other than those footpaths marked on the plan accompanying this declaration.	Rawreth; Rayleigh.	00/00/00	One appropriate parish - Rawreth - not stated. Accompanied by a copy of a covering letter dated 11/12/12 from The Woodland Trust to Essex County Council. Copy documents filed as original documents missing. The landholding comprises two parcels.	Link
C/PW 148	172	17/05/96	1. David Willliam Salmon. Mrs Annie Paterson Salmon. Slough Farm, Ardleigh, Colchester, Essex, CO7 7RX. 2. As above.	 Little Bromley Hall Farm. Definitive Map Sheet: TM02NE. Grid reference:- 608620, 227900. 	To admit to public footpaths only.	Great Bromley; Little Bromley.	00/00/00		link
C/PW 149	177	Unknown.	1. George R. Wright. Full name not stated. Admirals Farm Office, Admirals Farm, Heckfords Road, Great Bentley, Essex, CO7 8RS. 2. As above.	 The land shown edged red on the attached plan, assumed to be Admirals Farm. Definitive Map Sheet: TM12SW. Grid reference:- 611860, 222530. 	To admit to public footpaths only.	Great Bentley.	00/00/00	One plan serves both Statement and Statutory Declaration.	link

Statutory Declaration d 07/12/12 and plan.	ated
Statement da 14/05/96 and plan.	ted
Statement da 01/07/92 and plan marked "G.R.W.1".	ted

Page 39 of 308

									
C/PW 149	178	Unknown.	1. George Robert Wright. Admirals Farm Office, Admirals Farm, Heckfords Road, Great Bentley, Essex, CO7 8RS. 2. As above.	1. Admirals Farm. 2. Definitive Map Sheet: TM12SW. Grid reference:- 611860, 222530.	To confirm the deposit of a statement and plan on 02/07/92; to admit to no additional public rights of way since.	Great Bentley.	00/00/00	One plan serves both Statement and Statutory Declaration.	link
C/PW 149	174	Unknown.	1. George Robert Wright. Admirals Farm Office, Admirals Farm, Heckfords Road, Great Bentley, Essex, CO7 8RS. 2. As above.	1. Admirals Farm. 2. Definitive Map Sheet: TM12SW. Grid reference:- 611860, 222530.	To confirm the deposit of a statement and plan on 01/07/92 and a statutory declaration and plan on 02/07//92; to admit to no additional public rights of way since 01/07/92.	Great Bentley.	00/00/00	No plan is attached to the document although referred to therein.	link
C/PW 149	175	Unknown.	1. George R. Wright. Full name not stated. Admirals Farm Office, Admirals Farm, Heckfords Road, Great Bentley, Essex, CO7 8RS. 2. As above.	 The land shown edged red on the attached plan, assumed to be Admirals Farm. Definitive Map Sheet: TM12SW. Grid reference:- 611860, 222530. 	To admit to public footpaths only.	Great Bentley.	00/00/00		link
C/PW 149	176	Unknown.	1. George Robert Wright. Admirals Farm Office, Admirals Farm, Heckfords Road, Great Bentley, Essex, CO7 8RS. 2. As above.	1. Admirals Farm. 2. Definitive Map Sheet: TM12SW. Grid reference:- 611860, 222530.	To confirm the deposit of a statement and plan on 01/07/92 and a statutory declaration and plan on 02/07//92; to admit to no additional public rights of way since 01/07/92. To confirm the deposit of a Statutory Declaration and plan on 14/01/97; to admit to no	Great Bentley.	00/00/00		link

Statutory Declaration d 02/07/92 and plan marked "G.R.W.1".	ated
Statutory Declaration d 14/01/97 and plan. The plan is missing.	ated
Statement da 07/05/03 and plan marked "GRW, A".	ted
Statutory Declaration d 08/05/03 and plan.	ated

Page 40 of 308

					additional public rights of way since; to confirm the deposit of a statement and plan dated 07/05/03; to admit to no additional public rights of way since 08 July 2003 (<i>sic</i>).				
C/PW 150								No documents catalogued in ELS List under this reference number as at 20/12/13.	
C/PW 151								No documents catalogued in ELS List under this reference number as at 20/12/13.	
C/PW 152						_		No documents catalogued in ELS List under this reference number as at 20/12/13.	
C/PW 153	180	Unknown.	 J. W. Robinson. Full name not stated. Canewdon Hall, Canewdon, Essex; P. W. Robinson. Full name not stated. Betts Farm, Lower Road, Hockley, Essex. As above. 	1. Temple Farm. 2. Definitive Map Sheet: TQ88NE. Grid reference:- 588190, 188830.	To admit to public footpaths only.	Sutton.	00/00/00		link
C/PW 153	179	Unknown.	 John Walter Robinson. Paul William Robinson. Address not stated. As above. 	1. Temple Farm. 2. Definitive Map Sheet: TQ88NE. Grid reference:- 588190, 188830.	To confirm the deposit of a statement dated 01/04/97 and plan on 03/04/97; to admit to no additional public	Sutton.	00/00/00	Appropriate parish not stated.	link

Statement da 01/04/97 and plan.	ted
Statutory Declaration d 11/04/97 and plan.	ated

Page 41 of 308

			1			1			
					rights of way since.				
C/PW 153	181	28/01/08	1. John Walter Robinson. Canewdon Hall Farm, Canewdon, Rochford, Essex, SS4 3QW. Paul William Robinson. Betts Farm, Lower Road, Hockley, Essex, SS5 5LR. 2. As above.	1. Temple Farm. 2. Definitive Map Sheet: TQ88NE. Grid reference:- 588190, 188830.	To admit to public footpaths only.	Sutton.	00/00/00		link
C/PW 153	182	24/04/08	1. John Walter Robinson. Canewdon Hall Farm, Canewdon, Rochford, Essex, SS4 3QW; Paul William Robinson. Betts Farm, Lower Road, Hockley, Essex, SS5 5LR. 2. As above.	1. Temple Farm. 2. Definitive Map Sheet: TQ88NE. Grid reference:- 588190, 188830.	To confirm the deposit of a statement dated 23/01/08 and plan on 23/01/08; to admit to no additional public rights of way since.	Sutton.	00/00/00	Appropriate parish not stated.	link
C/PW 154	183	Unknown.	 Wendy Higlett, Legal Administrator authorised to sign on behalf of the Woodland Trust. Autumn Park, Dysart Road, Grantham, Lincolnshire, NG31 6LL. The Woodland Trust. Address as above. 	 Land at Lower Wyburns Chase, Rayleigh, Essex. Definitive Map Sheet: TQ88NW. Grid reference:- 581197, 189619. 	To admit to no public rights of way over the land.	Rayleigh.	00/00/00		link

Statement da 23/01/08 and plan.	ted
Statutory Declaration d 11/04/08 and plan.	ated
Statement da 02/04/97 and plan.	ted

Page 42 of 308

C/PW 154	184	Unknown.	 Sarah Priestman, Trainee Land Agent authorised to sign on behalf of the Woodland Trust. Address not stated. The Woodland Trust. Address not stated. 	 Lower Wyburns, Rayleigh, Essex. Definitive Map Sheet: TQ88NW. Grid reference:- 581197, 189619. 	To confirm the deposit of a statement and plan on 02/04/97; to admit to no additional public rights of way since the statement dated 02/04/97.	Rayleigh.	00/00/00		link
C/PW 154	883	14/12/12	 Averil Harold, Legal Officer authorised to sign on behalf of the Woodland Trust. Kempton Way, Grantham, Lincolnshire, NG31 6LL. The Woodland Trust. Address as above. 	 Lower Wyburns, Rayleigh. Definitive Map Sheet: TQ88NW. Grid reference:- 581197, 189619. 	To confirm the deposit of a statutory declaration and plan on 27/01/03; to admit to no additional public rights of way since the Statutory Declaration dated 27/01/03.	Rayleigh.	00/00/00	Accompanied by a copy of a covering letter dated 11/12/12 from The Woodland Trust to Essex County Council. Copy documents filed as original documents missing.	link
C/PW 155								Documents appear to be Court Orders dated c.1958 but not catalogued in ELS List under this reference number as at 16/01/14.	
C/PW 156	185	Unknown.	 Paul Findlay William Agazarian, Trustee of the Agazarian 1992 Settlement. Uffords, Chevington, Bury St Edmunds, Suffolk. Kathryn Mary Agazarian, Trustee of the Agazarian 1992 Settlement. Newe House, Bradfield Combust, Suffolk. Agazarian 1992 Settlement. 	1. Rowley Hill and Water Lane, Sturmer. 2. Definitive Map Sheet: TL64SE. Grid references:- 569419, 244283. 569129, 244299.	To admit to public footpaths only.	Sturmer.	00/00/00	The landholding comprises two parcels.	link

Statutory Declaration dated 27/01/03 and plan.
Statutory Declaration dated 07/12/12 and plan.
Statement dated 26/04/97 and plan.

Page 43 of 308

C/PW 157	964	Unknown.	1. Laura Judson, Legal Administrator authorised to sign on behalf of the Woodland Trust. Autumn Park, Dysart Road, Grantham, Lincolnshire. NG31 6LL. 2. The Woodland Trust. Address as above.	1. Linnets Wood, Ugley, Hertfordshire (<i>sic</i>). 2. Definitive Map Sheet: TL52NW. Grid reference:- 551851, 227281.	To admit to no public rights of way over the land except those marked in green.	Ugley.	00/00/00	Received from Hertfordshire County Council. Accompanied by a covering letter dated 28/10/94 from The Woodland Trust to Herts County Council. Accompanied by a covering letter dated 04/11/94 from Herts County Council to Essex County Council. Accompanied by a memo dated 30/11/94 from the Chief executive and Clerk to the County Planner.	link
C/PW 157	186	14/02/97	 Laura H. Judson, Legal Administrator authorised to sign on behalf of the Woodland Trust. Full name not stated. The Woodland Trust. Autumn Park, Dysart Road, Grantham, Lincolnshire. The Woodland Trust. Address as above. 	1. Linnets Wood, Ugley Green, Essex. 2. Definitive Map Sheet: TL52NW. Grid reference:- 551718, 227236.	To admit to no public rights of way over the land.	Ugley.	00/00/00	Appropriate parish not stated.	link
C/PW 157	187	28/08/97	 Wendy Higlett, Legal Administrator authorised to sign on behalf of the Woodland Trust. Address not stated. The Woodland Trust. 	Linnets Wood, Ugley Green, Essex. 2. Definitive Map Sheet: TL52NW. Grid reference:- 551718, 227236.	To confirm the deposit of a statement and plan on 12/02/97; to admit to no additional public	Ugley.	00/00/00	Appropriate parish not stated.	link

Statement da 28/10/94 and plans.	two
Statement da 12/02/97 and plan.	ted
Statutory Declaration d 13/08/97 and plan.	ated

Page 44 of 308

			Address not stated.		rights of way since.				
C/PW 157	187A	29/01/98	 Wendy Higlett, Legal Administrator authorised to sign on behalf of the Woodland Trust. Autumn Park, Dysart Road, Grantham, Lincolnshire. The Woodland Trust. Address as above. 	1. Linnets Wood, Ugley, Essex. 2. Definitive Map Sheet: TL52NW. Grid reference:- 551851, 227281.	To admit to public footpaths only.	Ugley.	00/00/00	Not catalogued on the original ELS List received by email on 04/08/10. Subsequently catalogued on ELS List under C/PW 157. The discrete number 187A has been allocated, being the discrete number for the Statement dated 13/08/97 for the adjoining parcel of land with an added suffix.	link
C/PW 157	188	Unknown.	 Sarah Priestman, Trainee Land Agent authorised to sign on behalf of the Woodland Trust. Address not stated. The Woodland Trust. Address not stated. 	Linnets Wood Extension, Ugley Green, Essex. 2. Definitive Map Sheet: TL52NW. Grid reference:- 551718, 227236.	To confirm the deposit of a statement and plan on 12/02/97; to confirm the deposit of a statutory declaration and plan dated 13/08/97 on 13/08/97; to admit to no additional public rights of way since the statutory declaration dated 13/08/97.	Ugley.	00/00/00	Appropriate parish not stated.	link
C/PW 157	189	Unknown.	1. Sarah Priestman, Trainee Land Agent authorised to sign on behalf of the Woodland Trust.	Linnets Wood, Ugley Green, Essex. 2. Definitive Map Sheet: TL52NW. Grid reference:-	To confirm the deposit of a statement and plan on 26/01/98; to admit to no	Ugley.	00/00/00	Appropriate parish not stated.	link

Statement da 26/01/98 and plan.	
Statutory Declaration d 28/04/03 and plan.	
Statutory Declaration of 24/09/03 and plan.	

Page 45 of 308

			Autumn Park, Dysart Road, Grantham, Lincolnshire. NG31 6LL. 2. The Woodland Trust. Address as above.	551851, 227281.	additional public rights of way since.					
C/PW 157	909	05/06/13	 Averil Harold, Legal Officer authorised to sign on behalf of the Woodland Trust. Kempton Way, Grantham, Lincolnshire, NG31 6LL. The Woodland Trust. Address as above. 	1. Linnets Wood, Ugley Green. 2. Definitive Map Sheet: TL52NW. Grid reference:- 551851, 227281.	To confirm the deposit of a statutory declaration on 24/09/03; to admit to no additional public rights of way since.OK	Ugley.	00/00/00	Appropriate parish not stated.	link	
C/PW 158	<mark>158</mark>							This document is a copy of that catalogued as C/PW 156, discrete number 185, so has been discarded.		
C/PW 159	<mark>192</mark>							Now catalogued under C/PW 237.		
C/PW 159	<mark>191</mark>							Now catalogued under C/PW 237.		T
C/PW 159	<mark>194</mark>							Now catalogued under C/PW 237.		T
C/PW 159	<mark>193</mark>							Now catalogued under C/PW 237.		T
C/PW 160	195	25/11/97	1. S. A. Raven. Full name not stated. Wymark House, Purleigh Wash Farms, Maldon, Essex, CM9 6PG. 2. As above.	1. Pump Land. 2. Definitive Map Sheet: TL80SW. Grid reference:- 583485, 202326.	To admit to public footpaths only.	Purleigh.	00/00/00		link	
				1						\bot

Statutory Declaration d 30/05/13 and plan.	ated
Statement da 21/11/97 and plan.	ted

Page 46 of 308

C/PW 160	228	15/12/97	 Sally Ann Raven. Address not stated. As above. 	 Pump Land at Purleigh Essex. Definitive Map Sheet: TL80SW. Grid reference:- 583485, 202326. 	To confirm the deposit of a statement and plan on 21/11/97; to admit to no additional public rights of way since.	Purleigh.	00/00/00	Previously catalogued under C/PW 182.	link
C/PW 161	196	Unknown.	 M. T. R. Betley as representative of Breams Trustees Ltd., Trustees of the Colombelle Settlement. Full name not stated. PO Box 251, Mignot Plateau, St. Peter Port, Guernsey, GY1 4LG. K. Damsell as representative of Third C. K. Damsell as representative of Third G. B. Trustee Limited, Trustees of the Colombelle Settlement. Full name not stated. Anson Court, La Route Des Camps, St. Martins (<i>sic</i>), Guernsey. M. McKean as Trustee of the Colombelle Settlement. Full name not stated. PO Box 251, Mignot Plateau, St. Peter Port, Guernsey. As above. 	1. Ferndale Nurseries. 2. Definitive Map Sheet: TQ89SW. Grid reference:- 581530, 192585.	To admit to public footpaths only.	Hullbridge.	00/00/00	The document states that the land lies in the parish of Rayleigh.	link
C/PW 161	197	Unknown.	1. An unidentified person, a director of Third C. B. Trustee Ltd., as a Trustee of the Colombelle Settlement. Name not stated. Address not stated. An unidentified person,	 Ferndale Nurseries. Definitive Map Sheet: TQ89SW. Grid reference:- 581530, 192585. 	To confirm the deposit of a statement and plan on 19/06/97; to admit to no additional public rights of way since the	Hullbridge.	00/00/00	Appropriate parish not stated. Both depositors have not stated their names and their signatures are indecipherable.	link

Statutory Declaration d 05/12/97 and plan.	ated
Statement da 20/05/97 and plan.	ted
Statutory Declaration d 04/07/97 and plan.	ated

Page 47 of 308

			a director of Breams Trustees Limited, as a Trustee of the Colombelle Settlement. Name not stated. Address not stated. 2. As above.		statement dated 20/05/97.				
C/PW 161	198	18/06/03	 An unidentified person, a director of Breams Trustees Limited, as a Trustee of the Colombelle Settlement. Name not stated. Address not stated. An unidentified person, a director of Breams Trustees Limited, as a Trustee of the Colombelle Settlement. Name not stated. Address not stated. Address not stated. Address not stated. 	1. Ferndale Nurseries. 2. Definitive Map Sheet: TQ89SW. Grid reference:- 581530, 192585.	To confirm the deposit of a statement and plan on 19/06/97; to admit to no additional public rights of way since the statement dated 20/05/97.	Hullbridge.	00/00/00	Appropriate parish not stated. Both depositors have not stated their names and their signatures are indecipherable.	link
C/PW 162	84	Unknown.	1. A. J. Burg, Assistant Land Agent, the National Trust. Full name not stated. East Anglia Regional Office, Blickling, Norwich, NR11 6NF. 2. The National Trust. Address as above.	1. Rayleigh Mount. 2. Definitive Map Sheet: TQ89SW. Grid reference:- 580526, 190934.	To admit to no public rights of way over the land.	Rayleigh.	00/00/00	Appropriate parish not stated. Previously catalogued under C/PW 89.	link
C/PW 162	199	Unknown.	1. Keith Turner, as agent for the National Trust for Places of Historic Interest or Natural Beauty. The National Trust East Anglian Regional Office, Blickling, Norwich, NR11 6NF. 2. The National Trust. Address as above.	1. Rayleigh Mount. 2. Definitive Map Sheet: TQ89SW. Grid reference:- 580526, 190934.	To admit to no public rights of way over the land.	Rayleigh.	00/00/00		link

Statutory Declaration d 15/06/03 and plan.	ated
Statement comprising a letter dated 27/11/85 and plan.	
Statement da 07/08/97 and plan.	ted

Page 48 of 308

C/PW 163	200	Unknown.	1. Keith Turner, as authorised agent for the National Trust for Places of Historic Interest or Natural Beauty. The National Trust East Anglian Regional Office, Blickling, Norwich, NR11 6NF. 2. The National Trust. Address as above.	1. Northey Island. 2. Definitive Map Sheet: TL80NE. Grid reference:- 588060, 206260.	To admit to no public rights of way over the land.	Maldon.	00/00/00		link
C/PW 164	201	Unknown.	1. Keith Turner, as authorised agent for the National Trust for Places of Historic Interest or Natural Beauty. The National Trust East Anglian Regional Office, Blickling, Norwich, NR11 6NF. 2. The National Trust. Address as above.	1. South House Farm, Mundon Road. 2. Definitive Map Sheets: TL80NE, SE. Grid reference:- 586470, 205350.	To admit to public footpaths only.	Maldon.	00/00/00	Site of the Battle of Maldon, 991.	link
C/PW 165	202	Unknown.	1. Keith Turner, as authorised agent for the National Trust for Places of Historic Interest or Natural Beauty. The National Trust East Anglian Regional Office, Blickling, Norwich, NR11 6NF. 2. The National Trust. Address as above.	1. Copt Hall Farm. 2. Definitive Map Sheets: TL91NE, SE. Grid reference:- 598510, 214020.	To admit to no public rights of way over the land.	Great and Little Wigborough.	00/00/00	Appropriate parish not stated. The document states that the land lies in the Parish of Little Wigborough.	link
C/PW 166	203	Unknown.	 Keith Turner, Countryside Manager, on behalf of the owner. Fiddlers Lane, East Bergholt, Colchester, Essex, CO7 6SJ. Not stated. 	 The access route shown in the attached map and identified by OS Field Numbers 2329, 4118, 5600, 6200, 6900. Definitive Map Sheet: TM03SE. Grid reference:- 	To give notice pursuant to Section 31(5) Highways Act 1980 that the access has not been dedicated to the public.	Dedham.	00/00/00	Appropriate parish not stated. Suffolk River Valleys Environmentally Sensitive Areas Scheme agreement.	link

Statement dated 07/08/97 and plan.	
Statement dated 07/08/97 and plan.	
Statement dated 07/08/97 and plan.	
Notice pursuant to Highways Act 1980 Section 31(5) dated 29/04/96 and plan.	

Page 49 of 308

			Address not stated. Note: the applicant is identified as The National Trust, East Anglian Office, Blickling, Norwich, NR11 6NF, on the accompanying plan.	606400, 233154.					
C/PW 167	204	Unknown.	1. Keith Turner, as authorised agent for the National Trust for Places of Historic Interest or Natural Beauty. The National Trust East Anglian Regional Office, Blickling, Norwich, NR11 6NF. 2. The National Trust. Address as above.	 Bourne Mill, Bourne Road, Colchester. Definitive Map Sheet: TM02SW. Grid reference:- 600533, 223827. 	To admit to public footpaths only.	Colchester.	00/00/00		link
C/PW 168	205	Unknown.	1. Keith Turner, as authorised agent for the National Trust for Places of Historic Interest or Natural Beauty. The National Trust East Anglian Regional Office, Blickling, Norwich, NR11 6NF. 2. The National Trust. Address as above.	1. Ray Island. 2. Definitive Map Sheets: TL91SE, TM01NW, SW. Grid reference:- 600430, 214510.	To admit to no public rights of way over the land.	West Mersea.	00/00/00		link
C/PW 169								No documents found in Deeds Registry box or catalogued in ELS List under C/PW 169 as at 06/02/14.	

Statement da 07/08/97 and plan.	
Statement da 07/08/97 and plan.	ted

Page 50 of 308

C/PW 170	206	Unknown.	 Barrie Nigel Hughes. Freda Joan Hughes. Address not stated. As above. 	1. Mill House. 2. Definitive Map Sheet: TL92SE. Grid reference:- 597945, 220664.	To confirm the deposit of a statement and plan dated 05/03/97 on 11/04/97; to admit to no additional public rights of way since.	Colchester; Layer de la Haye.	00/00/00	Appropriate parishes not stated. There appears to be no record of the statement dated 05/03/97 having been received.	link
C/PW 170	207	Unknown.	1. Michael Hughes. Whirledge & Knott, 22 South Street, Rochford, Essex, SS4 1BQ. 2. As above.	1. Mill House. 2. Definitive Map Sheet: TL92SE. Grid reference:- 597945, 220664.	To admit to public footpaths only.	Colchester; Layer de la Haye.	00/00/00	One appropriate parish - Colchester - not stated.	link
C/PW 170	208	Unknown.	 Michael Elwyn Hughes. Address not stated. As above. 	1. Mill House. 2. Definitive Map Sheet: TL92SE. Grid reference:- 597945, 220664.	To confirm the deposit of a statement and plan dated 11/09/03 on 12/09/03; to admit to no additional public rights of way since.	Colchester; Layer de la Haye.	00/00/00	Appropriate parishes not stated.	link
C/PW 170	933	24/09/13	 Michael Elwyn Hughes. Address not stated. As above. 	 Mill House, Mill Lane, Layer de la Haye, Colchester, CO2 0JZ. Definitive Map Sheet: TL92SE. Grid reference:- 597945, 220664. 	To confirm the deposit of a statement and plan dated 11/09/03 on 12/09/03; to admit to no additional public rights of way since.	Colchester; Layer de la Haye.	00/00/00	One appropriate parish - Colchester - not stated.	link
C/PW 171	<mark>209</mark>							Now catalogued under C/PW 144.	
C/PW 172	210	Unknown.	1. Keith Turner, authorised agent for the National Trust for Places of Historic Interest or Natural Beauty. The National Trust East	1. Lingwood Common. 2. Definitive Map Sheet: TL70NE. Grid reference:- 577908, 205973.	To admit to public footpaths and public bridleways only.	Danbury; Little Baddow.	00/00/00		link

	ted	ated	ated	ted	
Statutory Declaration d 10/08/97 and plan.	Statement da 11/09/03 and plan.	Statutory Declaration d 25/09/03 and plan.	Statutory Declaration d 24/09/13 and plan.	Statement da	07/08/97 and plan.

Page 51 of 308

			Anglian Regional Office, Blickling, Norwich, NR11 6NF. 2. The National Trust for Places of Historic Interest or Natural Beauty. Address as above.							
C/PW 173	211	Unknown.	 Keith Turner, authorised agent for the National Trust for Places of Historic Interest or Natural Beauty. The National Trust East Anglian Regional Office, Blickling, Norwich, NR11 6NF. The National Trust for Places of Historic Interest or Natural Beauty. Address as above. 	1. Danbury Common. 2. Definitive Map Sheets: TL70NE, SE. Grid references:- 1. 578478, 205498; 2. 578506, 205402; 3. 578469, 205321; 4. 578452, 205255 5. 578420, 205145; 6. 577484, 204789; 7. 577722, 204544; 8. 577974, 204740; 9. 578014, 204575; 10. 578248, 204461; 11. 578043, 203855.	To admit to public footpaths and public bridleways only.	Danbury.	00/00/00	The landholding comprises eleven parcels.	link	
C/PW 174	212	Unknown.	 Keith Turner, authorised agent for the National Trust for Places of Historic Interest or Natural Beauty. The National Trust East Anglian Regional Office, Blickling, Norwich, NR11 6NF. The National Trust for Places of Historic Interest or Natural Beauty. Address as above. 	1. Grange Barn, Grange Hill. 2. Definitive Map Sheet: TL82SW. Grid reference:- 584892, 222200.	To admit to no public rights of way over the land.	Coggeshall.	00/00/00		link	
C/PW 175	213	Unknown.	1. Keith Turner, authorised agent for the National Trust for Places of Historic Interest or Natural Beauty. The National Trust East	1. Paycockes. 2. Definitive Map Sheet: TL82SW. Grid reference:- 584809, 222458.	To admit to no public rights of way over the land.	Coggeshall.	00/00/00		link	+

Statement da 07/08/97 and plan.	
Statement da 07/08/97 and plan.	ted
Statement da 07/08/97 and plan.	ted

Page 52 of 308

			Anglian Regional Office, Blickling, Norwich, NR11 6NF. 2. The National Trust for Places of Historic Interest or Natural Beauty. Address as above.						
C/PW 176	214	Unknown.	 Keith Turner, authorised agent for the National Trust for Places of Historic Interest or Natural Beauty. The National Trust East Anglian Regional Office, Blickling, Norwich, NR11 6NF. The National Trust for Places of Historic Interest or Natural Beauty. Address as above. 	1. Blakes Wood. 2. Definitive Map Sheet: TL70NE. Grid reference:- 577294, 206771.	To admit to public footpaths only.	Little Baddow.	00/00/00		link
C/PW 177	215	06/01/98	1. John Edward Bayman. Middle Cottage, Sandwich Bay, Kent, CT13 9PG; Nigel Edward Bayman. Warhams, Bucks Green, Rudgwick, Horsham, West Sussex, RH12 3BU; David Wynne Bull. 34 South Molton Street, London, W1Y 2BP. 2. As above.	1. Land at Shenfield, Brentwood, Essex. 2. Definitive Map Sheets: TQ 59NE, SE, TQ69NW, SW. Grid reference:- 560031, 194850.	To admit to public footpaths only.	Brentwood.	00/00/00	Referred to as "Land south of Hall Wood" in the Register maintained by Essex Legal Services.	link
C/PW 177	216	06/01/98	1. John Edward Bayman. Middle Cottage, Sandwich Bay, Kent, CT13 9PG; Nigel Edward Bayman. Warhams, Bucks Green, Rudgwick, Horsham, West Sussex, RH12	 Land at Shenfield, Brentwood, Essex. Definitive Map Sheets: TQ 59NE, SE, TQ69NW, SW. Grid reference:- 560031, 194850. 	To confirm the deposit of a statement and plan on 06/01/98; to admit to no additional public rights of way since the statement dated	Brentwood.	00/00/00	Referred to as "Land south of Hall Wood" in the Register maintained by Essex Legal Services.	link

Statement da 07/08/97 and plan.	
Statement da 06/01/98 and plan marked "PLAN 1".	ted
Statutory Declaration d 06/01/98 and plan marked "PLAN 1".	ated

Page 53 of 308

			3BU; David Wynne Bull. 34 South Molton Street, London, W1Y 2BP. 2. As above.		<mark>06/01/98.</mark>				
C/PW 178	217	Unknown.	1. P. J. Nott. Full name not stated. Collins Farm, Pebmarsh, Halstead, Essex, CO9 2SQ. 2. As above.	1. Collins Farm Pebmarsh. 2. Definitive Map Sheets: TL83NW, SW. Grid references:- 584399, 234918. 584205, 234318.	To admit to public footpaths only.	Little Maplestead; Pebmarsh; Wickham St Paul.	00/00/00	Two appropriate parishes - Little Maplestead and Wickham St Paul - not stated. The landholding comprises two parcels.	link
C/PW 178	218	Unknown.	 Peter John Nott. Address not stated. As above. 	1. Collins Farm, Pebmarsh, Halstead, Essex. 2. Definitive Map Sheets: TL83NW, SW. Grid references:- 584399, 234918. 584205, 234318.	To confirm the deposit of a statement and plan on 05/12/97; to admit to no additional public rights of way since, other than those marked on the plan accompanying this declaration.	Little Maplestead; Pebmarsh; Wickham St Paul.	00/00/00	Two appropriate parishes - Little Maplestead and Wickham St Paul - not stated. The landholding comprises two parcels.	link
C/PW 179	220	Unknown.	1. David Frank Nott. Crouch House, Gestingthorpe, Halstead, Essex, CO9 3BA. 2. As above.	1. Kendalls Croft Grove. 2. Definitive Map Sheets: TL73NE, TL83NW. Grid reference:- 580106, 235943.	To admit to no public rights of way over the land.	Castle Hedingham	00/00/00		link
C/PW 179	219	Unknown.	 David Frank Nott. Address not stated. As above. 	 Kendalls Croft Grove, Castle Hedingham, Essex. Definitive Map Sheets: TL73NE, TL83NW. Grid reference:- 580106, 235943. 	To confirm the deposit of a statement and plan on 31/12/97; to admit to no additional public rights of way since.	Castle Hedingham	00/00/00		link
C/PW 180	223	Unknown.	 Fortescue Brent Monsell. Hobbs Drive, Boxted, Colchester, Essex, 	1. Willow Farm. 2. Definitive Map Sheet: TM22SW. Grid reference:- 622375, 221252.	To admit to no public rights of way over the land.	Frinton and Walton.	00/00/00	Appropriate parish not stated. The document states that the land lies in the parish of Kirby	link

Statement da 05/12/97 and plan.	ted
Statutory Declaration d 10/12/97 and plan.	
Statement da 11/12/97 and plan.	ted
Statutory Declaration d 31/01/98 and plan.	
Statement da 12/01/98 and plan.	ted

Page 54 of 308

 		1			1	Γ	I		I
			CO4 5RZ. 2. As above.					Cross.	
C/PW 180	224	Unknown.	 An unidentified person. Name not stated. Address not stated. As above. 	 Willow Farm, Halstead Road, Kirby Cross, Frinton-on- Sea, Essex, CO13 0LR. Definitive Map Sheet: TM22SW. Grid reference:- 622375, 221252. 	To confirm the deposit of a statement and plan on 15/01/98; to admit to no additional public rights of way since.	Frinton and Walton.	00/00/00	Appropriate parish not stated. The depositor has not stated their name and their signature is indecipherable.	link
C/PW 180	221	16/01/04	1. Elizabeth Honor Clarke. Rochfords Farm, Wormingford, Colchester, Essex, CO6 3AQ. 2. As above.	1. Willow Farm. 2. Definitive Map Sheet: TM22SW. Grid reference:- 622375, 221252.	To admit to no public rights of way over the land.	Frinton and Walton.	00/00/00	Appropriate parish not stated. The document states that the land lies in the parish of Kirby Cross.	link
C/PW 180	222	Unknown.	 Elizabeth Clarke. Address not stated. As above. 	 Willow Farm, Halstead Road, Kirby Cross, Frinton-on- Sea, Essex, CO13 0LR. Definitive Map Sheet: TM22SW. Grid reference:- 622375, 221252. 	To confirm the deposit of a statement and plan on 15/01/98; to confirm the deposit of a statutory declaration dated 28/01/98 on 28/01/98; to admit to no additional public rights of way since the statement dated 15/01/98 or since the date of the statutory declaration dated 28/01/98.	Frinton and Walton.	00/00/00	Appropriate parish not stated.	link
C/PW 181	226	13/03/06	 Claudia M. Lennon. Full name not stated. Hall Cottage, Fingringhoe, Colchester, CO5 7BN. As above. 	1. Land at Fingringhoe. 2. Definitive Map Sheets: TM01NW, TM02SW. Grid references:- 602932, 220480; 602898, 219688;	To admit to public footpaths and public bridleways only.	Fingringhoe.	00/00/00	The letter refers to a Statutory Declaration made in 1997 and one to be sent later, but both are missing as at 31/05/13.	link

Statutory Declaration d 26/01/98 and plan.	
Statement da 14/01/04 and plan.	ted
Statutory Declaration d 14/01/04 and plan.	ated
Statement comprising a letter dated 09/03/06 and plan.	

Page 55 of 308

			-						
				602350, 219226; 603202, 219150; 603805, 219613.				The landholding comprises five parcels.	
C/PW 182	<mark>228</mark>							Now catalogued under C/PW 160.	
C/PW 183								No documents are catalogued in Deeds Registry or in ELS List under C/PW 183.	
C/PW 184	230	Unknown.	 Jonathan Oxley Parker. Address not stated. As above. 	1. The Faulkbourne Estate and adjacent land at White Notley. 2. Definitive Map Sheets: TL71NE, TL81NW. Grid references:- 576461, 219225; 576686, 218983; 576319, 218859, 578463, 217290; 578244, 218772; 579963, 217173; 581162, 216120; 580781, 215853.	To confirm the deposit of a statement and plan on 07/01/98; to admit to no additional public rights of way since the statement dated 07/01/98.	Fairstead; Faulkbourne; White Notley; Witham.	00/00/00	Appropriate parishes not stated. The landholding comprises eight parcels.	link
C/PW 184	229	02/12/05	 J. O. Parker. Full name not stated. C/o Strutt & Parker, Coval Hall, Chelmsford, Essex, CM1 2QF. As above. 	1. The Faulkbourne Estate and adjacent land at White Notley. 2. Definitive Map Sheets: TL71NE, TL81NW. Grid references:- 1.578114, 218884; 2.578463, 217290; 3.580295, 216951; 4.580689, 217303; 5.581343, 217110; 6.581266, 216405.	To admit to public footpaths and public bridleways only.	Fairstead; Faulkbourne; Rivenhall; White Notley; Witham.	00/00/00	Two appropriate parishes - Rivenhall and Witham - not stated. The document states that the land lies in the parishes of Faulkbourne, White Notley, Terling and Fairstead. The depositor has not stated their full name and their signature is indecipherable. The landholding comprises six parcels.	link

Statutory Declaration d 28/01/98 and plan titled "Th Faulkbourne I Estate".	e Hall
Statement da 17/11/05 and plan titled "Th Faulkbourne I Estate".	е

Page 56 of 308

										<u> </u>
C/PW 184	231	Unknown.	1. Jonathan Oxley Parker. Faulkbourne Hall, Witham, Essex, CM8 1SP. 2. As above.	1. Land at Faulkbourne. 2. Definitive Map Sheets: TL71NE, TL81NW. Grid references:- 1.578114, 218884; 2.578463, 217290; 3.580295, 216951; 4.580689, 217303; 5.581343, 217110; 6.581266, 216405.	To confirm the deposit of a statement and plan on 26/11/05; to admit to no additional public rights of way since.	Fairstead; Faulkbourne; Rivenhall; White Notley; Witham.	00/00/00	Appropriate parishes not stated. The landholding comprises six parcels.	link	E E
C/PW 185								No documents are catalogued in Deeds Registry or in ELS List under C/PW 185.		
C/PW 186	234	Unknown.	 Clinton B. A. Jones, Assistant Secretary, on behalf of Ropemaker Properties Limited. Full name not stated. Britannic House, Finsbury Circus, London, EC2M 7BA. Ropemaker Properties Limited. Address as above. 	1. Part of the Gilston Park Estate. 2. Definitive Map Sheet: TL41SW. Grid references:- 542955, 211372; 543569, 211241; 544502, 211502; 543114, 211085; 543126, 210940.	To admit to such highways as are shown on the accompanying map.	Harlow.	00/00/00	The accompanying plan does not show all existing public rights of way crossing the landholding. The landholding comprises five parcels.	link	
C/PW 186	235	Unknown.	 Clinton Bernard Ashton Jones, Assistant Secretary of Ropemaker Properties Limited. Britannic House, Finsbury Circus, London, EC2M 7BA. Ropemaker Properties Limited. Address as above. 	1. Part of Gilston Park Estate. 2. Definitive Map Sheet: TL41SW. Grid references:- 542955, 211372; 543569, 211241; 544502, 211502; 543114, 211085; 543126, 210940.	To confirm the deposit of a statement and plan on 29/01/98; to admit to no additional public rights of way since the statement dated 29/01/98.	Harlow.	00/00/00	One appropriate parish - Harlow - not stated. The landholding comprises five parcels.	link	
C/PW 186	236	Unknown.	1. Clinton B. A. Jones, Director, on behalf of Ropemaker Properties Limited. Full name not stated. Britannic House,	 Part of the Gilston Park Estate. Definitive Map Sheet: TL41SW. Grid references:- 542955, 211372; 	To admit to such highways as are shown on the accompanying map.	Harlow.	00/00/00	The accompanying plan does not show all existing public rights of way crossing the	link	

Statutory Declaration d 16/01/06 and plan titled "Th Faulkbourne I Estate".	е
Statement da 29/01/98 and plan marked "MAP A".	ted
Statutory Declaration d 29/01/98 and plan marked "MAP A".	ated
Statement da 28/04/04 and plan marked "MAP A".	ted

Page 57 of 308

			1 Finsbury Circus, London, EC2M 7BA. 2. Ropemaker Properties Limited. Address as above.	543569, 211241; 544502, 211502; 543114, 211085; 543126, 210940.				landholding and those shown are incorrectly numbered. The landholding comprises five parcels.	
C/PW 186	237	Unknown.	 Clinton Bernard Ashton Jones, Director of Ropemaker Properties Limited. Britannic House, Finsbury Circus, London, EC2M 7BA. Ropemaker Properties Limited. Address as above. 	1. Part of Gilston Park Estate. 2. Definitive Map Sheet: TL41SW. Grid references:- 542955, 211372; 543569, 211241; 544502, 211502; 543114, 211085; 543126, 210940.	To confirm the deposit of a statement and plan on 28/04/04; to admit to no additional public rights of way since the statement dated 28/04/04.	Harlow.	00/00/00	One appropriate parish - Harlow - not stated. The landholding comprises five parcels.	link
C/PW 186	232	Unknown.	 Clinton B. A. Jones, Director, on behalf of Ropemaker Properties Limited. Full name not stated. Britannic House, Finsbury Circus, London, EC2M 7BA. Ropemaker Properties Limited. Address as above. 	1. Part of the Gilston Park Estate. 2. Definitive Map Sheet: TL41SW. Grid references:- 542955, 211372; 543569, 211241; 544502, 211502; 543114, 211085; 543126, 210940.	To admit to such highways as are shown on the accompanying map.	Harlow.	00/00/00	An entry in the Register maintained by Essex Legal Services states "replaces 2004 doc." The landholding comprises five parcels.	link
C/PW 186	233	Unknown.	 Clinton Bernard Ashton Jones, Director of Ropemaker Properties Limited. Britannic House, Finsbury Circus, London, EC2M 7BA. Ropemaker Properties Limited. Address as above. 	1. Part of Gilston Park Estate. 2. Definitive Map Sheet: TL41SW. Grid references:- 542955, 211372; 543569, 211241; 544502, 211502; 543114, 211085; 543126, 210940.	To confirm the deposit of a statement and plan on 04/07/05; to admit to no additional public rights of way since the statement dated 04/07/05.	Harlow.	00/00/00	One appropriate parish - Harlow - not stated. An entry in the Register maintained by Essex Legal Services states "replaces 2004 doc." The landholding comprises five parcels.	link
C/PW 187	950	Unknown.	1. Wendy Higlett, Legal Administrator authorised to sign on behalf of the. Autumn Park,	 Hillhouse Wood, West Bergholt, Colchester. Definitive Map 	To admit to public footpaths only.	West Bergholt.	00/00/00	Some of the routes marked as public rights of way on the	link

Statutory Declaration d 28/04/04 and plan marked "MAP A".	
Statement da 04/07/05 and plan.	ted
Statutory Declaration d 04/07/05 and plan.	ated
Statement da 26/01/98 and plan.	ted

Page 58 of 308

			Dysart Road, Grantham, Lincolnshire. NG31 6LL. 2. The Woodland Trust. Address as above.	Sheet: TM22SW. Grid reference:- 594610, 228038.				accompanying plan vary from the routes shown on the Definitive Map.	
C/PW 187	239	Unknown.	1. Wendy Higlett, Legal Administrator authorised to sign on behalf of the Woodland Trust. Autumn Park, Dysart Road, Grantham, Lincolnshire. NG31 6LL. 2. The Woodland Trust. Address as above.	 Hillhouse Wood, West Bergholt, Colchester. Definitive Map Sheet: TM22SW. Grid reference:- 594610, 228038. 	To admit to public footpaths only.	West Bergholt.	00/00/00	This Statement appears to supersede the Statement dated 26/01/98.	L ink
C/PW 187	238	21/01/04	1. Sarah Priestman, Trainee Land Agent authorised to sign on behalf of the Woodland Trust. Autumn Park, Dysart Road, Grantham, Lincolnshire. NG31 6LL. 2. The Woodland Trust. Address as above.	 Hillhouse Wood, West Bergholt, Essex. Definitive Map Sheet: TM22SW. Grid reference:- 594610, 228038. 	To confirm the deposit of a statement and plan on 25/02/98; to admit to no additional public rights of way since the statement dated 25/02/98.	West Bergholt.	00/00/00		link
C/PW 188	240	Unknown.	1. Wendy Higlett, Legal Administrator authorised to sign on behalf of the Woodland Trust. Autumn Park, Dysart Road, Grantham, Lincolnshire. NG31 6LL. 2. The Woodland Trust. Address as above.	 Swan Wood, Stock, Essex. Definitive Map Sheet: TQ69NE. Grid reference:- 568958, 199513. 	To admit to no public rights of way over the land.	Stock.	00/00/00		link
C/PW 188	241	08/10/03	1. Sarah Priestman, Trainee Land Agent authorised to sign on behalf of the Woodland Trust. Autumn Park, Dysart Road,	 Swan Wood, Stock, Essex. Definitive Map Sheet: TQ69NE. Grid reference:- 568958, 199513. 	To confirm the deposit of a statement and plan on 26/01/98; to admit to no additional public rights of way	Stock.	00/00/00		link

Statement da 25/02//98 and plan.	
Statutory Declaration d 07/01/04 and plan.	ated
Statement da 26/01//98 and plan.	
Statutory Declaration d 24/09/03 and plan.	ated

Page 59 of 308

			Grantham, Lincolnshire. NG31 6LL. 2. The Woodland Trust. Address as above.		since the statement dated 26/01/98.				
C/PW 188	242	07/05/10	 Averil Harold, Legal Officer authorised to sign on behalf of the Woodland Trust. Autumn Park, Dysart Road, Grantham, Lincolnshire. NG31 6LL. The Woodland Trust. Address as above. 	 Swan Wood, Stock. Definitive Map Sheet: TQ69NE. Grid reference:- 568958, 199513. 	To confirm the deposit of a Statutory Declaration on 24/09/03; to admit to no additional public rights of way since.	Stock.	00/00/00		link
C/PW 189	244	Unknown.	1. Jack Ernest Hubbard. Cecily Susan Hubbard. Mill House, Cock Green, Felsted, Great Dunmpow, Essex, CM6 3NA. 2. As above.	 Land at Convent Lane, Bocking. Definitive Map Sheet: TL72SE. Grid reference:- 576618, 224215. 	To admit to no public rights of way over the land.	Braintree and Bocking.	00/00/00	The document states that the land lies in the parish of Bocking.	link
C/PW 189	243	Unknown.	 Cecily Susan Hubbard. Mill House, Cock Green, Felsted, Great Dunmpow, Essex, CM6 3NA. Jack Ernest Hubbard. Cecily Susan Hubbard. Address as above. 	 Land at Convent Lane, Bocking, Braintree, Essex. Definitive Map Sheet: TL72SE. Grid reference:- 576618, 224215. 	To confirm the deposit of a Statutory Declaration on 16/03/98; to admit to no additional public rights of way since.	Braintree and Bocking.	00/00/00		link
C/PW 190	245	Unknown.	 Evert Lammert Westerhuis. Rockells Farm, Duddenhoe End, Saffron Walden, Essex, CB11 4UV. As above. 	1. Rockells Farm. 2. Definitive Map Sheet: TL43NE. Grid references:- 547408, 236115; 546885, 235986; 547076, 235482.	To admit to public footpaths, public bridleways and public byways only.	Arkesden; Elmdon.	00/00/00	One appropriate parish - Elmdon - not stated. The document states that the land lies in the parishes of Wenden Lofts and Arkesden. The landholding comprises three	link

Statutory Declaration d 26/04/10 and plan.	ated
Statement da 16/03/98 and plan.	ted
Statutory Declaration d 06/04/98 and plan.	ated
Statement da 30/03/98 and plan.	ted

Page 60 of 308

								parcels.		
C/PW 190	246	Unknown.	 Evert Lammert Westerhuis. Address not stated. As above. 	1. Rockells Farm, Duddenhoe End. 2. Definitive Map Sheet: TL43NE. Grid references:- 547408, 236115; 546885, 235986; 547076, 235482.	To confirm the deposit of a statement and plan on an unspecified day in March 1998. Specific date not stated.	Arkesden; Elmdon.	00/00/00	Accompanied by a covering letter dated 07/05/98 from E. Anthony Watson, Solicitor, Duddenhoe End, Saffron Walden. The landholding comprises three parcels.	link	
C/PW 191	248	15/06/98	 James Mottram Nasmith Rankin. Hampton Barns, Gt. Stambridge, Rochford, Essex. Antony James Rankin. Waldens, Stambridge, Rochford, Essex. Philip James Blockley. 130 Tankerville Drive, Leigh on Sea, Essex, SS9 3DD. Alexandra Rankin. Hampton Barns, Great Stambridge, Essex. Joanna Mary Hewitson. 26 Field Way, Rickmansworth, Herts, WD3 2EJ. As above. 	1. Gusted Hall and Pelhams Farms. 2. Definitive Map Sheets: TQ88NW, NE, TQ89SW, SE. Grid references:- 584068, 190452; 585910, 190635; 585760, 190220; 585929, 190180.	To admit to public footpaths and public byways only.	Hawkwell; Rochford.	00/00/00	The document is headed "DEPOSIT OF STATUTORY DECLARATION AND PLANS UNDER SECTION 31(6) OF THE HIGHWAYS ACT 1980" but appears to be a statement. The landholding comprises four parcels.	link	
C/PW 191	247	25/08/98	 James Motrum Nesmith Rankin. Anthony James Rankin. Philip James Blockley. Alexandra Rankin. Joanna Mary Hewitson. Addresses not stated. As above. 	1. Gusted Hall and Pelhams Farm. 2. Definitive Map Sheets: TQ88NW, NE, TQ89SW, SE. Grid references:- 584068, 190452; 585910, 190635; 585760, 190220; 585929, 190180.	To confirm the deposit of a statement and plan on 11/06/98; to admit to no additional public rights of way since the statement dated 11/06/98.	Hawkwell; Rochford.	00/00/00	Appropriate parishes not stated.	link	

Statutory Declaration dated 05/05/98 and plan.	
Statutory Declaration dated 01/06/98* and plan. *The date of the most recent of the five landowners` signatures.	
Statutory Declaration dated 12/08/98 and plan.	

Page 61 of 308

			1					1	
C/PW 192	<mark>249</mark>							Now catalogued under C/PW 241.	
C/PW 193	250	Unknown.	1. W. F. Moen (Partner). Full name not stated. Priors, Ongar Road, Kelvedon Hatch, Brentwood, Essex, CM15 0LA. 2. As above.	 The land shown edged red on the attached plan. Definitive Map Sheet: TL41SE. Grid reference:- 547734, 210739. 	To admit to public footpaths only.	Harlow.	00/00/00	Appropriate parish not stated.	link
C/PW 193	251	Unknown.	1. W. F. Moen (Partner). Full name not stated. Priors, Ongar Road, Kelvedon Hatch, Brentwood, Essex, CM15 0LA. 2. As above.	 The land edged red on the plan attached to the statement under Section 31 (6) of the Highways Act 1980, dated the 1st May 1992 and deposited with Essex County Council. Definitive Map Sheet: TL41SE. Grid reference:- 547734, 210739. 	To confirm the deposit of a statement dated 01/05/92 and plan; to admit to no additional public rights of way since the statement dated 01/05/92	Harlow.	00/00/00	Appropriate parish not stated.	link
C/PW 194	252	15/06/98	 Christopher William Oxley Parker. Jonathan Oxley Parker. Claire Monica Oxley Fisher (nee Parker), C/o Strutt & Parker, Coval Hall, Chelmsford, Essex, CM1 2QF. As above. 	1. Eastlands Farm. 2. Definitive Map Sheet: TM00NW. Grid references:- 600693, 207157; 601020, 207120; 603021, 207171; 601118, 206360.	To admit to public footpaths only.	Bradwell-on-Sea.	00/00/00	The landholding comprises four parcels.	link
C/PW 194	253	Unknown.	 Christopher William Oxley Parker. Jonathan Oxley Parker. Claire Monica Oxley Fisher (nee Parker), Addresses not stated. As above. 	1. Eastlands Farm. 2. Definitive Map Sheet: TM00NW. Grid references:- 600693, 207157; 601020, 207120; 603021, 207171; 601118, 206360.	To confirm the deposit of a statement and plan on 12/06/98; to admit to no additional public rights of way since the statement dated 12/06/98.	Bradwell-on-Sea.	00/00/00	Appropriate parish not stated. The landholding comprises four parcels.	link

Statement da 01/05/92 and plan titled "Ne Hall Farm London Road Harlow Ref 478105 Harlo North Weald Bassett".	ew
Statutory Declaration d 02/05/92.	ated
Statement da 23/05/98 and plan.	ted
Statutory Declaration d 21/06/98 and plan.	ated

Page 62 of 308

C/PW 195	254	Unknown.	 E. H. Vestey, J. R. Baddeley, Mrs F. E. L. Clifton-Brown, G. Robert Clifton Brown MP - Trustees of the Vestey 1993 Settlement; E. H. Vestey, J. R. Baddeley, T. R. G. Vestey, D. G. R. MacGregor, Trustees of E. H. Vestey's Marriage Settlement. E. H. Vestey, Director, Western United Investment Company Limited. Full names not stated. Addresses not stated. As above. 	1. Thurlow Estate. 2. Definitive Map Sheets: TL54SE, TL64SW. Grid references:- 556004, 244599; 558852, 243580; 558004, 242509; 559759, 242204; 556520, 241614; 558189, 241941; 557496, 241454.	To admit to public footpaths, public bridleways and public byways only.	Ashdon; Saffron Walden. Part also lies in Cambridgeshire.	00/00/00	Appropriate parishes not stated. The document is headed "STATUTORY FOOTPATH DECLARATION" but is in the form of a statement and has been treated as such. The document is undated. The landholding comprises seven parcels.	link
C/PW 195	255	02/03/09	1. T. R. G. Vestey, J. E. M. Vestey, G. M. W. Vestey, R. J. H. Vestey - Trustees of E. H. Vestey's Marriage Settlement; J. E. M. Vestey, G. R. Clifton-Brown, M. C. J. Baddeley, Trustees of the Vestey 1993 Settlement. Full names not stated. Addresses not stated. 2. As above.	1. Thurlow Estate. 2. Definitive Map Sheets: TL54SE, TL64SW. Grid references:- 556004, 244599; 558852, 243580; 558004, 242509; 559759, 242204; 556520, 241614; 558189, 241941; 557496, 241454.	To admit to public footpaths, public bridleways and public byways only.	Ashdon; Hadstock; Saffron Walden; Part also lies in Cambridgeshire.	00/00/00	Appropriate parishes not stated. The document is headed "STATUTORY FOOTPATH DECLARATION" but is in the form of a statement and has been treated as such. The document is undated. The print date of the attached plan is 09/01/09. The landholding comprises seven parcels.	link
C/PW 195	732	01/11/10	1. Timothy Ronald Geoffry Vestey, James Edmund McLean Vestey, George Moubray William Vestey, Robin John Henry Vestey, Trustees of E. H. Vestey`s Marriage Settlement.	1. Certain land on the Thurlow Estate. 2. Definitive Map Sheets: TL54SE, TL64SW. Grid references:- 556004, 244599; 558852, 243580; 558004, 242509;	To confirm the deposit of a statement and plan on 02/03/09; to admit to no additional public rights of way since.	Ashdon; Hadstock; Saffron Walden; Part also lies in Cambridgeshire.	00/00/00	Two appropriate parishes - Hadstock and Saffron Walden - not stated. From the information stated in Article 2, the missing	link

Statement (undated) and plan. Statement
(undated) and plan.
Statutory Declaration dated 14/10/10 and plan The plan is missing.

Page 63 of 308

			Thurlow Estate, Estate Office, Great Thurlow, Haverhill, Suffolk, CB9 7LQ. 2. As above.	559759, 242204; 556520, 241614; 558189, 241941; 557496, 241454.				plan is assumed to be similar to the plan lodged with the undated Statement with discrete number 255; the details have been assumed accordingly.	
<mark>C/PW 196</mark>	256							Now catalogued under C/PW 133.	
C/PW 197	257	Unknown.	1. Nicholas Walshaw, a Director of J. S. Blyth & Sons Limited. The Farm, Walton-on-the-Naze, Essex, CO14 8QS. 2. J. S. Blyth & Sons Limited. Address as above.	1. A number of pieces of land within the county of Essex as is shown for the purposes of identification only edged red on the attached plans. 2. Definitive Map Sheets: TL92NE, TM02NW, NE, TM02NW, NE, TM03SW, TM11NE, TM12SW, SE, TM22SW. Grid references:- Plan "A" 621660, 221670; 622700, 221610; 622340, 222360; 624520, 222650. Plan "B" 603010, 229980; 603830, 229740; 604340, 229480; 603160, 229400; 603730, 229470; 604360, 229330; 603050, 229160; 604210, 229050; 604180, 228820. Plan "C" 618330, 219890. Plan "C" 597000, 225840. Plan "D" 606110, 228460. Plan "E"	To admit to public footpaths and one public bridleway only.	Ardleigh; Colchester; Frinton and Walton; Little Clacton; Weeley.	00/00/00	Appropriate parishes not stated. The landholding comprises seventeen parcels. The accompanying plans appear to serve both Statement and Statutory Declaration.	link

Statement dated 08/07/98 and six
plans, marked "A", "B", "C", "CC", "D" and "E" respectively.

Page 64 of 308

				614540, 221260.					
C/PW 197	961	Unknown.	1. Nicholas Walshaw, Director of J. S. Blyth & Sons Limited. The Farm, Walton-on-the-Naze, Essex, CO14 8QS. 2. J. S. Blyth & Sons Limited. Address as above.	1. Lands in the County of Essex as are shown edged red on the plans annexed to this Declaration and marked "NW1" to "NW5". 2. Definitive Map Sheets: TL92NE, TM02NW, NE, TM03SW, TM11NE, TM12SW, SE, TM22SW. Grid references:- Plan "A" 621660, 221670; 622700, 221610; 622340, 222360; 624520, 222650. Plan "B" 603010, 229980; 603830, 229740; 604340, 229480; 603160, 229400; 603730, 229470; 604360, 229330; 603050, 229160; 604210, 229050; 604180, 228820. Plan "C" 618330, 219890. Plan "C" 618330, 219890. Plan "D" 606110, 228460. Plan "E" 614540, 221260.	To confirm the deposit of a statement and plans on 09/07/98; to admit to no additional public rights of way since.	Ardleigh; Colchester; Frinton and Walton; Little Clacton; Weeley.	00/00/00	Appropriate parishes not stated. The landholding comprises seventeen parcels. The accompanying plans appear to serve both Statement and Statutory Declaration.	link
C/PW 198	258	Unknown.	 John Minter, for self and Co-Trustees. Rivers Hall, Boxted, Colchester, Essex, CO4 5SN. John Minter, Barbara Geraldine Macdonald 	1. The Rivers Hall Estate. 2. Definitive Map Sheets: TL93SE, TM03SW. Grid references:- 600520, 234200; 601090, 233560; 601690, 233140;	To admit to public footpaths and one public byway only.	Boxted; Langham.	00/00/00	The public byway referred to is shown on the Definitive Map as a bridleway. The landholding comprises nine parcels.	Link

-		
Statutory Declaration d 08/07/98 and document marked "NW1	а	
Statement da 08/09/98 and plan.	ted	

Page 65 of 308

. <u></u>		-	1	F		T			
			Minter and Jonathan Charles Minter. Addresses as above.	602270, 233170; 602590, 232870; 600740, 232748; 601190, 232270; 601910, 232470; 601508, 231901.					
C/PW 199	260	Unknown.	 J. J. T. Dillon- Robinson. Full name not stated. Address not stated. As above. 	 The land edged blue on the attached map. Definitive Map Sheets: TL53SW. Grid references:- 553624, 232135; 553603, 231887; 552611, 231036. 	To admit to public footpaths only.	Widdington.	00/00/00	Appropriate parish not stated. The landholding comprises three parcels.	Link
C/PW 199	259	Unknown.	 J. J. T. Dillon- Robinson, Director. Mrs D. G. Dillon- Robinson, Director. Mrs A. J. Birley, Director. P. M. Dillon-Robinson Director. Full names not stated. Addresses not stated. As above. 	1. The land edged brown on the attached map. 2. Definitive Map Sheets: TL53SW. Grid references:- 553650, 232310; 553160, 231950; 553480, 231160.	To admit to public footpaths and public bridleways only.	Widdington.	00/00/00	Appropriate parish not stated. The landholding comprises three parcels.	Link
C/PW 200	261	Unknown.	1. Peter Robert Kemball. Jennifer Kemball. Dunstead, Bures St Mary, Bures, Suffolk, CO8 5JT. 2. As above.	1. Secretaries Farm, Bures Hamlet. 2. Definitive Map Sheets: TL83NE, SE, TL93NW, SW. Grid reference:- 590180, 234750.	To admit to public footpaths only.	Bures Hamlet; Lamarsh.	00/00/00	One appropriate parish - Lamarsh - not stated.	Link
C/PW 200	262	Unknown.	1. Peter Robert Kemball. Jennifer Kemball. Dunstead, Bures St Mary, Bures, Suffolk, CO8 5JT. 2. As above.	1. Secretaries Farm, Bures Hamlet. 2. Definitive Map Sheets: TL83NE, SE, TL93NW, SW. Grid reference:- 590180, 234750.	To confirm the deposit of a statement and plan on or about 30/11/98; to admit to no additional public rights of way since 30/11/98.	Bures Hamlet; Lamarsh.	00/00/00	One appropriate parish - Lamarsh - not stated.	Link

_			
	Statement da 18/08/98 and plan titled "Pri Hall Farms Widdington".		
	Statement da 13/10/98 and plan titled "Pri Hall Farms Widdington".		
	Statement da 30/11/98 and plan.	ted	
	Statutory Declaration d 14/11/00.	ated	

Page 66 of 308

	264	15/12/98 Unknown.	Kemball. Jennifer Kemball. Dunstead, Bures St Mary, Bures, Suffolk, CO8 5JT. 2. As above. 1. Mark Ian Avery, Director. 9 Lawson Street, Raunds, Northamptonshire. 2. Not stated. Assumed to be RSPB. Address as above. 1. An unidentified person, surname Brown,	Bures Hamlet. 2. Definitive Map Sheets: TL83NE, SE, TL93NW, SW. Grid reference:- 590180, 234750. 1. Old Hall Marshes Nature Reserve, Essex. 2. Definitive Map Sheet: TL91SE. Grid reference:- 597650, 212550. 1. Land at Ashingdon. 2. Definitive Map	deposit of a statement and plan on or about 30/11/98; to admit to no additional public rights of way since 30/11/98. To admit to public footpaths only.	Salcott; Tollesbury. Ashingdon; Hawkwell;	00/00/00	Parish - Lamarsh - not stated. No plan is attached to the document although referred to therein.	Link	
			person, surname Brown, for and on behalf of Crowstone Properties Limited. Full name not stated. Baryta House, 29 Victoria Avenue, Southend on Sea, Essex, SS2 6AR. 2. Crowstone Properties Limited. Address as above.	2. Definitive Map Sheet: TQ89SE. Grid references:- 585866, 193002; 586231, 192287; 586124, 192653.	and.			Parish - Hawkwell - not stated. The document states that the land lies in the Parish of Rochford. The document is headed "DEPOSIT OF STATUTORY DECLARATION AND PLANS" but is in the form of a statement and has been treated as such. The landholding comprises three parcels.		
N 202	274	04/02/99	 William John Braby, a Director of Crowstone Properties Limited. Baryta House, Victoria Avenue, Southend-on-Sea, Essex, Crowstone Properties Limited. 	1. Land at Ashingdon. 2. Definitive Map Sheet: TQ89SE. Grid references:- 585866, 193002; 586231, 192287; 586124, 192653.	To confirm the deposit of a statement and plans on 21/12/98; to admit to no additional public rights of way since the	Ashingdon; Hawkwell;	00/00/00	One appropriate parish - Hawkwell - not stated. Previously catalogued under C/PW 208 The landholding comprises three	Link	

Statutory Declaration d 13/11/06. The plan is missing.	ated	
Statement da 11/12/98 and plan titled "RS OLD HALL MARSHES RESERVE".	SPB	
Statement da 10/12/98 and three plans.	ted	
Statutory Declaration d 29/01/99 and three plans.	ated	

Page 67 of 308

			Address as above.		statement dated 21/12/98.			parcels.	
C/PW 203	266	Unknown.	1. John Hallam Mercer Norris as Trustee for the time being of the Round 1969 Settlement. C/o Strutt and Parker, Coval Hall, Chelmsford, Essex, CM1 2QF. Rae Lionel Haggard Lyster as Trustee for the time being of the Round 1969 Settlement. C/o Strutt and Parker, Coval Hall, Chelmsford, Essex, CM1 2QF. 2. The Trustees for the time being of the Round 1969 Settlement. Address as above.	1. The Birch Estate. 2. Definitive Map Sheets: TL91NW, NE, TL92SW, SE. Grid references:- 592626, 222141; 593294, 222129, 592814, 221305; 593578, 221366; 598844, 220195; 595927, 220783; 596914, 220487; 593650, 220568; 594122, 220811; 594104, 220372; 592884, 220028; 592155, 218962; 592396, 218653; 593420, 218967; 593353, 218151; 594684, 219173; 595847, 219352; 596387, 218856.	To admit to public footpaths, public bridleways and public byways only.	Birch; Copford; Layer Breton; Layer de la Haye; Layer Marney.	00/0 0/00	Two appropriate parishes - Layer Breton and Layer Marney - not stated. No byways are shown within the landholding on the accompanying plan although referred to in the document. The landholding comprises nineteen parcels.	Link
C/PW 203	267	Unknown.	 An unidentified person, a Trustee for the time being of the Round 1969 Settlement. Name not stated. Address not stated. An unidentified person, a Trustee for the time being of the Round 1969 Settlement. Full name not stated. Address not stated. The Round 1969 Settlement. Address not stated. 	1. The Birch Estate. 2. Definitive Map Sheets: TL91NW, NE, TL92SW, SE. Grid references:- 592626, 222141; 593294, 222129, 592814, 221305; 593578, 221366; 598844, 220195; 595927, 220783; 596914, 220487; 593650, 220568; 594122, 220811; 594104, 220372; 592884, 220028; 592155, 218962; 592396, 218653; 593420, 218967; 593353, 218151; 594684, 219173; 595847, 219352;	To confirm the deposit of a statement and plan on 13/11/98; to admit to no additional public rights of way since the statement dated 13/11/98.	Birch; Copford; Layer Breton; Layer de la Haye; Layer Marney.	00/00/00	Appropriate parishes not stated. No byways are shown within the landholding on the accompanying plan although referred to in the document. The depositors have not stated their names and their signatures are indecipherable The landholding comprises nineteen parcels.	Link

Statement da 09/11/98 and plan titled "BIRCH ESTATE".	ted
Statutory Declaration d 20/01/99 and plan titled "BIRCH ESTATE".	ated


Page 68 of 308

	1	1	-				1		1
				596692, 219854; 596387, 218856.					
C/PW 203	268	21/01/09	1. John Hallam Mercer Norris as Trustee of the Round 1969 Settlement. C/o Strutt and Parker LLP, Coval Hall, Chelmsford, Essex, CM1 2QF. Walter Robert Alexander Ross as Trustee of the Round 1969 Settlement. C/o Strutt and Parker LLP, Coval Hall, Chelmsford, Essex, CM1 2QF. Maxwell Colin Bernard Ward as Trustee of the Round 1969 Settlement. C/o Strutt and Parker LLP, Coval Hall, Chelmsford, Essex, CM1 2QF. Maxwell Colin Bernard Ward as Trustee of the Round 1969 Settlement. C/o Strutt and Parker LLP, Coval Hall, Chelmsford, Essex, CM1 2QF. 2. The Trustees of the Round 1969 Settlement. Address as above.	1. The Birch Estate. 2. Definitive Map Sheets: TL91NW, NE, TL92SW, SE. Grid references:- 592626, 222141; 593294, 222129, 592814, 221305; 593578, 221366; 598844, 220195; 595927, 220783; 596914, 220487; 593650, 220568; 594122, 220811; 594104, 220372; 592884, 220028; 592155, 218962; 593420, 218967; 593353, 218151; 594684, 219173; 595847, 219352; 596692, 219854; 595216, 219260.	To admit to public footpaths and public bridleways only.	Copford; Layer Breton; Layer de la Haye; Layer Marney.	00/00/00	One appropriate parish - Layer Marney - not stated. The landholding comprises nineteen parcels.	Link
C/PW 203	269	16/04/09	1. John Hallam Mercer Norris as Trustee of the Round 1969 Settlement. C/o Strutt and Parker LLP, Coval Hall, Chelmsford, Essex, CM1 2QF. Walter Robert Alexander Ross as Trustee of the Round 1969 Settlement. C/o Strutt and Parker LLP,	1. The Birch Estate. 2. Definitive Map Sheets: TL91NW, NE, TL92SW, SE. Grid references:- 592626, 222141; 593294, 222129, 592814, 221305; 593578, 221366; 598844, 220195; 595927, 220783; 596914, 220487; 593650, 220568; 594122, 220811; 594104, 220372;	To confirm the deposit of a statement and plan on 20/01/09; to admit to no additional public rights of way since.	Birch; Copford; Layer Breton; Layer de la Haye; Layer Marney.	00/00/00	The landholding comprises eighteen parcels.	Link

Statement dated
19/01/99 and plan titled "BIRCH ESTATE".
Statutory Declaration dated 15/04/09 and plaan titled "BIRCH ESTATE".n titled "BIRCH ESTATE".

Page 69 of 308

			Coval Hall, Chelmsford, Essex, CM1 2QF. Maxwell Colin Bernard Ward as Trustee of the Round 1969 Settlement. C/o Strutt and Parker LLP, Coval Hall, Chelmsford, Essex, CM1 2QF. 2. The Trustees of the Round 1969 Settlement. Address as above.	592884, 220028; 592155, 218962; 592396, 218653; 593420, 218967; 593353, 218151; 594684, 219173; 595847, 219352; 596692, 219854.					
C/PW 204	270	06/01/99	1. Barry James Lewington. Jennifer Helen Lewington. Gusted Hall, Gusted Hall Lane, Hockley, SS5 4JC. 2. As above.	 Land at Gusted Hall. Definitive Map Sheet: TQ89SW. Grid reference:- 584135, 190605. 	To admit to no public rights of way over the land.	Rochford.	00/00/00	The document is headed "DEPOSIT OF STATUTORY DECLARATION AND PLANS" but is in the form of a statement and has been treated as such.	Link
C/PW 205	271	Unknown.	 An unidentified person, for and on behalf of Land Management Limited. Name not stated. Address not stated. Land Mangement Limited. Address not stated. 	1. Maydays Farm and East Mersea Hall, Mersea Island, Colchester. 2. Definitive Map Sheets: TM01NW, NE, SW, SE. Grid references:- 603204, 215520; 605054, 214793; 603781, 213836; 604407, 213902; 605542, 241285; 602731, 213177.	To admit to public footpaths only.	East Mersea; West Mersea.	00/00/00	Appropriate parishes not stated. The depositor has not stated their name and their signature is indecipherable. The landholding comprises six parcels.	Link
C/PW 205	272	Unknown.	 An unidentified person, for and on behalf of Land Management Limited. Name not stated. Address not stated. Land Mangement Limited. 	 Maydays Farm and East Mersea Hall, Mersea Island, Colchester. Definitive Map Sheets: TM01NW, NE, SW, SE. Grid references:- 	To confirm the deposit of a statement and plan on 19/01/99.	East Mersea; West Mersea.	00/00/00	Appropriate parishes not stated. The depositor has not stated their name and their signature is indecipherable.	Link



Page 70 of 308

			Address not stated.	603204, 215520; 605054, 214793; 603781, 213836; 604407, 213902; 605542, 241285; 602731, 213177.				The landholding comprises six parcels.	
C/PW 206								No documents are catalogued in Deeds Registry or in ELS List under C/PW 206.	
C/PW 207	273	29/01/99	 C. J. Tabor. Full name not stated. Sutton Hall, Rochford, Essex. As above. 	1. Sutton Hall Farm. 2. Definitive Map Sheets: TQ88NE, TQ89SE, TQ98NW, TQ99SW. Grid references:- 589367, 189725; 588419, 189326; 589108, 189069.	To admit to public footpaths only.	Sutton.	00/00/00	The document is headed "DEPOSIT OF STATUTORY DECLARATION AND PLANS" but is in the form of a statement and has been treated as such. The landholding comprises three parcels.	Link
C/PW 208	<mark>274</mark>							Now catalogued under C/PW 202.	
C/PW 209	275	29/01/99	 Gillian Tabor. Sutton Hall, Rochford, Essex. As above. 	1. Spinnels Farm. 2. Definitive Map Sheets: TM12NE, TM13SE. Grid references:- 616183, 230569; 616170, 230267; 616588, 229668; 616967, 229432. 616578, 230031*.	To admit to public footpaths only.	Wix.	00/00/00	The document is headed "DEPOSIT OF STATUTORY DECLARATION AND PLANS" but is in the form of a statement and has been treated as such. The landholding comprises five parcels. The grid reference marked * is for a parcel only partly edged red; for reference purposes its extent has been	Link

Statement da 21/05/98 and plan.	ted
Statement da 26/05/97 and plan.	ted

Page 71 of 308

								presumed.	
C/PW 210	276	29/01/99	 C. J. Tabor. Full name not stated. Sutton Hall, Rochford, Essex. As above. 	1. Rochford Hall Farm. 2. Definitive Map Sheet: TQ89SE. Grid references:- 586081, 190933; 585348, 190257; 586363, 190324; 587078, 190435.	To admit to public footpaths only.	Rochford	00/00/00	The document is headed "DEPOSIT OF STATUTORY DECLARATION AND PLANS" but is in the form of a statement and has been treated as such. The landholding comprises four parcels.	Link
C/PW 211	277							Document missing as at 06/05/15.	
C/PW 212	278							Document missing as at 06/05/15.	
C/PW 213								No documents are catalogued in Deeds Registry or in ELS List under C/PW 213.	
C/PW 214	279	Unknown.	 An unidentified person, a Director, McMullen & Sons, Limited. Name not stated. Old Cross, Hertford, Hertfordshire. McMullen & Sons, Limited. Address as above. 	 Land situate on the North side of Mott Street, Sewardstone, Chingford. Definitive Map Sheet: TQ39NE. Grid reference:- 538578, 198318. 	To admit to no public rights of way over the land.	Waltham Abbey.	00/00/00	Appropriate parish not stated. The depositor has not stated their name and their signature is indecipherable.	link
C/PW 214	280	Unknown.	1. Kenneth Michael Colbourne, a Director, McMullen & Sons, Limited, duly authorised on behalf of McMullen & Sons, Limited.	 Land on the North side of Mott Street, Sewardstone, Chingford, Essex. Definitive Map Sheet: TQ39NE. 	To confirm the deposit of a statement and plan dated 05/02/99 on 09/02/99; to	Waltham Abbey.	00/00/00	Appropriate parish not stated.	link

Statement da 21/05/98 and plan.	ted
Statement da 05/02/99 and plan.	ted
Statutory Declaration d 25/10/99 and plan marked "KMC".	ated

Page 72 of 308

			26 Old Cross, Hertford, Hertfordshire, SG14 1RD. 2. McMullen & Sons, Limited. Address as above.	Grid reference:- 538578, 198318.	admit to no additional public rights of way since the statement dated 05/02/99.				
C/PW 215	281	Unknown.	 An unidentified person, a Director, McMullen & Sons, Limited. Name not stated. 26 Old Cross, Hertford, Hertfordshire. McMullen & Sons, Limited. Address as above. 	 Land situate adjoining the Hare Public House, Hare Street Springs, Harlow. Definitive Map Sheet: TL40NW. Grid reference:- 543939, 209824. 	To admit to no public rights of way over the land.	Harlow.	00/00/00	The depositor has not stated their name and their signature is indecipherable.	link
C/PW 215	282	Unknown.	 Kenneth Michael Colbourne, a Director, McMullen & Sons, Limited, duly authorised on behalf of McMullen & Sons, Limited. Old Cross, Hertford, Hertfordshire, SG14 1RD. McMullen & Sons, Limited. Address as above. 	 Land adjoining The Hare Public House, Hare Street Springs, Harlow, Essex. Definitive Map Sheet: TL40NW. Grid reference:- 543939, 209824. 	To confirm the deposit of a statement and plan dated 05/02/99 on 09/02/99; to admit to no additional public rights of way since the statement dated 05/02/99.	Harlow.	00/00/00		link
C/PW 216	283	Unknown.	 An unidentified person, a Director, McMullen & Sons, Limited. Name not stated. 26 Old Cross, Hertford, Hertfordshire. McMullen & Sons, Limited. Address as above. 	 The Owl Caravan Site and the land adjoining The Owl public house, Lippitts Hill, High Beach, Essex. Definitive Map Sheets: TQ39NE, TQ49NW. Grid reference:- 539927, 196946. 	To admit to no public rights of way over the land.	Waltham Abbey.	00/00/00	Appropriate parish not stated. The depositor has not stated their name and their signature is indecipherable.	link
C/PW 216	284	Unknown.	1. Kenneth Michael Colbourne, a Director, McMullen & Sons, Limited, duly authorised on behalf of McMullen &	1. The land known as The Owl Caravan Site and the Land adjoining The Owl Public House, Lippitts	To confirm the deposit of a statement and plan dated 05/02/99 on	Waltham Abbey.	00/00/00	Appropriate parish not stated.	link

Statement da 05/02/99 and plan.	ted
Statutory Declaration d 25/10/99 and plan marked "KMC".	ated
Statement da 05/02/99 and plan.	ted
Statutory Declaration d 25/10/99 and plan marked "KMC".	ated

Page 73 of 308

			Sons, Limited. 26 Old Cross, Hertford, Hertfordshire, SG14 1RD. 2. McMullen & Sons, Limited. Address as above.	Hill, High Road, Essex. 2. Definitive Map Sheets: TQ39NE, TQ49NW. Grid reference:- 539927, 196946.	09/02/99; to admit to no additional public rights of way since the statement dated 05/02/99.				
C/PW 217	285	Unknown.	1. Hugh Gray. Gillian Gray. Garnons Cotttage, Garnons Chase, Wormingford, Nr Colchester, Essex, CO6 3AR. 2. As above.	 The access shown on the attached map. Definitive Map Sheet: TL93SW. Grid reference:- 593533, 233039. 	To give notice pursuant to the Highways Act 1980 that the access shown has not been dedicated to the public.	Wormingford.	00/00/00	Countryside Stewardship agreement with the Ministry of Agriculture, Reference No. 13/194/0008. Unless the agreement is terminated earlier, the access lasts until 19/03/08.	link
C/PW 218	286	Unknown.	 Nicholas Westwood Smith, authorised by Spero Trustee Company to make this Statement on their and his own behalf as Trustees. High Street, Clare, Sudbury, Suffolk, CO10 8NZ. Nicholas Westwood Smith. Address as above. Spero Trustee Company. Leda House, Station Road, Cambridge. 	1. The legal estate of the lands edged blue on the map annexed to the statement. 2. Definitive Map Sheets: TL74NE, SE, TL84NW, SW. Grid references:- 579492, 244806; 580751, 244954; 579584, 244213; 580623, 243698; 579454, 243417.	To admit to public footpaths and public bridleways only.	Belchamp Otten; Belchamp St Paul; Pentlow.	00/00/00	Appropriate parishes not stated. The landholding is referred to as Paynes Manor and Pauls Hall Farms on the plan.	link
C/PW 218	291	Unknown.	 Nicholas Westwood Smith, authorised by Spero Trustee Company to make this Statutory Declaration on its and his own behalf as Trustees. High Street, Clare, 	1. Paynes Manor and Pauls Hall Farms. 2. Definitive Map Sheets: TL74NE, SE, TL84NW, SW. Grid references:- 579492, 244806; 580751, 244954; 579584, 244213;	To confirm the making of a statement and plan dated 10/03/99 on 10/03/99; to admit to no additional public footpaths and	Belchamp Otten; Belchamp St Paul; Pentlow.	00/00/00	Appropriate parishes not stated. Previously catalogued under C/PW 223.	link

Statement of Non Intention to Dedicate a Right of Way pursuant to the Highways Act 1980 dated 06/03/99 and plan.
Statement dated 10/03/99 and plan.
Statutory Declaration dated 16/04/99. No plan deposited.

Page 74 of 308

						r			
			Suffolk. 2. Nicholas Westwood Smith. Address as above. Spero Trustee Company. Leda House, Station Road, Cambridge.	580623, 243698; 579454, 243417.	public bridleways since.				
C/PW 219	287	19/04/99	1. Simon Ernest Johnson, Managing Director, Little Baddow Hall Fruit Farms Ltd. Puddock`s Tail, Church Road, Little Baddow, Chelmsford, Essex, CM3 4BE. 2. Little Baddow Hall Fruit Farms Ltd. Address as above.	 Not stated. Assumed to be Little Baddow Hall Fruit Farm. Definitive Map Sheet: TL70NE. Grid reference:- 576345, 207814. 	To admit to public footpaths only.	Little Baddow.	00/00/00		link
C/PW 220	288	07/04/99	 Florence Emily Grace Beckwith. Little Coombes, 81 Stambridge Road, Rochford, Essex, SS4 1DY. As above. 	1. Land at Coombes Farm. 2. Definitive Map Sheet: TQ89SE. Grid references:- 588880, 191260; 588480, 191050; 588420, 190620.	To admit to public footpaths only.	Rochford; Stambridge.	00/00/00	The document is headed "DEPOSIT OF STATUTORY DECLARATION AND PLANS" but is in the form of a statement and has been treated as such. The landholding comprises three parcels.	link
C/PW 220	292	22/06/99	 Florence Emily Grace Beckwith. Address not stated. As above. 	1. Coombes Farm. 2. Definitive Map Sheet: TQ89SE. Grid references:- 588880, 191260; 588480, 191050; 588420, 190620.	To confirm the deposit of a statement and plan on 29/03/99; to admit to no additional public rights of way since the statement dated 29/03/99.	Rochford; Stambridge.	00/00/00	Appropriate parishes not stated. The statement referred to was headed "DEPOSIT OF STATUTORY DECLARATION AND PLANS" but has been treated as a Statement. The landholding comprises three	link

Statement da 15/04/99 and plan.	ted
Statement da 29/03/99 and plan.	ted
Statutory Declaration d 10/06/99 and plan.	

Page 75 of 308

		1		1	1	1	•		
								parcels. Previously catalogued in ELS List under C/PW 224.	
C/PW 221	289	17/05/99	1. Michael Purkiss. Hawkwell Hall Fm, Rectory Rd, Hockley, Essex. 2. As above.	 Land adjacent to Clements Hall. Definitive Map Sheet: TQ89SE. Grid reference:- 585537, 192054. 	To admit to public footpaths only.	Hawkwell.	00/00/00		link
C/PW 222	290	Unknown.	 An unidentified person, Chairman of the Trustees of the Castle House Trust, Dedham, Colchester, Essex. Name not stated. Address not stated. The Trustees of the Castle House Trust, Dedham, Colchester, Essex. Address not stated. 	1. Land at Castle House. 2. Definitive Map Sheet: TM03SE. Grid references:- 606049, 232304; 605893, 232027; 606060, 232084.	To admit to public footpaths only.	Dedham.	00/00/00	The depositor has not stated their name and their signature is indecipherable. The landholding comprises three parcels.	link
C/PW 222	297	Unknown.	 An unidentified person, Chairman to the Trustees of the Castle House Trust, Dedham, Colchester, Essex. Name not stated. Address not stated. The Trustees of the Castle House Trust, Dedham, Colchester, Essex. Address not stated. 	1. Land at Castle House. 2. Definitive Map Sheet: TM03SE. Grid references:- 606049, 232304; 605893, 232027; 606060, 232084.	To confirm the deposit of a statement and plan on 16/04/99; to admit to no additional public rights of way since.	Dedham.	00/00/00	The depositor has not stated their name and their signature is indecipherable. Previously catalogued under C/PW 227. The landholding comprises three parcels.	link
C/PW 223	<mark>291</mark>							Now catalogued under C/PW 218.	

Statement da 26/11/98 and plan.		
Statement da 14/04/99 and plan.	ted	
Statutory Declaration d 13/05/99 and plan.	ated	

Page 76 of 308

C/PW 224	<mark>292</mark>							Now catalogued under C/PW 220.		
C/PW 225	293	Unknown.	 A. Hyde-Parker. Full name not stated. Smeetham Hall, Bulmer, Essex. As above. 	 Land at Smeetham Hall. Definitive Map Sheets: TQ84SW, SE. Grid references:- 584964, 241943; 584314, 241235. 	To admit to public bridleways only.	Bulmer.	00/00/00	The landholding comprises two parcels.	link	
C/PW 226	294	22/01/87	 An unidentified person on behalf of The Woodland Trust. Name not stated. Autumn Park, Dysart Road, Grantham, Lincolnshire. NG31 6LL. The Woodland Trust. Address as above. 	 Stour Wood at Wrabness. Definitive Map Sheet: TM13SE. Grid reference:- 619090, 231310. 	To admit to no public rights of way over the land except for those shown as such on the plan.	Ramsey and Parkeston; Wrabness.	00/00/00	One appropriate parish - Ramsey and Parkeston - not stated. The document is undated and unsigned. Accompanied by a covering letter dated 21/01/87 from The Woodland Trust, West Bradenham, Norfolk.	link	
C/PW 226	296	03/04/09	 Averil Harold, Legal Administrator authorised to sign on behalf of the Woodland Trust. Autumn Park, Dysart Road, Grantham, Lincolnshire. NG31 6LL. The Woodland Trust. Address as above. 	 Stour Wood, Wrabness. Definitive Map Sheet: TM13SE. Grid reference:- 619090, 231310. 	To confirm the deposit of a statutory declaration and plan on 12/05/99; to admit to no additional public rights of way since other than those footpaths marked in the appropriate colour on the plan accompanying this declaration.	Ramsey and Parkeston; Wrabness.	00/00/00	One appropriate parish - Ramsey and Parkeston - not stated.	link	

Statement da 07/06/99 and plan.	ted
Statement (undated) and plan.	3
Statutory Declaration d 23/03/09 and plan.	ated

Page 77 of 308

C/PW 226	295	19/05/99	 Wendy Higlett, Legal Administrator authorised to sign on behalf of the Woodland Trust. Address not stated. The Woodland Trust. Address not stated. 	1. Stour Wood, Wrabness, Essex. 2. Definitive Map Sheet: TM13SE. Grid reference:- 619090, 231310.	To confirm the deposit of a statement and plan on 19/05/93; to admit to no additional public rights of way since the statement dated 19/05/93.	Ramsey and Parkeston; Wrabness.	00/00/00	One appropriate parish - Ramsey and Parkeston - not stated. At the time of writing (10/03/14), the statement dated 19/05/93 and plan are not filed with the deposited documents.	link
C/PW 227	<mark>297</mark>							Now catalogued under C/PW 222.	
C/PW 228	298	28/07/99	1. Wendy Higlett, Legal Administrator authorised to sign on behalf of the Woodland Trust. Autumn Park, Dysart Road, Grantham, Lincolnshire, NG31 6LL. 2. The Woodland Trust. Address as above.	 The Paddock, Canewdon. Definitive Map Sheet: TQ99SW. Grid reference:- 590632, 194658. 	To admit to no public rights of way over the land.	Canewdon.	00/00/00		link
C/PW 228	299	03/04/09	1. Averil Harold, Legal Administrator authorised to sign on behalf of the Woodland Trust. Autumn Park, Dysart Road, Grantham, Lincolnshire, NG31 6LL. 2. The Woodland Trust. Address as above.	 Paddock Copse, Canewdon, Ashingdon. Definitive Map Sheet: TQ99SW. Grid reference:- 590632, 194658. 	To confirm the deposit of a statement and plan on 26/07/99; to admit to no additional public rights of way since the statement dated 26/07/99.	Canewdon.	00/00/00		link
C/PW 229	678	13/08/08	1. Julia Ann Biddle. David Michael Biddle. Tye Hall Farm, Roxwell, Chelmsford, CM1 4NH. 2. As above.	 Tye Hall Farm, Roxwell, Chelmsford, Essex. Definitive Map Sheet: TL60NW. Grid reference:- 563401, 207897. 	To admit to public footpaths only.	Roxwell.	00/00/00	Title Number EX610177.	link

Statutory Declaration d 12/05/99 and plan.	ated
Statement da 26/07/99 and plan.	ted
Statutory Declaration d 23/03/09 and plan.	
Statement da 21/07/08 and plan.	ted

Page 78 of 308

C/PW 229	301	15/01/09	 Julia Ann Biddle. David Michael Biddle. Addresses not stated. As above. 	 Tye Hall Farm, Roxwell, Chelmsford, Essex. Definitive Map Sheet: TL60NW. Grid reference:- 563401, 207897. 	To confirm the deposit of a statement and plan on 13/08/08; to correct the omission of Footpath 22, Roxwell from the plan deposited on 13/08/08; to admit to no additional public rights of way since the statement dated 13/08/08.	Roxwell.	00/00/00	Title Number EX610177.	link
C/PW 229	300	Unknown.	 Vanessa Ann Reburn as a Trustee of Mrs A M Hobbins 1987 Settlement. Lincoln`s Inn Fields, London, WC2A 3LH. The Trustees of Mrs A M Hobbins 1987 Settlement. Address as above. 	1. Tye Hall Farm. 2. Definitive Map Sheet: TL60NW. Grid reference:- 563401, 207897.	To admit to public footpaths only.	Roxwell.	00/00/00	Appropriate parish not stated.	link
C/PW 230	302	Unknown.	 E.J. Jowers (Mrs). W.L. Jowers. Full names not stated. Addresses not stated. As above. 	 Bower Hall Farm and other lands, Mersea Island, Colchester. Definitive Map Sheets: TM01NW, SW. Grid references:- 602600, 215246; 600773, 213666; 602409, 213122. 	To admit to public footpaths, public bridleways, roads used as public paths and public byways only.	West Mersea.	00/00/00	Appropriate parish not stated, The document refers to public footpaths, public bridleways, roads used as public paths and public byways but only public footpaths are shown on the accompanying plan. The landholding comprises three parcels.	link

Statutory Declaration d 09/01/09 and plan.	ated
Statement da 29/04/99 and plan.	ted
Statement da 16/09/99 and plan.	ted

Page 79 of 308

C/PW 230	303	Unknown.	 E.J. Jowers (Mrs). W.L. Jowers. Full names not stated. Addresses not stated. As above. 	 Bower Hall Farm and other lands, Mersea Island, Colchester. Definitive Map Sheets: TM01NW, SW. Grid references:- 602600, 215246; 600773, 213666; 602409, 213122. 	To confirm the deposit of a statement and plans on an unspecified date.	West Mersea.	00/00/00	Appropriate parish not stated. The landholding comprises three parcels.	link
C/PW 231	304	Unknown.	 John Cresswell. Hilda Frances Cresswell. Trudi Anne Cresswell. Addresses not stated. As above. 	 Maynhoods, Inworth Lane, Wakes Colne, and land at Little Catleys Farm, White Colne, Colchester. Definitive Map Sheet: TL83SE Grid references:- 587679, 230982; 589425, 230721. 	To admit to public footpaths, public bridleways, roads used as public paths and public byways only.	Wakes Colne; White Colne.	00/00/00	The document refers to public footpaths, public bridleways, roads used as public paths and public byways but only public footpaths are shown on the accompanying plan. The landholding comprises two parcels.	link
C/PW 231	305	Unknown.	 John Cresswell. Hilda Frances Cresswell. Trudi Anne Cresswell. Addresses not stated. As above. 	1. Land at Maynhoods, Inworth Lane, Wakes Colne, and land at Little Catleys Farm, White Colne, Colchester. 2. Definitive Map Sheet: TL83SE Grid references:- 587679, 230982; 589425, 230721.	To confirm the deposit of a statement and plan on 21/10/99.	Wakes Colne; White Colne.	00/00/00	The landholding comprises two parcels.	

Statutory Declaration d 30/09/99 and plan.	ated
Statement da 21/10/99 and plan.	ted
Statutory Declaration d 28/10/99 and plan.	ated

Page 80 of 308

C/PW 232	307	Unknown.	 Thomas Malcolm Howie. Chappel Farm, Little Totham, Maldon, Essex. Thomas Malcolm Howie. Address as above. George Vaughan Bunting. Cobbs Farm, Goldhanger, Maldon, Essex. Nigel Patrick Bunting. Highams Farm, Goldhanger, Maldon, Essex. 	1. "Highams Farm" Goldhanger Maldon Essex. 2. Definitive Map Sheets: TL90NW, TL91SW. Grid reference:- 591140 209350.	To admit to public footpaths only.	Goldhanger; Tolleshunt Major.	00/00/00	The document is undated. Deposited contemporan- eously with the accompanying Statutory Declaration dated 14/04/94.	link
C/PW 232	306	Unknown.	 Thomas Malcolm Howie. Chappel Farm, Little Totham, Maldon, Essex. George Vaughan Bunting. Cobbs Farm, Goldhanger, Maldon, Essex. Nigel Patrick Bunting. Highams Farm, Goldhanger, Maldon, Essex. Goldhanger, Maldon, Essex. Xigel Patrick Bunting. Highams Farm, Goldhanger, Maldon, Essex. As above. 	1. "Highams Farm" Goldhanger Maldon Essex. 2. Definitive Map Sheets: TL90NW, TL91SW. Grid reference:- 591140 209350.	To confirm the contemporan- eous deposit of a statement and plan herewith; to admit to no additional public rights of way since.	Goldhanger; Tolleshunt Major.	00/00/00	One appropriate parish - Tolleshunt Major - not stated. Deposited contemporan- eously with the accompanying undated Statement, discrete number 307.	link

Statement (undated) and plan.		
Statutory Declaration d 14/04/94 and plan.	ated	

Page 81 of 308

C/PW 232	308	Unknown.	1. Thomas Malcolm Thomas Malcolm Howie. Chappel Farm, Little Totham, Maldon, Essex. George Vaughan Bunting. Cobbs Farm, Goldhanger, Maldon, Essex. Nigel Patrick Bunting. Highams Farm, Goldhanger, Maldon, Essex.	 "Highams Farm" Goldhanger, Maldon, Essex. Definitive Map Sheets: TL90NW, TL91SW. Grid reference:- 591140 209350. 	To confirm the deposit of a statement and plan on 05/05/94; to admit to no additional public rights of way since.	Goldhanger; Tolleshunt Major.	00/00/00	One appropriate parish - Tolleshunt Major - not stated.	link
C/PW 232	960	Unknown.	 Wendy Ann Taylor. Address not stated. Wendy Ann Taylor; Richard David Taylor. Address not stated. 	 Highams Farm Goldhanger Road Goldhanger Essex CM9 8AL. Definitive Map Sheets: TL90NW, TL91SW. Grid reference:- 591140 209350. 	To admit to public footpaths only.	Goldhanger; Tolleshunt Major.	00/00/00		link
C/PW 232	309	Unknown.	 Wendy Ann Taylor. Address not stated. Wendy Ann Taylor; Richard David Taylor. Address not stated. 	1. Highams Farm, Goldhanger, Maldon, Essex CM9 8AL. 2. Definitive Map Sheets: TL90NW, TL91SW. Grid reference:- 591140 209350.	To confirm the deposit of a statement and plans on 25/04/00 by P H Bunting; to admit to no additional public rights of way since the statement dated 14/04/94.	Goldhanger; Tolleshunt Major.	00/00/00	One appropriate parish - Tolleshunt Major - not stated.	link

Statutory Declaration d 25/04/00 and plan.	
Statement da 27/02/06 and plans.	
Statutory Declaration d 28/02/06 and plans.	

Page 82 of 308

C/PW 233	311	12/11/99	 Stephen William Home, duly authorised agent of C van der Lely NV. C/o Robinson and Hall, 118 Bromham Road, Bedford, MK 40 2QN. C van der Lely NV. Weverskade 10, 3155 PD Maaslance, Holland. Address as above. 	1. All that land known as Rumbolds, Riffhams, Hammonds and Phillows Farms, Little Baddow, Chelmsford, Essex, shown edged red on the plan produced with this Deposit; all that land at Hurrells Lane, Little Baddow, Chelmsford, Essex, shown edged blue on the Plan; all that land at Hurrells Lane, Little Baddow, Chelmsford, Essex, shown edged green on the Plan. 2. Definitive Map Sheets: TL70NW, NE. Grid references:- 574880, 207660; 575750, 207800; 575730, 207380; 576300, 207400; 575420, 206360; 575730, 207070; 576230, 206990.	To admit to public footpaths and public bridleways only.	Boreham; Danbury; Little Baddow; Sandon.	00/00/00	Three appropriate parishes - Boreham, Danbury and Sandon - not stated. The landholding comprises eight parcels.	link
----------	-----	----------	--	---	---	---	----------	--	------

Page 83 of 308

C/PW 233	310	16/12/99	1. Stephen William Home, Chartered Surveyor, the duly authorised agent of C van der Lely NV, C/o Robinson and Hall, 118 Bromham Road, Bedford, MK 40 2QN. 2. C van der Lely NV. Weverskade 10, 3155 PD Maaslance, Holland, C/o Robinson and Hall. Address as above.	1. All that land known as Rumbolds, Riffhams, Hammonds and Phillows Farms, Little Baddow, Chelmsford, Essex, shown edged red on the plan produced with this Declaration; all that land at Hurrells Lane, Little Baddow, Chelmsford, Essex, shown edged blue on the plan produced with this Declaration; all that land at Hurrells Lane, Little Baddow, Chelmsford, Essex, shown edged green on the plan produced with this Declaration. 2. Definitive Map Sheets: TL70NW, NE. Grid references:- 574880, 207660; 574330, 206150; 575730, 207380; 576300, 207400; 575420, 206360; 575730, 207070; 576230, 206990.	To confirm the deposit of a statement and plan on 10/11/99; to admit to no additional public rights of way since the statement dated 08/11/99.	Boreham; Danbury; Little Baddow; Sandon.	00/00/00	Three appropriate parishes - Boreham, Danbury and Sandon - not stated. The landholding comprises eight parcels.	link
----------	-----	----------	--	---	---	---	----------	--	------

Statutory Declaration da 06/12/99 and plan (number 6883/1A).	

Page 84 of 308

C/PW 233	312	30/11/09	 Stephen William Home, Chartered Surveyor, the duly authorised agent of C van der Lely NV, C/o Robinson and Hall LLP, Bromham Road, Bedford, MK 40 2QN. C van der Lely NV. Weverskade 110, Maassluis, The Netherlands, 3147PA, C/o Robinson and Hall LLP. Address as above. 	1. Rumbolds Farm, Riffhams Farm, Hammonds Farm, Phillows Farm and Land at Hurrells Lane. 2. Definitive Map Sheets: TL70NW, NE. Grid references:- 574880, 207660; 574330, 206150; 575800, 207820; 576270, 207410; 575630, 206580.	To confirm the deposit of a statement and plan on 10/11/99; to admit to changes following a Definitive Map Modification Order and a Public Path Creation Agreement under HA80 S25; to admit to no additional public rights of way since the statement dated 10/11/99 other than those mentioned above.	Boreham; Danbury; Little Baddow; Sandon.	00/00/00	Appropriate parishes not stated. The landholding comprises five parcels.	link
C/PW 234	313	03/12/99	1. Andrew Robert MCTurk. Janet Elizabeth MCTurk. Calcott Hall Farm, Ongar Road, Brentwood, Essex. 2. As above.	 Calcott Hall Farm. Definitive Map Sheets: TQ59NE, SE. Grid reference:- 558244, 194792. 	To admit to no public rights of way over the land.	Brentwood (Unparished).	00/00/00	Appropriate parish not stated. The document states that the land lies in the parish of South Weald.	link
C/PW 234	314	Unknown.	1. Andrew Robert MCTurk. Janet Elizabeth MCTurk. Calcott Hall Farm, Ongar Road, Brentwood, Essex. 2. As above.	1. Calcott Hall Farm. 2. Definitive Map Sheets: TQ59NE, SE. Grid reference:- 558244, 194792.	To confirm the deposit of a statement and plan on 03/12/99; to admit to no additional public rights of way since the statement dated 01/12/99.	Brentwood (Unparished).	00/00/00	Appropriate parish not stated.	link

Statutory Declaration d 27/11/09 and plan (number A/33101/5).	
Statement da 01/12/99 and plan.	ted
Statutory Declaration d 10/12/99 and plan.	ated

Page 85 of 308

C/PW 234	706	18/02/10	1. Andrew Robert McTurk. Janet Elizabeth McTurk. Calcott Hall Farm, Ongar Road, Brentwood, Essex, CM15 9HS. 2. As above.	1. Calcott Hall Farm. 2. Definitive Map Sheets: TQ59NE, SE. Grid reference:- 558244, 194792.	To admit to no public rights of way over the land.	Brentwood (Unparished).	00/00/00	Appropriate parish not stated. The document states that the land lies in the parish of South Weald.	link
C/PW 234	719	09/08/10	1. Mr A. R. McTurk. Mrs J. E. McTurk. Full names not stated. Address not stated. 2. As above.	1. Calcott Hall Farm. 2. Definitive Map Sheets: TQ59NE, SE. Grid reference:- 558244, 194792.	To confirm the deposit of a statement and plan on 18/02/10; to admit to no additional public rights of way since the statement dated 18/02/10.	Brentwood (Unparished).	00/00/00	The corresponding Statement is dated 12/02/10.	link
<mark>C/PW 235</mark>	<mark>952</mark>							Now catalogued under C/PW 108.	
C/PW 235	<mark>317</mark>							Now catalogued under C/PW 108.	
C/PW 235	<mark>316</mark>							Now catalogued under C/PW 108.	
C/PW 236								No documents are catalogued in Deeds Registry or in ELS List under C/PW 236.	
C/PW 237	192	Unknown.	1. The Secretary, Balhaven Ltd. Name not stated. Tideways, Estuary Road, Shotley Gate, Ipswich, Suffolk, IP9 1PZ. 2. Balhaven Limited. Address as above.	 The land shown edged red on the attached plans marked "A" and "B". Definitive Map Sheet: TM13SE. Grid references:- 616646, 232156; 617672, 232382. 	To admit to public footpaths and public bridleways only.	Wrabness.	00/00/00	Appropriate parish not stated. The depositor, whose surname is thought to be Cocksedge, has not stated their name and their signature is indecipherable. Previously catalogued under C/PW 159 in ELS List	link

Statement da 12/02/10 and plan.	ted
Statutory Declaration d 30/07/10 and plan.	ated
Statement comprising a letter from Balhaven Lim dated 23/03/8 and two plans one marked " and one mark "B".	88 5, A"

Page 86 of 308

								whereas C/PW 237 in Deeds Registry.	
C/PW 237	191	Unknown.	 Kenneth Frank Cocksedge, Company Secretary of Balhaven Limited. Tideways, Estuary Road, Shotley Gate, Ipswich, Suffolk. Balhaven Limited. Address as above. 	1. The land shown edged red on the map annexed. 2. Definitive Map Sheet: TM13SE. Grid references:- 616646, 232156; 617672, 232382. Grid references for the land referred to in the letter dated 21/07/94:- 616751, 232106; 617516, 232315.	To confirm the deposit of a statement and 2 plans on 23/03/88; to admit to no additional public rights of way since.	Wrabness.	00/00/00	Appropriate parish not stated. Accompanied by a letter dated 21/07/94 from Balhaven Limited (allocated the discrete number 191A for reference purposes), together with a plan, confirming the recent acquisition of adjoining land and admitting to public footpaths only over it. Previously catalogued under C/PW 159 in ELS List whereas C/PW 237 in Deeds Registry.	link

Statutory Declaration d 20/07/94 and plan.	ated

Page 87 of 308

C/PW 237	194	Unknown.	 Kenneth Frank Cocksedge, Company Secretary of Balhaven Limited. Tideways, Estuary Road, Shotley Gate, Ipswich. Balhaven Limited. Address as above. 	1. The land shown edged in red on the map annexed. 2. Definitive Map Sheet: TM13SE. Grid references:- 616654, 232098; 617637, 232340.	To confirm the deposit of a statement and 2 plans on 23/03/88; to confirm the deposit of a statement and plan on 21/07/94 showing additional land recently purchased; to admit to no additional public rights of way since except for the provisions of a Public Path Diversion Order made by Tendring District Council on 02/12/94, confirmed on 12/07/96.	Wrabness.	00/00/00	Appropriate parish not stated. Previously catalogued under C/PW 159 in ELS List whereas C/PW 237 in Deeds Registry.	link
C/PW 237	193	01/06/06	 Ailsa Mairi Meader, Company Secretary of Balhaven Limited. Whittle & Co, Hiscox House, Middleborough, Colchester, Essex, CO3 3XL. Balhaven Limited. Address as above. 	 The land outlined on the accompanying map. Definitive Map Sheet: TM13SE. Grid references:- 616654, 232098; 617637, 232340. 	To continue the Statutory Declarations made on 23/03/88, 21/07/94 and 23/02/00; to admit to no additional public rights of way since; to admit to one permissive path.	Wrabness.	00/00/00	Appropriate parish not stated. The permissive path referred to is shown on the plan; by agreement with Essex County Council, it is a permissive alternative to a path closed by Essex County Council for reasons of public safety. Previously catalogued under C/PW 159 in ELS List whereas C/PW 237 in Deeds Registry.	link

Statutory Declaration d 23/02/00 and plan.	ated
Statutory Declaration d 25/05/06 and plan.	ated

Page 88 of 308

C/PW 237	807	30/03/12	 Ailsa Mairi Meader, Company Secretary of Balhaven Limited. Whittle & Co, Century House South, North Station Road, Colchester, Essex, CO3 1RE. Balhaven Limited. Address as above. 	 The land outlined on the accompanying map. Definitive Map Sheet: TM13SE. Grid references:- 616654, 232098; 617637, 232340. 	To continue the Statutory Declarations made on 23/03/88, 21/07/94, 23/02/00 and 25/05/06; to admit to no additional public rights of way since; to admit to one permissive path.	Wrabness.	00/00/00	Appropriate parish not stated. The permissive path referred to is shown on the plan; by agreement with Essex County Council, it is a permissive alternative to a path closed by Essex County Council for reasons of public safety.	link
C/PW 238	958	29/02/00	 T. R. Sergeant. Full name not stated. Address not stated. As above. 	1. Land known as New Lodge Cottages, New Lodge Chase, Little Baddow, Chelmsford, Essex. 2. Definitive Map Sheet: TL70NE. Grid reference:- 576770, 206650.	To admit to no public right of way over the way shown coloured pink and marked between Points "A" and "B" on the accompanying map.	Little Baddow.	00/00/00	The way has been granted by licence only to The Parish Council of Little Baddow and those permitted by them and revocable by the depositor, as part of the "Little Baddow Millenium Walk" for foot passengers only.	link
C/PW 239	959	Unknown.	 Peter Moss Ratcliffe. Address not stated. As above. 	1. Ashes & Holders Farm. 2. Definitive Map Sheet: TL72SE. Grid references:- 578672, 221135; 579015, 221397.	To confirm the deposit of a statement and plan on 06/01/00; to admit to no additional public rights of way since the statement dated 28/12/99.	Cressing.	00/00/00	The landholding comprises two parcels. There appears to be no record of the statement dated 28/12/99 having been received.	link
C/PW 239	318	Unknown.	1. Peter Moss Ratcliffe. C/o Strutt & Parker, Coval Hall, Chelmsford, Essex, CM1 2QF. 2. As above.	 Ashes and Holders Farm. Definitive Map Sheet: TL72SE. Grid references:- 578672, 221135; 579015, 221397. 	To admit to public footpaths only.	Cressing.	00/00/00	The landholding comprises two parcels.	link

Statutory Declaration d 29/03/12 and plan.	ated	
Statement da 28/02/00 and plan.	ted	
Statutory Declaration d 10/02/00 and plan.	ated	
Statement da 16/05/07 and plan.	ted	

Page 89 of 308

C/PW 239	319	Unknown.	 Peter Moss Ratcliffe. Address not stated. As above. 	1. Ashes and Holders Farm. 2. Definitive Map Sheet: TL72SE. Grid references:- 578672, 221135; 579015, 221397.	To confirm the deposit of a statement and plan; to admit to no additional public rights of way since the statement dated 14/05/07 (<i>sic</i>).	Cressing.	00/00/00	The landholding comprises two parcels. The Statement is dated 16/05/07.	link
C/PW 239	705	08/02/10	1. P. M. Ratcliffe. Full name not stated. Ashes Farm, Cressing, Braintree, Essex, CM77 8DW. 2. As above.	 Ashes and Holders Farm. Definitive Map Sheet: TL72SE. Grid references:- 578672, 221135; 579015, 221397. 	To admit to public footpaths only.	Cressing.	00/00/00	The landholding comprises two parcels.	link
C/PW 240	321	Unknown.	 Edward Reeve. Mary Ann Robinson. Lupus street, London, SW1V 3DZ. As above. 	 The site of Little Waltham Mill and land at the end of Chelmer Avenue, Little Waltham, Near Chelmsford. Definitive Map Sheet: TL71SW. Grid reference:- 570962, 212493. 	To admit to one public footpath only.	Little Waltham.	00/00/00		link
C/PW 240	322	Unknown.	 Edward Reeve. Mary Ann Robinson. Lupus street, London, SW1V 3DZ. As above. 	 The site of Little Waltham Mill and land at the end of Chelmer Avenue, Little Waltham Near Chelmsford. Definitive Map Sheet: TL71SW. Grid reference:- 570962, 212493. 	To confirm the deposit of a statement and plan on 20/04/94; to admit to no additional public rights of way since 20/04/94.	Little Waltham.	00/00/00		link
C/PW 240	324	Unknown.	 Edward Reeve. Mary Ann Robinson. Lupus street, London, SW1V 3DZ. As above. 	1. Newlands Grove Nature reserve, Broomfield, Near Chelmsford. 2. Definitive Map Sheet: TL71SW. Grid reference:- 571487, 210825.	To confirm the deposit of a statement and plan on 20/04/94; to admit to no additional public rights of way since 20/04/94.	Broomfield.	00/00/00		link

Statutory Declaration d 16/05/07 and plan.	
Statement da 05/02/10 and plan.	
Statement da 20/04/94 and plan.	ted
Statutory Declaration d 20/04/94 and plan.	ated
Statutory Declaration d 20/04/94 and plan.	ated

Page 90 of 308

C/PW 240	323	Unknown.	1 .Edward Reeve, Joint Landowner. Address not stated. 2. Edward Reeve. Mary Ann Robinson. 2. As above.	1. The Island and Field, Chelmer Avenue, Little Waltham, Chelmsford, Essex. 2. Definitive Map Sheet: TL71SW. Grid reference:- 570962, 212493.	To confirm the deposit of a statement and plan on 20/04/94; to admit to no additional public rights of way since 20/04/94 other than that marked on the plan accompanying this declaration.	Little Waltham.	00/00/00		link
C/PW 240	325	Unknown.	 Edward Reeve, Joint Landowner. Address not stated. Edward Reeve. Mary Ann Robinson. 	1. Land at Broomfield. 2. Definitive Map Sheet: TL71SW. Grid reference:- 571487, 210825.	To confirm the deposit of a statement and plan on 20/04/94; to admit to no additional public rights of way since.	Broomfield.	00/00/00	Newlands Grove Nature Reserve.	link
C/PW 240	320	Unknown.	 Edward Reeve. Lupus street, London, SW1V 3DZ. As above. 	 Newlands Grove Nature Reserve, Broomfield. Definitive Map Sheet: TL71SW. Grid reference:- 571487, 210825. 	To admit to no public rights of way over the land.	Broomfield.	00/00/00		link
C/PW 240	327	09/04/10	1 .Edward Reeve. 12 Lupus street, London, SW1V 3DZ. 2. As above.	 The site of Little Waltham Mill and land at the end of Chelmer Avenue, Little Waltham, Chelmsford, Essex. Definitive Map Sheet: TL71SW. Grid reference:- 570962, 212493. 	To confirm the deposit of a statutory declaration and plan on 20/04/94; to confirm the deposit of a statutory declaration and plan on 12/04/00; to admit to no additional public rights of way since.	Little Waltham.	00/00/00	Edward Reeve became the sole owner of the said land in 2003.	link
C/PW 240	326	09/04/10	1 .Edward Reeve. 12 Lupus street, London,	1. Newlands Grove Nature Reserve, Broomfield,	To confirm the deposit of a statutory	Broomfield.	00/00/00	Edward Reeve became the sole owner of the said	link

Statutory Declaration dated 12/04/00 and plan.	
Statutory Declaration dated 12/04/00 and plan.	
Statement dated 25/04/07 and plan.	
Statutory Declaration dated 07/04/10. No plan deposited.	
Statutory Declaration dated 07/04/10.	

Page 91 of 308

			SW1V 3DZ. 2. As above.	Chelmsford, Essex. 2. Definitive Map Sheet: TL71SW. Grid reference:- 571487, 210825.	declaration and plan on 20/04/94; to confirm the deposit of a statutory declaration and plan on 12/04/00; to confirm the deposit of a statement on 25/04/07; to admit to no additional public rights of way since.			land in 2003.	
C/PW 241	249	Unknown.	 Barry Newman. Penelope Frances Carole Newman. No. 3 Brockley Grove, Hutton Mount, Brentwood, Essex. As above. 	1. No. 3 Brockley Grove. 2. Definitive Map Sheet: TQ69SW. <u>Grid referenc</u> e <u>:-</u> 561324, 194343.	To admit to public footpaths only.	Brentwood.	00/00/00	Appropriate parish not stated. The document states that the land lies in the parish of Shenfield. Previously catalogued under C/PW 192.	link
C/PW 241	353	Unknown.	 Penelope Frances Carole Newman. Address not stated. As above. 	 No. 3 Brockley Grove. Definitive Map Sheet: TQ69SW. Grid reference:- 561324, 194343. 	To confirm the deposit of a statement and plan on 20/06/98; to admit to no additional public rights of way since the statement dated 11/06/98.	Brentwood.	00/00/00	Appropriate parish not stated,	link
C/PW 241	352	Unknown.	 Barry Newman. Address not stated. As above. 	 No. 3 Brockley Grove. Definitive Map Sheet: TQ69SW. <u>Grid reference:-</u> 561324, 194343. 	To confirm the deposit of a statement and plan on 20/06/98; to admit to no additional public rights of way since the statement dated 11/06/98	Brentwood.	00/00/00	Appropriate parish not stated.	link
C/PW 242								No documents found in Deeds	

No plan deposited.	
Statement da 11/06/98 and plan.	ted
Statutory Declaration d 21/01/00 and plan marked "PFCN1".	ated
Statutory Declaration d 21/01/00 and plan marked "BN1".	ated

Page 92 of 308

C/PW 243	328	Unknown.	1. J. C. Cooper. Full name not stated. C/o Strutt & Parker, Coval Hall, Chelmsford, Essex, CM1 2QF. 2. As above.	1. Criers, Round and West Hall woods. 2. Definitive Map Sheets: TL81SW, SE. Grid reference:- 585570, 213860.	To admit to no public rights of way over the land.	Great Braxted.	00/00/00	Registry box or catalogued in ELS List under C/PW 242 as at 21/02/14.	link
C/PW 243	354	Unknown.	 Jeffrey Clive Cooper. Address not stated. As above. 	Criers, Round and West Hall Woods. 2. Definitive Map Sheets: TL81SW, SE. Grid reference:- 585570, 213860.	To confirm the deposit of a statement and plan on 26/05/00; to admit to no additional public rights of way since the statement dated 18/04/00.	Great Braxted.	00/00/00	Appropriate parish not stated. Previously catalogued under C/PW 259.	link
C/PW 244	329	10/08/00	1. Wendy Higlett, Legal Administrator authorised to sign on behalf of the Woodland Trust. Autumn Park, Dysart Road, Grantham, Lincolnshire, NG31 6LL. 2. The Woodland Trust. Address as above.	1. Swan Wood extension, Stock, Essex. 2. Definitive Map Sheet: TQ69NE. Grid references:- 568803, 199764; 568743, 199498; 569045, 199324.	To admit to no public rights of way over the land.	Stock.	00/00/00	The landholding comprises three parcels.	link
C/PW 244	330	07/05/10	1. Averil Harold, Legal Officer authorised to sign on behalf of the Woodland Trust. Autumn Park, Dysart Road, Grantham, Lincolnshire, NG31 6LL. 2. The Woodland Trust. Address as above.	 Swan Wood ext. Stock. Definitive Map Sheet: TQ69NE. Grid reference:- 568898, 199543. 	To confirm the deposit of a statement and plan on 08/08/00; to admit to no additional public rights of way since the statement dated 08/08/00.	Stock.	00/00/00		link

0	
Statement da 18/04/00 and plan.	ted
Statutory Declaration d 19/01/01 and plan.	ated
Statement da 08/08/00 and plan.	ted
Statutory Declaration d 26/04/10 and plan.	ated

Page 93 of 308

C/PW 245	186	Unknown.	1. An unidentified person, Assistant Regional Officer, thought to be Lisa Turner, authorised to sign on behalf of the Woodland Trust. Name not stated. Autumn Park, Dysart Road, Grantham, Lincolnshire. NG31 6LL. 2. The Woodland Trust. Address as above.	1. Hoe Wood, Aldham. 2. Definitive Map Sheet: TL92NW. Grid reference:- 590394, 226353.	To admit to no public rights of way over the land.	Aldham.	00/00/00	The depositor has not stated their name and their signature is indecipherable.	link
C/PW 245	962	Unknown.	 Graham David Bradley. The Woodland Trust. Autumn Park, Dysart Road, Grantham, Lincolnshire, NG31 6LL. The Woodland Trust. Address as above. 	 Hoe Wood, Aldham, Essex. Definitive Map Sheet: TL92NW. Grid reference:- 590394, 226353. 	To confirm the deposit of a statement and plans on 15/04/94; to admit to no additional public rights of way since.	Aldham.	00/00/00	Previously catalogued under C/PW 130. Accompanied by a covering letter dated 31/10/94 from The Woodland Trust.	link
C/PW 245	331	Unknown.	1. Wendy Higlett, Legal Administrator authorised to sign on behalf of the Woodland Trust. Address not stated. 2. The Woodland Trust. Address not stated.	1. Hoe Wood, Aldham, Essex. 2. Definitive Map Sheet: TL92NW. Grid reference:- 590394, 226353.	To confirm the deposit of a statement and plan on 31/10/94; to admit to no additional public rights of way since.	Aldham.	00/00/00		link

Statement da 12/04/91 and plan.	ted
Statutory Declaration d 07/11/94 and plans.	
Statutory Declaration d 21/08/00 and plan.	ated


Page 94 of 308

C/PW 245	332	07/05/10	 Averil Harold, Legal Officer authorised to sign on behalf of the Woodland Trust. Autumn Park, Dysart Road, Grantham, Lincolnshire. NG31 6LL. The Woodland Trust. Address as above. 	1. Hoe Wood, Aldham. 2. Definitive Map Sheet: TL92NW. Grid reference:- 590394, 226353.	To confirm the deposit of a Statutory Declaration on 21/08/00; to admit to no additional public rights of way since.	Aldham.	00/00/00		link
C/PW 246	333	Unknown.	1. Wendy Higlett, Legal Administrator authorised to sign on behalf of the Woodland Trust. Autumn Park, Dysart Road, Grantham, Lincolnshire. NG31 6LL. 2. The Woodland Trust. Address as above.	1. Soken Wood, Kirby le Soken, Essex. 2. Definitive Map Sheet: TM22SW. Grid reference:- 622048, 222393.	To admit to no public rights of way over the land.	Frinton and Walton.	00/00/00	Appropriate parish not stated.	link
C/PW 246	744	11/02/11	 Averil Harold, Legal Officer authorised to sign on behalf of the Woodland Trust. Kempton Way, Grantham, Lincolnshire, NG31 6LL. The Woodland Trust. Address as above. 	 Soken Wood, Kirby le Soken. Definitive Map Sheet: TM22SW. Grid reference:- 622048, 222393. 	public rights of way over the land.	Frinton and Walton.	00/00/00	Appropriate parish not stated.	link
C/PW 247	334	Unknown.	1. R. W. Acworth. Full name not stated. C/o Strutt & Parker, Coval Hall, Chelmsford, Essex, CM1 2QF. 2. As above.	1. Tillingham Estate. 2. Definitive Map Sheets: TL90SE, TM00NW, SW. Grid references:- 602152, 204165; 599837, 204081; 598876, 203848; 600044, 203641;	To admit to public footpaths only.	Bradwell on Sea; Tillingham.	00/00/00	One appropriate parish - Bradwell on Sea - not stated. Accompanied by a letter dated 09/11/00 from Strutt & Parker confirming	link

Statutory Declaration d 26/04/10 and plan.	ated
Statement da 02/11/00 and plan.	ted
Statement da 09/02/11 and plan.	ted
Statement da 11/10/00 and plan.	ted

Page 95 of 308

				600450, 203491.				details. The landholding comprises five parcels. In current ownership since approximately 604 AD.	
C/PW 247	335	Unknown.	 An unidentified person on behalf of the Dean and Chapter of St. Paul's Cathedral. Name not stated. Address not stated. The Dean and Chapter of St. Paul's Cathedral. Address not stated. 	1. Tillingham Estate. 2. Definitive Map Sheets: TL90SE, TM00NW, SW. Grid references:- 602152, 204165; 599837, 204081; 598876, 203848; 600044, 203641; 600450, 203491.	To confirm the deposit of a statement and plan on 23/10/00; to admit to no additional public rights of way since the statement dated 23/10/00.	Bradwell on Sea; Tillingham.	00/00/00	Appropriate parishes not stated. Accompanied by a covering letter dated 14/12/00 from Strutt & Parker. The depositor has not stated their name and their signature is indecipherable. The corresponding Statement was dated 11 October 2000. The landholding comprises five parcels. In current ownership since approximately 604 AD.	link



Page 96 of 308

C/PW 247	873	19/10/12	 Registrar, St Paul's Cathedral, on behalf of The Corporation of the Cathedral Church of St. Pauls of the Tillingham Estate. Name not stated. c/o Strutt & Parker LLP, Coval Hall, Chelmsford, Essex, CM1 2QF. The Corporation of the Cathedral Church of St. Pauls of the Tillingham Estate. Address as above. 	1. The Tillingham Estate. 2. Definitive Map Sheets: TL90SE, TM00NW, SW. 2. Definitive Map Sheets: TL90SE, TM00NW, SW. Grid references:- 602152, 204165; 599699, 204029; 600447, 204074; 598867, 203840; 599151, 204019, 599276, 203699; 600044, 203641; 600450, 203491.	To admit to public footpaths only.	Bradwell on Sea; Tillingham.	00/00/00	Appropriate parishes not stated. The depositor has not stated their name and their signature is indecipherable. The landholding comprises eight parcels. In current ownership since 604 AD.	link
C/PW 247	918	15/07/13	 An unidentified person on behalf of the Dean and Chapter of St. Pail`s (<i>sic</i>) Cathedral. Name not stated. C/o Strutt & Parker LLP, Coval Hall, Chelmsford, Essex, CM1 2QF. The Dean and Chapter of St. Paul`s Cathedral. Address as above. 	1. The Tillingham Estate. 2. Definitive Map Sheets: TL90SE, TM00NW, SW. Grid references:- 602152, 204165; 599699, 204029; 600447, 204074; 598867, 203840; 599151, 204019, 599276, 203699; 600044, 203641; 600450, 203491.	To confirm the deposit of a statement and plan on 10/10/12; to admit to no additional public rights of way since.	Bradwell on Sea; Tillingham.	00/00/00	Appropriate parishes not stated. The depositor has not stated their name and their signature is indecipherable. The landholding comprises eight parcels. In current ownership since approximately 604 AD.	link

Statement da 10/10/12 and plan.	ted
Statutory Declaration d 01/07/13 and plan.	ated

Page 97 of 308

C/PW 248	336	Unknown.	 Rayleigh, Director, Lord Rayleigh's Farms Limited, for and on behalf of Lord Rayleigh's Farms Limited. Full name not stated. Full name not stated. Terling Place, Terling, Essex. An unidentified person, Secretary of Lord Rayleigh's Farms Limited, for and on behalf of Lord Rayleigh's Farms Limited. Name not stated. Address as above. Lord Rayleigh's Farms Limited. Address as above. 	1. (Part of) the Terling Estate. 2. Definitive Map Sheets: TL71NE, SE. Grid references:- 576150, 217250; 576580, 217730; 576690, 216330; 577971, 211493.	To admit to public footpaths and public bridleways only.	Hatfield Peverel; Terling; White Notley.	00/00/00	The Secretary has not stated their name and their signature is indecipherable. The landholding comprises four parcels.	link
C/PW 249	337	Unknown.	1. David G. Swift. Full name not stated. Dawlish, Park Lane, Ramsden Heath, Billericay, Essex, CM11 1NN. 2. As above.	1. The area marked on the enclosed map. 2. Definitive Map Sheets: TQ79NW, SW. Grid reference:- 570798, 194945.	To admit to no public rights of way over the land.	South Hanningfield.	00/00/00	Appropriate parish not stated.	link
C/PW 250	338	Unknown.	 R. E. Lord. Full name not stated. Earls Hall Farm, St. Johns Rd., Clacton on Sea, CO16 8BP. B. E. Lord. Full name not stated. Address not stated. T. G. Hunt. Full name not stated. Address not stated. G. J. Hunt. Full name not stated. Address not stated. 	1. Part of Leewick Farm. 2. Definitive Map Sheets: TM01SE, TM11SW. Grid reference:- 610295, 214339.	To admit to no public rights of way over the land.	St. Osyth.	00/00/00	The accompanying plan serves both Statement and Statutory Declaration.	link

Statement da 24/07/00 and plans, marked LRF (1) and L (2) respective	two d _RF
Statement da 06/03/98 and plan.	ted
Statement da 01/02/01 and plan.	ted

Page 98 of 308

C/PW 250	339	Unknown.	 R. E. Lord. Full name not stated. Address not stated. B. E. Lord. Full name not stated. Address not stated. T. G. Hunt. Full name not stated. Address not stated. G. J. Hunt. Full name not stated. Address not stated. 	 Part of Leewick Farm. Definitive Map Sheets: TM01SE, TM11SW. Grid reference:- 610295, 214339. 	To confirm the deposit of a statement and plan on 02/02/01; to admit to no additional public rights of way since the statement date, 02/02/01.	St. Osyth.	00/00/00	Appropriate parish not stated. The accompanying plan serves both Statement and Statutory Declaration.	link
C/PW 251	340	06/12/00	 J. A. Cloke, for and on behalf of the Trustees of A J G Blunt Will Trust. Full name not stated. C/o Strutt & Parker, Coval Hall, Chelmsford, Essex, CM1 2QF. The Trustees of A J G Blunt Will Trust. Address as above. 	1. Land at Ulting. 2. Definitive Map Sheets: TL70NE, TL80NW. Grid references:- 579912, 209065; 580663, 209219; 580163, 208749.	To confirm the deposit of a statement and plan on 09/11/00; to admit to no additional public rights of way since the statement dated 10/08/00.	Ulting.	00/00/00	Accompanied by a covering letter dated 05/12/00 from Strutt & Parker, Chelmsford. The landholding comprises three parcels.	link
C/PW 252	341	Unknown.	 J. Kerr MBE JP DL, on behalf of the Trustees of the Farmers` Club Charitable Trust. Full name not stated. C/o Faulkners, 49 High Street, Kings Langley, Herts, WD4 9HU. The Farmers Club Charitable Trust. Address as above. 	Land at Paternoster Hill, Waltham Abbey. 2. Definitive Map Sheets: TL30SE, TL40SW. <u>Grid referenc</u> e <u>:-</u> 539759, 201550.	To admit to public footpaths only.	Waltham Abbey.	00/00/00	Accompanied by a covering letter dated 11/01/01 from Faulkners, Kings Langley. A letter dated 06/02/01 from Faulkners, Kings Langley enclosing a letter signed by three of the Trustees is filed with the documents.	link

Statutory Declaration d 02/02/01 and plan	ated
Statutory Declaration d 29/11/00 and plan.	ated
Statement da 27/12/00 and plan.	ted

Page 99 of 308

C/PW 252	361	Unknown.	1. John Kerr, MBE JP DL, one of the present Trustees of the Farmers' Club Charitable Trust, duly authorised to make this declaration on behalf of the Trustees. Blaxhall Hall, Little Glemham, Woodbridge, Suffolk, IP13 0BP. 2. The Farmers' Club Charitable Trust. Address as above.	1. Land at Paternoster Hill, Waltham Abbey. 2. Definitive Map Sheets: TL30SE, TL40SW. <u>Grid reference:-</u> 539759, 201550.	To confirm the deposit of a statement dated 27/12/00 and plan on 11/01/01; to admit to no additional public rights of way since.	Waltham Abbey.	00/00/00	Previously catalogued under C/PW 265.	link
C/PW 253	343	08/03/01	 Edward Arthur Rogers FRICS, authorised agent for the Ministry of Agriculture, Fisheries and Food. ADAS Rural Property Services, Boxworth, Cambridge, CB3 8NN. Ministry of Agriculture, Fisheries and Food. Address not stated. 	1. Land at Barnhall, Wickford. 2. Definitive Map Sheets: TQ79NW, SW. Grid reference:- 573904, 194609.	To admit to public footpaths and public byways only.	Basildon (Unparished); Runwell; South Hanningfield.	00/00/00	Appropriate parishes not stated. The document states that the land lies in the parishes of Wickford and Downham. Accompanied by a covering letter dated 07/03/01 from ADAS Rural Property Services Limited.	link

Statutory Declaration d 24/05/01 and plan.	ated
Statement da 07/03/01 and plan.	ted

Page 100 of 308

C/PW 253	344	Unknown.	 Edward Arthur Rogers, duly authorised by the Minister of Agriculture, Fisheries and Food. Address not stated. The Minister of Agriculture, Fisheries and Food. Address not stated. 	 Land at Wickford shown coloured pink on the plan attached to this declaration. Definitive Map Sheets: TQ79NW, SW. Grid reference:- 573904, 194609. 	To confirm the deposit of a statement and plan on 07/03/01; to admit to no additional public rights of way since.	Basildon (Unparished); Runwell; South Hanningfield.	00/00/00	Appropriate parishes not stated. The landholding is referred to as Land at Barnhall, Wickford, Essex on the plan. Previously catalogued under C/PW 264.	link
C/PW 253	345	01/10/07	 Edward Arthur Rogers FRICS, duly authorised by Gleeson Homes Southern Limited. Address not stated. Gleeson Homes Southern Limited. Address not stated. 	1. Land at Wickford shown coloured pink on the plan attached to this declaration. 2. Definitive Map Sheets: TQ79NW, SW. Grid reference:- 573904, 194609.	To confirm the deposit of a statement and plan on 07/03/01 and the deposit of a Statutory Declaration on 18/07/01 and to admit to no additional public rights of way since the deposit of 18/07/01.	Basildon (Unparished); South Hanningfield.	00/00/00	Appropriate parishes not stated. The landholding is referred to as Land at Barnhall, Wickford, Essex on the plan. Title Numbers EX734355, EX706717. Downham Road is not shown coloured pink on the attached plan.	link
C/PW 253	746	18/02/11	 Edward Arthur Rogers FRICS, duly authorised by Gleeson Homes Southern Limited. Address not stated. Gleeson Homes Southern Limited. Address not stated. 	 Land at Wickford shown coloured pink on the plan attached to this declaration. Definitive Map Sheets: TQ79NW, SW. Grid reference:- 573904, 194609. 	To confirm the deposit of a statement and plan on 07/03/01, the deposit of a statutory declaration and plan on 18/07/01 and the deposit of a further statutory declaration and plan on 26/09/07 and to admit to no additional public rights of way since the deposit of 26/09/07.	Basildon (Unparished); South Hanningfield.	00/00/00	Appropriate parishes not stated. The landholding is referred to as Land at Barnhall Wickford, Essex on the plan. Part Title Numbers EX734355, EX706717.	link

Statutory Declaration d 18/07/01 and plan.	ated
Statutory Declaration d 26/09/07 and plan.	ated
Statutory Declaration d 17/02/11 and plan.	ated

Page 101 of 308

C/PW 254	346	16/02/01	1. Anne B. W. Jeffery. Full name not stated. Thorns, High Street, Chrishall, SG8 8RN. 2. As above.	1. Parsonage Farm. 2. Definitive Map Sheet: TL43NW. Grid references:- 544206, 238872; 544688, 238993; 544743, 238849.	To admit to public footpaths only.	Chrishall.	00/00/00	The landholding comprises three parcels.	link
C/PW 255	347	30/03/01	 F. A. L. Robinson. Full name not stated. Ousden House, Ousden, Newmarket, Suffolk. As above. 	1. Land and Properties at Great Chesterford. 2. Definitive Map Sheet: TL54NW, SW Grid references:- 551225, 246074; 551221, 244467; 551831, 244168; 550176, 243995; 550375, 243982; 550647, 243531; 550666, 243138; 550666, 243138; 550632, 243010; 551118, 243096; 551287, 243083; 551372, 242982.	To admit to public footpaths only.	Great Chesterford.	00/00/00	The landholding comprises eleven parcels.	link
C/PW 256	348	Unknown.	1. W. R. C. Foyle. Mrs W. R. C. Foyle. Full names not stated. Beeleigh Abbey, Maldon, Essex, CM9 6LL. 2. As above.	1. Beeleigh Abbey and Great Beeleigh Farm. 2. Definitive Map Sheet: TL80NW. Grid references:- 583493, 208084; 583371, 207302; 584357, 207898; 584099, 207679, 584532, 207431.	To admit to public footpaths only.	Langford; Maldon.	00/00/00	Appropriate parishes not stated. The landholding comprises five parcels.	link

Statement da 13/02/01 and plan.	ted
Statement da 28/03/01 and plan titled "LA & PROPERTI AT GREAT CHESTERFC ".	ND ES
Statement da 23/04/01 and plan.	ted

Page 102 of 308

C/PW 256	957	Unknown.	 W. R. C. Foyle. Mrs W. R. C. Foyle. Full names not stated. Addresses not stated. As above. 	 Beeleigh Abbey and Great Beeleigh Farm. Definitive Map Sheet: TL80NW. Grid references:- 583493, 208084; 583371, 207302; 584357, 207898; 584099, 207679, 584532, 207431. 	To confirm the deposit of a statement and plan on 23/04/01.	Langford; Maldon.	00/00/00	Appropriate parishes not stated. The landholding comprises five parcels.	
C/PW 257	349	07/03/01	 William Patrick Hatton. Margaret Mary Hatton. Slough House Farm, Lower Stock Road, West Hanningfield, Essex, CM2 8UX. As above. 	1. The Apps Estate. 2. Definitive Map Sheets: TQ69NE, TQ79NW. Grid references:- 572182, 199825; 570118, 199099; 571540, 199270; 570360, 198700; 571410, 198390; 570770, 197650; 571160, 197490; 571660, 197520; 570750, 196990.	To admit to public footpaths only.	South Hanningfield; Stock; West Hanningfield.	00/00/00	Accompanied by a covering letter dated 06/03//01 from Whirledge & Nott, Little Maplestead. The landholding comprises nine parcels.	link

Statutory Declaration d 23/04/01 and plan.	ated
Statement da 19/02/01 and plan.	ted

Page 103 of 308

C/PW 257	350	Unknown.	 William Patrick Hatton. Margaret Mary Hatton. Address not stated. As above. 	1. The Apps Estate. 2. Definitive Map Sheets: TQ69NE, TQ79NW. Grid references:- 572182, 199825; 570118, 199099; 571540, 199270; 570360, 198700; 571410, 198390; 570770, 197650; 571160, 197490; 571660, 197520; 570750, 196990.	To confirm the deposit of a statement and plan on 12/03/01; to admit to no additional public rights of way since the statement dated 19/02/01.	South Hanningfield; Stock; West Hanningfield.	00/00/00	Appropriate parishes not stated. Previously catalogued in Deeds Registry under C/PW 277 but catalogued in ELS List as C/PW 257. The landholding comprises nine parcels. Accompanied by a covering letter dated 22/05//01 from Whirledge & Nott, Little Maplestead.	link
C/PW 257	762	28/06/11	1. W. P. Hatton. M. M. Hatton. Full names not stated. The Apps Estate, Slough House Farm, Lower Stock Road, West Hanningfield, Essex, CM2 8UX. 2. As above.	1. The Apps Estate. 2. Definitive Map Sheets: TQ69NE, TQ79NW. Grid references:- 572182, 199825; 570118, 199099; 571540, 199270; 570360, 198700; 571410, 198390; 570770, 197650; 571160, 197490; 571660, 197520; 570750, 196990.	To admit to public footpaths only.	South Hanningfield; Stock; West Hanningfield.	00/00/00	Two appropriate parishes - South Hanningfield and Stock - not stated. The landholding comprises nine parcels.	link

Statutory Declaration of 11/05/01 and plan.	lated
Statement da 27/06/11 and plan.	

Page 104 of 308

C/PW 258	352	02/04/01	 J. C. Macaulay; R. J. Macaulay; A. H. Macaulay; M.J. Salusbury- Trelawney; M. A. McKenzie. Full names not stated. Addresses not stated. As above. 	1. The Poplars, Ramsey. 2. Definitive Map Sheets: TM12NE, TM13SE. Grid references:- 618490, 231700; 617340, 231270; 618570, 231310; 617960, 231100; 618540, 230590; 618260, 229960; 618580, 229850; 618390, 229420.	To admit to public footpaths only.	Ramsey and Parkeston; Wix; Wrabness.	00/00/00	Appropriate parishes not stated. The landholding comprises eight parcels.	link
C/PW 258	353	12/04/01.	 J. C. Macaulay; R. J. Macaulay; A. H. Macaulay; M.J. Salusbury- Trelawney; M. A. McKenzie. Full names not stated. Addresses not stated. As above. 	1. The Poplars, Ramsey, Harwich. 2. Definitive Map Sheets: TM12NE, TM13SE. Grid references:- 618490, 231700; 617340, 231270; 618570, 231310; 617960, 231100; 618540, 230590; 618260, 229960; 618390, 229420.	To confirm the deposit of a statement and plan on 02/04/01; to admit to no additional public rights of way since the date of the Statutory deposit.	Ramsey and Parkeston; Wix; Wrabness.	00/00/00	Appropriate parishes not stated. The landholding comprises seven parcels.	link
C/PW 258	351	26/05/06	 J. C. Macaulay. Full name not stated. The Poplars, Ramsey, Harwich. As above. 	1. The Poplars. 2. Definitive Map Sheets: TM12NE, TM13SE. Grid references:- 618490, 231700; 618570, 231310; 617960, 231100; 618540, 230590; 618260, 229960; 618280, 229850; 618390, 229420; 618100, 229240.	To confirm the deposit of a statement and plan on 02/04/01; to admit to no additional public rights of way since the date of the Statutory deposit.	Ramsey and Parkeston; Wix; Wrabness.	00/00/00	Appropriate parishes not stated. The document states that the land lies in the Parish of Ramsey. The landholding comprises eight parcels.	link
C/PW 259	<mark>354</mark>							Now catalogued under C/PW 243.	

Statement da 30/03/01 and plan.	ted
Statutory Declaration d 11/04/01, consisting of individual declarations, plan.	five
Statutory Declaration d 23/05/06 and plan.	ated

Page 105 of 308

C/PW 260	356	Unknown.	 D. Ferguson. Full name not stated. Tudwick Hall, Tiptree, Colchester, Essex. As above. 	1. Land at Tudwick Hall. 2. Definitive Map Sheets: TL81SE, TL91SW. Grid references:- 590210, 214820; 589140, 213970; 590270, 213780; 589360, 212910; 590260, 212910; 590550, 212730.	To confirm the deposit of a statement and plan on 01/03/01; to admit to no additional public rights of way since the date of the Statutory deposit.	Tolleshunt D`Arcy; Tolleshunt Major;	00/00/00	Appropriate parishes not stated. The document states that the land lies in the Parish of Tiptree. The landholding comprises six parcels.	link
C/PW 261	357	00/00/00	 Peter Rushmer, on behalf of the Secretary of State for Defence. Ministry of Defence, Defence Estates East, Stirling House, Denny End Road, Waterbeach, Cambridge, CB5 9QE. The Secretary of State for Defence. Address as above. 	1. Colchester Garrison Essex. 2. Definitive Map Sheets: TL91NE, 92SE, TM01NW, 02SW. Grid references:- 598950, 223210; 600141, 224400; 600398, 224390; 599463, 222506; 601103, 222309; 598270, 221177; 599854, 220833; 601853, 220598.	To admit to public footpaths, public bridleways and public byways only.	Abberton; Colchester (Unparished); East Donyland; Fingringhoe; Layer de la Haye.	00/00/00	Appropriate parishes not stated. The landholding comprises eight parcels.	link

Statutory Declaration d 01/03/01 and plan.	ated
Statutory Declaration d 27/03/01 and plan.	ated

Page 106 of 308

C/PW 262	367	Unknown.	1. T. G. Mascall. Full name not stated. Fourgate (<i>sic</i>), Matching Rd, Hatfield Heath, Nr. Bps Stortford, Herts. J. B. Hermitage. Full name not stated. The Red House, Vally (<i>sic</i>) Road, Leiston, Suffolk, IP16 4AP. 2. As above.	1. Rainbow Field. 2. Definitive Map Sheet: TL51NW. Grid reference:- 552491, 215374.	To admit to no public rights of way over the land.	Hatfield Heath.	00/00/00	Previously catalogued under C/PW 271.	link
C/PW 262	368	Unknown.	 An unidentified person. Name not stated. Address not stated. J. B. Hermitage. Full name not stated. Address not stated. Address not stated. As above. 	1. Land at Hatfield Heath. 2. Definitive Map Sheet: TL51NW. Grid reference:- 552491, 215374.	To confirm the deposit of a statement and plan on 10/08/01; to admit to no additional public rights of way since, other than those marked on the plan accompanying this declaration.	Hatfield Heath.	00/00/00	One of the depositors has not stated their name and their signature is indecipherable. No public rights of way are shown within the landholding on the accompanying plan. Previously catalogued under C/PW 271.	link
C/PW 262	358	Unknown.	1. T. G. Mascall. Full name not stated. Fourgates, Matching Rd, Hatfield Heath, Nr. Bps Stortford, Herts. J. B. Hermitage. Full name not stated. The Red House, Vally (<i>sic</i>) Road, Leiston. 2. As above.	1. Rainbow Field. 2. Definitive Map Sheet: TL51NW. Grid reference:- 552491, 215374.	To admit to no public rights of way over the land.	Hatfield Heath.	00/00/00		link

Statement da 10/08/01 and plan.	ted
Statutory Declaration d 12/09/01 and plan.	ated
Statement da 06/06/07 and plan.	ted

Page 107 of 308

C/PW 262	359	Unknown.	 An unidentified person. Name not stated. Address not stated. J. B. Hermitage. Full name not stated. Address not stated. Address not stated. As above. 	1. Land at Hatfield Heath. 2. Definitive Map Sheet: TL51NW. Grid reference:- 552491, 215374.	To confirm the deposit of a statement and plan on 22/06/07; to admit to no additional public rights of way since, other than those marked on the plan accompanying this declaration.	Hatfield Heath.	00/00/00	One of the depositors has not stated their name and their signature is indecipherable. No public rights of way are shown within the landholding on the accompanying plan.	link
C/PW 262	907	21/05/13	 T. G. Mascall. Full name not stated. Fourgates, Matching Road, Hatfield Heath, Nr. Bps Stortford, Herts, CM22 7AR. J. B. Hermitage. Full name not stated. The Red House, Valley Road, Leiston, Suffolk, IP16 4AP. As above. 	1. Rainbow Field. 2. Definitive Map Sheet: TL51NW. Grid reference:- 552491, 215374.	To admit to no public rights of way over the land.	Hatfield Heath.	00/00/00		link

Statutory Declaration d 19/07/07 and plan.	ated
Statement da 27/04/13 and plan.	ted

Page 108 of 308

C/PW 262	908	21/05/13	 An unidentified person. Name not stated. Address not stated. John Brian Hermitage. Address not stated. As above. 	1. Land at Hatfield Heath. 2. Definitive Map Sheet: TL51NW. Grid reference:- 552491, 215374.	To confirm the deposit of a statement and plan on 20/05/13; to admit to no additional public rights of way since, other than those marked on the plan accompanying this declaration.	Hatfield Heath.	00/00/00	One of the depositors has not stated their name and their signature is indecipherable. No public rights of way are shown within the landholding on the accompanying plan.	link
C/PW 263	360	20/07/01	 Peter Rushmer, for and on behalf of the Secretary of State for Defence. Defence Estates East, Stirling House, Denny End Road, Waterbeach, Cambridge, CB5 9QE. The Secretary of State for Defence. Address as above. 	1. DERA Shoeburyness Essex. 2. Definitive Map Sheets: TQ98NW, NE, TQ99SW, SE, TR08NW, TR09NW, SW. Grid reference:- 599200, 190900.	To confirm the deposit of a statement and plan on 27/03/01; to admit to no additional public rights of way since other than the ways described in the Schedule herein contained and indicated on the plan annexed to this Declaration.	Barling Magna; Foulness; Great Wakering; Part also lies in Southend on Sea Borough.	00/00/00	Appropriate parishes not stated.	link
C/PW 264	<mark>344</mark>							Now catalogued under C/PW 253.	
C/PW 265	<mark>361</mark>							Now catalogued under C/PW 252.	
C/PW 266	362	Unknown.	 John Wootton for and on behalf of PFDSavills Ltd. acting as agents for London Diocesan Fund. Address not stated. London Diocesan Fund. London Diocesan 	1. Land owned by London Diocesan Fund known as Scrips Farm, Grange Farm and Curd Hall Farm, Cut Hedge Lane Nr. Coggeshall Essex.	To admit to public footpaths, public bridleways and public byways only.	Bradwell; Coggeshall. Kelvedon.	00/00/00	One appropriate parish - Kelvedon - not stated. The landholding comprises two parcels.	link

	Statutory Declaration d 09/05/13 and plan.	ated
	Statutory Declaration d 27/03/01 and plan.	ated
1		
	Statement da 13/07/01 and plan.	ted

Page 109 of 308

1			House, 30 Causton Street, London, SW1P 4AU.	2. Definitive Map Sheets: TL82SW, SE. <u>Grid referenc</u> es:- 583902, 221505; 584497, 220759.					
C/PW 266	363	25/03/08	 Karen Georgina Smith on behalf of herself and the London Diocesan Fund land. Address not stated. London Diocesan Fund. Address not stated. 	1. Scrips and Grange Farms. 2. Definitive Map Sheets: TL82SW, SE. <u>Grid referenc</u> es:- 583902, 221505; 584497, 220759.	To confirm the deposit of a statement and plan on 23/11/07; to admit to no additional public rights of way since.	Bradwell; Coggeshall. Kelvedon.	00/00/00	Appropriate parishes not stated. Referred to as "Land South of River Blackwater" in the Register maintained by Essex Legal Services. The landholding comprises two parcels.	link
C/PW 266	567	27/11/07	 An unidentified person, perhaps K. S. Smith, on behalf of The London Diocesan Fund. Name not stated. Address not stated. The London Diocesan Fund. Address not stated. 	1. The land edged yellow on the attached map. 2. Definitive Map Sheets: TL82SW, SE. <u>Grid references:-</u> 583902, 221505; 584497, 220759.	To admit to public footpaths only.	Bradwell; Coggeshall; Kelvedon.	00/00/00	Appropriate parishes not stated. The depositor has not stated their name and their signature is indecipherable. Referred to as "Land South of River Blackwater" in the Register maintained by Essex Legal Services. Previously catalogued under C/PW 383. The landholding comprises two parcels.	link
C/PW 267								No documents are listed in Deeds Registry or catalogued in ELS List under C/PW 267.	

Statutory Declaration d 11/03/08 and plan. The plan is missing.	
Statement da 13/11/07 and plan.	

Page 110 of 308

	• • •					· · ·			
C/PW 268	364	Unknown.	 Peter Rushmer, for and on behalf of The Secretary of State for Defence. Defence States East, Stirling House, Denny End Road, Waterbeach, Cambridge, CB5 9QE. The Secretary of State for Defence. Address as above. 	1. Fingringhoe Ranges Essex. 2. Definitive Map Sheets: TM01NW, NE. Grid references:- 1. 603390, 217439. 2. 604712, 218416. 3. 603262, 218000; 4. 602976, 217808; 5. 603000, 217794; 6. 603077, 217826; 7. 603429, 216561.	To confirm the deposit of a statement and plan on 27/03/01 to admit to no additional public rights of way since 12/05/95, being the date of the lodgement of a previous Declaration.	Fingringhoe; Langenhoe;	00/00/00	Appropriate parishes not stated. The landholding comprises seven parcels.	link
C/PW 269	365	Unknown.	 Peter Rushmer, for and on behalf of The Secretary of State for Defence. Defence States East, Stirling House, Denny End Road, Waterbeach, Cambridge, CB5 9QE. The Secretary of State for Defence. Address as above. 	1. MDP Wethersfield Essex. 2. Definitive Map 572332, 233587; 572754, 234592; 572787, 234481; 570798, 232929; 571269, 232961; 570707, 232666; 570880, 232415; 570948, 232415; 571149, 232315; 571208, 232331; 571662, 232573.	To confirm the deposit of a statement and plan on 27/03/01 to admit to no additional public rights of way since 25/08/95, being the date of the lodgement of a previous Declaration.	Finchingfield; Sible Hedingham; Toppesfield; Wethersfield.	00/00/00	Three appropriate parishes - Finchingfield, Sible Hedingham and Toppesfield - not stated. The landholding comprises eleven parcels.	link
C/PW 270	366	Unknown.	1. Peter Rushmer, for and on behalf of The Secretary of State for Defence. Defence States East, Stirling House, Denny End Road, Waterbeach, Cambridge, CB5 9QE. 2. The Secretary of State for Defence. Address as above.	1. Carver Barracks, Wimbish, Essex. 2. Definitive Map Sheet: TL53NE, SE. Grid reference:- 556196, 234885.	To confirm the deposit of a statement and plan on 27/03/01 to admit to no additional public rights of way since 12/05/95, being the date of the lodgement of a previous Declaration.	Debden; Wimbish.	00/00/00	One appropriate parish - Debden - not stated.	link
<mark>C/PW 271</mark>	<mark>367</mark>							Now catalogued under C/PW 262.	
C/PW 271	<mark>368</mark>							Now catalogued under C/PW 262.	

Statutory Declaration d 27/03/01 and plan.	ated
Statutory Declaration d 27/03/01 and plan.	ated
Statutory Declaration d 27/03/01 and plan	ated

Page 111 of 308

C/PW 272	369	20/07/01	 John Selby North Lewis, Trustee of the Peter Harris and the Plumpton Estate Settlement. Address not stated. Peter Leslie Harris, Trustee of the Peter Harris and the Plumpton Estate Settlement. Address not stated. Joseph Hugh Harris, Trustee of the Peter Harris and the Plumpton Estate Settlement. West Niew, Bonacar, Penrith, CA11 9PG, Richard Ernest Barker, Trustee of the Peter Harris and the Plumpton Estate Settlement. Address not stated. The Trustees of the Peter Harris and the Plumpton Estate Settlement. Addresses as above. 	1. Land known as seventy nine acres of land at Ardleigh. 2. Definitive Map Sheets: TM02NW, NE. Grid references:- 604590, 229333; 604771, 229081; 605030, 229131; 605652, 229381.	To admit to public footpaths only.	Ardleigh.	00/00/00	The landholding comprises four parcels.	link
C/PW 273	370	Unknown.	 The Right Honourable R. H. C. Lord Braybrooke. Full name not stated. Audley End Estate Office, Bruncketts, Wendens Ambo, Saffron Walden, Essex, CB11 4JL. As above. 	1. The ways described in the attached schedule and shown on the accompanyingmap. 2. Definitive Map Sheets: TL43NE, SE, TL44SE, TL53NW, NE, SW, TL54SW, SE. Grid references:- 550952, 242314; 551799, 241697; 551916, 241141; 551288, 238982; 555151, 238747; 554094, 236766; 551735, 236205.	To admit to public footpaths, public bridleways and public byways only.	Originally Arkesden; Elmdon; Littlebury; Little Chesterford; Newport; Saffron Walden; Wendens Ambo; Wimbish. From 01/04/2004 Arkesden; Elmdon; Littlebury; Little Chesterford; Newport; Saffron Walden; Sewards End; Wendens Ambo; Wimbish.	00/00/00	Appropriate parishes not stated. The parish of Sewards End was created on 01/04/04. The accompanying plan is titled "Audley End Estate". Accompanied by a covering letter dated 07/08/01 from Stonehams, Solicitors, Saffron Walden, CB10 1AD, referring to the landholding as	link

Statement da 19/07/01 and plan.	
Statement da 03/08/01 and plan together with a schedu of the public rights of way.	

Page 112 of 308

								Braybrooke Settled Estate - Audley End, and advising that Lord Braybrooke is Tenant for Life. The landholding comprises seven parcels.	
C/PW 274	371	Unknown.	 Nicholas Reed. Bluegate Hall Farm, Great Bardfield, Braintree, Essex, CM7 4PZ. As above. 	 The access shown on the attached map. Definitive Map Sheet: TL63SE. Grid reference:- 567918, 230309. 	To give notice pursuant to the Highways Act 1980 that the access shown has not been dedicated to the public as a permanent public right of way.	Great Bardfield.	00/00/00	Countryside Stewardship agreement with the Ministry of Agriculture. Unless the agreement is terminated earlier, the access lasts until 20/09/08. The access comprises one site.	link
C/PW 275	376A	14/12/01	 J. D. Isaac. Mrs. A. Isaac. Full names not stated. Hill House Farm, Thorpe-Le-Soken. Clacton on Sea, Essex. As above. 	1. Hill House Farm, Thorpe-Le-Soken. 2. Definitive Map Sheet: TM12SE. Grid reference:- 615447, 223207.	To admit to public footpaths only.	Thorpe-Le-Soken.	00/00/00	Not catalogued on the original ELS List received by email on 04/08/10. Subsequently catalogued on ELS List as C/PW 280 with the discrete number 416. Since 416 is already allocated to C/PW 308, 376A has been used, being the discrete number for the associated Statutory Declaration with an added suffix.	link
C/PW 275	376	27/12/01	1. J. D. Isaac. A. Isaac.	1. Hill House Farm, Thorpe-Le-Soken.	To confirm the deposit of a	Thorpe-Le-Soken.	00/00/00	Previously catalogued under	link

Statement of I	Non
Intention to Dedicate a Rig of Way pursua to the Highwa Act 1980 date 24/10/00 and plan.	ght ant ys
Statement dat 11/12/01 and plan.	ed
Statutory Declaration da	ated

Page 113 of 308

			Full names not stated. Addresses not stated. 2. As above.	2. Definitive Map Sheet: TM12SE. Grid reference:- 615447, 223207.	statement and plan on 11/12/01; to admit to no additional public rights of way since the statement dated 11/12/01.			<mark>C/PW 280.</mark>	
C/PW 276	372	Unknown.	1. Nicholas John Frootko. Margaret Susan Frootko. The Goldings, Clays Lane, Loughton, Essex, IG10 2RZ. 2. As above.	 Goldings Farm Clays Lane Loughton Essex. Definitive Map Sheet: TQ49NW. Grid reference:- 543421, 197745. 	To admit to no public rights of way over the land.	Loughton.	00/00/00	Title Number EX631508. Accompanied by a covering letter dated 18/09/01 from Wiseman Lee, Solicitors, Wanstead, E11 2PU.	link
C/PW 277	<mark>350</mark>							Now catalogued under C/PW 257.	
C/PW 278	373	Unknown.	 Frederick George Storey, Wiston Hall, Nayland, Colchester, Essex, CO6 4LX, Christopher George Storey, 10 North Acres, Willisham, Ipswich, Suffolk, IP8 4SS. Robert Frederick Storey, 46 Wharncliffe Road, Ilkeston, Derby, DE7 5GF, as Trustees of the F G Storey Settlement and F J Storey Settlement. Trustees of the F G Storey Settlement and F J Storey Settlement. Addresses as above. 	1. Creak's Grove, Little Horkesley. 2. Definitive Map Sheet: TL93SE. Grid reference:- 596150, 232800.	To admit to no public rights of way over the land.	Little Horkesley.	00/00/00		link
C/PW 278	385	Unknown.	1. Frederick George Storey, Wiston Hall,	 Creak`s Grove, Little Horkesley. Definitive Map 	To confirm the deposit of a statement and	Little Horkesley.	00/00/00	Previously catalogued under C/PW 288.	link

20/12/01 and plan.
Statement dated 18/09/01 and plan.
Statement dated 02/12/01 and plan.
Statutory Declaration dated 28/05/02.

Page 114 of 308

			Nayland, Colchester, Essex, CO6 4LX, Christopher George Storey, 10 North Acres, Willisham, Ipswich, Suffolk, IP8 4SS. Robert Frederick Storey, 46 Wharncliffe Road, Ilkeston, Derby, DE7 5GF, as Trustees of the F G Storey Settlement and F J Storey Settlement. 2. Trustees of the F G Storey Settlement and F J Storey Settlement.	Sheet: TL93SE. Grid reference:- 596150, 232800.	plan on 11/12/01; to admit to no additional public rights of way since 11/12/01.				
C/PW 279	375	Unknown.	 Trevor Kendrew. Address not stated. As above. 	 Pitchbury Wood Coach Road Great Horkesley Colchester Essex. Definitive Map Sheet: TL92NE. Grid reference:- 596520,229300. 	To admit to no public rights of way over the land.	Great Horkesley.	00/00/00		link
C/PW 280	<mark>376</mark>							Now catalogued under C/PW 275.	
C/PW 281	377	19/12/01	1. Louise Smith, Assistant Land Agent authorised to sign on behalf of the Woodland Trust. Autumn Park, Dysart Road, Grantham, Lincolnshire, NG31 6LL. 2. The Woodland Trust. Address as above.	1. The Old Park, Brentwood, Essex. 2. Definitive Map Sheets: TQ68NW, TQ69SW. Grid reference:- 562180,190490.	To admit to public footpaths only.	Brentwood. From 01/04/2003: Brentwood: Herongate and Ingrave.	00/00/00	The parish of Herongate and Ingrave was created on 01/04/03.	link

No plan deposited.	
Statement dated 02/11/01 and plan.	
Statement dated 14/12/01 and plan.	

Page 115 of 308

C/PW 281	766	11/07/11	 Averil Harold, Legal Officer authorised to sign on behalf of The Woodland Trust. Kempton Way, Grantham, Lincolnshire, NG31 6LL. The Woodland Trust. Address as above. 	1. The Old Park, Thorndon, Brentwood. 2. Definitive Map Sheets: TQ68NW, TQ69SW. Grid reference:- 562180,190490.	To confirm the deposit of a statement and plan on 14/12/01; to admit to no additional public rights of way since the statement dated 14/12/01 other than those bridleways and footpaths marked on the plan accompanying this declaration.	Originally Brentwood. From 01/04/2003: Brentwood: Herongate and Ingrave.	00/00/00	The parish of Herongate and Ingrave was created on 01/04/03. One appropriate parish - Herongate and Ingrave - not stated. The Statement dated 14/12/01 did not mention bridleways.	Link
C/PW 282	378	08/01/02	1. Louise Smith, Assistant Land Agent authorised to sign on behalf of the Woodland Trust. Autumn Park, Dysart Road, Grantham, Lincolnshire, NG31 6LL. 2. The Woodland Trust. Address as above.	1. The Mores, Bentley, Brentwood, Essex. 2. Definitive Map Sheet: TQ59NE. Grid reference:- 556230, 196590.	To admit to public footpaths only.	Brentwood.	00/00/00		link

Statutory Declaration dated 28/06/11 and plan.
Statement dated 14/12/01 and plan.

Page 116 of 308

C/PW 282	767	11/07/11	 Averil Harold, Legal Officer authorised to sign on behalf of The Woodland Trust. Kempton Way, Grantham, Lincolnshire, NG31 6LL. The Woodland Trust. Address as above. 	1. The Mores, Bentley. 2. Definitive Map Sheet: TQ59NE. Grid reference:- 556230, 196590.	To confirm the deposit of a statement and plan on 14/12/01; to admit to no additional public rights of way since the statement dated 14/12/01, other than those marked on the plan accompanying this declaration.	Brentwood.	00/00/00	Appropriate parish not stated.	link	
C/PW 283	379	04/02/02	1. Louise Smith, Assistant Land Agent authorised to sign on behalf of the Woodland Trust. Autumn Park, Dysart Road, Grantham, Lincolnshire, NG31 6LL. 2. The Woodland Trust. Address as above.	1. Cygnet Wood, Stock, Essex. 2. Definitive Map Sheet: TQ69NE. Grid reference:- 568760,199480.	To admit to no public rights of way over the land.	Stock.	00/00/00		link	

Statutory Declaration dated 28/06/11 and plan.
Statement dated 01/02/02 and plan.

Page 117 of 308

C/PW 283	380	07/05/10	1. Averil Harold, Legal Officer authorised to sign on behalf of the Woodland Trust. Autumn Park, Dysart Road, Grantham, Lincolnshire, NG31 6LL. 2. The Woodland Trust. Address as above.	1. Cygnet Wood, Stock. 2. Definitive Map Sheet: TQ69NE. Grid reference:- 568910,199520.	To confirm the deposit of a statement and plan on 01/02/02; to admit to no additional public rights of way since the statement dated 01/02/02.	Stock.	00/00/00		Link
C/PW 284	381	Unknown.	 Godfrey E. Nelmes. Full name not stated. 4 Gardeners Cottages, Mowden Hall Lane, Hatfield Peverel, Nr Chelmsford, Essex, CM3 2NS. As above. 	1. The access shown on the attached map. 2. Definitive Map Sheets: TL70NE, TL71SE. Grid references:- 579115, 210751; 579124, 209523.	To give notice pursuant to the Highways Act 1980 that the access shown has not been dedicated to the public.	Hatfield Peverel.	00/00/00	Countryside Stewardship agreement with with DEFRA, although stated to be the Ministry of Agriculture in the statement. Unless the agreement is terminated earlier, the access lasts until 01/10/10. The access comprises two sites.	link

Statutory Declaration dated 26/04/10 and plan.	
Statement of Non Intention to Dedicate a Right of Way pursuant to the Highways Act 1980 dated 16/02/02 and plan.	

C/PW 285	382	Unknown.	 Peter Rushmer, for and on behalf of the Secretary of State for Defence. Defence Estates East, Stirling House, Denny End Road, Waterbeach, Cambridge, CB5 9QE. The Secretary of State for Defence. Address as above. 	1. MOD Shoeburyness. 2. Definitive Map Sheets: TQ98NW, NE, TQ99SW, SE, TR08NW, TR09NW, SW. Grid reference:- 599200, 190900.	To confirm the deposit of a statement and plan on 11/01/02; to admit to no additional public rights of way since other than the ways described in the Schedule herein contained and indicated on the plan annexed to this Declaration.	Barling Magna; Foulness; Great Wakering; Part also lies in Southend on Sea Borough.	00/00/00	Appropriate parishes not stated.	link
C/PW 286	383	Unknown.	1. H. J. Blackwell. Full name not stated. Herons Farm, Colne Road, Coggeshall, Ex, CO6 1TQ. 2. As above.	1. The access shown on the attached map. 2. Definitive Map Sheets: TL82NW, SW. Grid reference:- 582842, 225138.	To give notice pursuant to the Highways Act 1980 that the access shown has not been dedicated to the public as a permanent public right of way.	Coggeshall.	00/00/00	Countryside Stewardship agreement with the Ministry of Agriculture. Unless the agreement is terminated earlier, the access lasts until 30/09/10. The access comprises one site.	link
C/PW 287	384	Unknown.	 Philip Hugh Harland for and on behalf of the Church Commissioners for England. Millbank, London, SW1P 3JZ. The Church Commissioners for England. Address as above. 	1. Loft Hall Farm, Navestock; Navestock Hall Farm, Navestock Hall Farm, Navestock; Tanhouse & Princes Gate Farm, Navestock Side; West Wood, Thundersley; Tile Wood, Thundersley; Land at Thornewood (<i>sic</i>) Common, North Weald. 2. Definitive Map Sheets: TL40NE, SE, TQ59NW, NE, SW, TQ88NW. Grid references:	To admit to public footpaths only.	Benfleet; Kelvedon Hatch; Navestock; North Weald Bassett.	00/00/00	Three appropriate parishes - Benfleet, Kelvedon Hatch and North Weald Basset - not stated. The document states that the land lies in the Parishes and/or Communities of Navestock, Thundersley and North Weald. The landholding comprises twenty	

Statutory Declaratio 11/01/02 a plan.	and
Statement Intention to Dedicate a of Way pu to the High Act 1980 o 25/02/02 a plan.	o a Right rsuant nways dated
Statement 12/06/02 a three plan marked "CHURCH COMMISS RS NAVE ESTATE", "CHURCH COMMISS RS - NAVESTO ESTATE V WOOD & WOOD, THUNDEF , ESSEX" "North We	and s, SIONE STOCK I SIONE OCK VEST TILE RSLEY and

Page 119 of 308

				553950, 198870; 553500, 197810; 552450, 197460; 552450, 197270; 553320, 196410; 554120, 197000; 553900, 196990; 553880, 196800; 554010, 196590; 554010, 196590; 554000, 196160; 553850, 195250; 554410, 195790; 555450, 196880; 555870, 197350; 556070, 196820; 556590, 197150; 556450, 197610; 556630, 197890; 556500, 197900; 580560, 188130; 546580, 205350.				three parcels.	
C/PW 288	<mark>385</mark>							Now catalogued under C/PW 278.	
C/PW 289	386	Unknown.	1. Mark Stevens. Blue Barns Farm, Gt Leighs, Chelmsford, CM3 1PS. 2. As above.	1. The access shown on the attached map. 2. Definitive Map Sheet: TL71NW. Grid references:- 573349, 217838; 573599, 218140.	To give notice pursuant to the Highways Act 1980 that the access shown has not been dedicated to the public.	Great Leighs.	00/00/00	Countryside Stewardship agreement with DEFRA. Unless the agreement is terminated earlier, the access lasts until 30/09/10. The access comprises two sites.	link
C/PW 290	387	25/11/02	1. Douglas Maitland Roberts. Valerie Joan Roberts. Thorpe Park Farm, Thorpe-le-Soken, Clacton-on-Sea, Essex,	1. Thorpe Park Farm Thorpe-le-Soken Clacton-on-Sea Essex. 2. Definitive Map Sheets: TM11NE, TM12SE, TM22SW.	To admit to no public rights of way over the land.	Frinton and Walton; Thorpe-le-Soken.	00/00/00	One appropriate parish - Frinton and Walton - not stated. Replaced by a later statement dated 20/01/03,	link

respectively.	
Statement of Intention to Dedicate a Ri of Way pursu to the Highwa Act 1980 date 20/08/02 and plan.	ght ant lys ed
Statement da 21/11/02 and plan.	ted

Page 120 of 308

			CO16 0HN. 2. As above.	Grid references:- 619552, 221025; 620236, 221420; 620345, 220983; 618864, 220455; 619637, 220152.				catalogued under C/PW 295. The landholding comprises five parcels.	
C/PW 291	388	Unknown.	 Anthony Chisenhale- Marsh and Nicholas Smith, both for and on behalf of the Chisenhale-Marsh Estates Company. Buckingham Gate, London, SW1E 6LS. Chisenhale-Marsh Estates Company. Address as above. 	1. The land shown edged yellow on the attached plan. 2. Definitive Map Sheet: TL40SE. Grid references:- 548240, 203540; 548440, 203640; 548250, 203230; 548660, 202290; 547846, 202736; 547767, 201742; 546980, 201450; 548510, 201127; 547100, 200720; 547415, 201021; 547581, 200994; 548042, 200801.	To admit to public footpaths and public bridleways only.	Epping; North Weald Bassett; Theydon Garnon; Theydon Mount.	00/00/00	Appropriate parishes not stated. The landholding is referred to as Gaynes Park Estate on the accompanying plan. The landholding comprises twelve parcels.	link
C/PW 292	389	Unknown.	 Sarah Priestman, Trainee Land Agent authorised to sign on behalf of the Woodland Trust. Autumn Park, Dysart Road, Grantham, Lincolnshire, NG31 6LL. The Woodland Trust. Address as above. 	1. Fordham Hall Farm, Colchester, Essex. 2. Definitive Map Sheet: TL92NW. Grid references:- 592701, 229206; 592440, 228440; 593120, 228357; 592530, 228080; 592450, 227490; 593290, 227610.	To admit to no public rights of way over the land.	Aldham; Fordham; West Bergholt.	00/00/00	Appropriate parishes not stated. Accompanied by a letter dated 23/03/04 from The Woodland Trust to ECC Legal Services advising that the Statement dated 28/10/02 be disregarded. The landholding comprises six parcels.	link
C/PW 293	390	Unknown.	1. Christopher Newenham (Farm Manager). Tiptree, Colchester, Essex, CO5 0RF. 2. Wilkin & Sons Ltd.	1. Hunts Farm, Tollesbury; Prentice Hall Farm, Tollesbury; Bounds Farm, Goldhanger; Dennis` Farm, Tolleshunt Knights; Brook Hall Farm,	To admit to public footpaths only.	Golt hanger; Tiptree; Tollesbury; Tolleshunt D`arcy; Tolleshunt Knights.	00/00/00	The landholding comprises nine parcels.	Link

Statement da 21/11/02 and plan.	
Statement da 28/10/02 and plan	ted
Statement da 18/12/02 and plans.	

Page 121 of 308

			Address as above.	Tiptree; Trewlands					
				Farm, Tiptree;					
				Gatehouse Farm,					
				Tiptree; Tiptree Hall					
				Farm, Tiptree.					
				2. Definitive Map					
				Sheets: TL80NE,					
				TL81NE, SE,					
				TL90NW, TL91NW,					
				SW, SE.					
				Grid references:-					
				589028, 215340;					
				589658, 215103;					
				590440, 215225;					
				590758, 215819;					
				591366, 214294;					
				590189, 208124;					
				595951, 211059;					
				594535, 201068;					
				594699, 209643.					
				004000, 200040.					
C/PW 293	391	12/01/09	1. Christopher	1. Hunts Farm,	To admit to public	Goldhanger;	00/00/00	The landholding	link
0,1 11 200		12/01/00	Newenham (Director).	Tollesbury; Prentice	footpaths only.	Tiptree;		comprises twelve	
			Tiptree,	Hall Farm,		Tollesbury;		parcels.	
			Colchester,	Tollesbury; Bounds		Tolleshunt D`arcy;		paroolor	
			Essex,	Farm, Goldhanger;		Tolleshunt Knights.			
			CO5 0RF.	Dennis` Farm,		· • · • • • • • • • • • • • • • • • • •			
			2. Wilkin & Sons Ltd.	Tolleshunt Knights;					
			Address as above.	Brook Hall Farm,					
				Tiptree; Trewlands					
				Farm, Tiptree;					
				Gatehouse Farm,					
				Tiptree; Tiptree Hall					
				Farm, Tiptree.					
				2. Definitive Map					
				Sheets: TL80NE,					
				I II SINE SE					
				TL81NE, SE, TL90NW/ TL91NW/					
				TL90NW, TL91NW,					
				TL90NW, TL91NW, SW, SE.					
				TL90NW, TL91NW, SW, SE. Grid references:-					
				TL90NW, TL91NW, SW, SE. Grid references:- 589008, 215303;					
				TL90NW, TL91NW, SW, SE. Grid references:- 589008, 215303; 589401, 215055;					
				TL90NW, TL91NW, SW, SE. Grid references:- 589008, 215303; 589401, 215055; 589817, 215417;					
				TL90NW, TL91NW, SW, SE. Grid references:- 589008, 215303; 589401, 215055; 589817, 215417; 590727,215704;					
				TL90NW, TL91NW, SW, SE. Grid references:- 589008, 215303; 589401, 215055; 589817, 215417; 590727,215704; 590157, 215455;					
				TL90NW, TL91NW, SW, SE. Grid references:- 589008, 215303; 589401, 215055; 589817, 215417; 590727,215704; 590157, 215455; 590465, 215216;					
				TL90NW, TL91NW, SW, SE. Grid references:- 589008, 215303; 589401, 215055; 589817, 215417; 590727,215704; 590157, 215455; 590465, 215216; 590585, 215261;					
				TL90NW, TL91NW, SW, SE. Grid references:- 589008, 215303; 589401, 215055; 589817, 215417; 590727,215704; 590157, 215455; 590465, 215216; 590585, 215261; 590217, 208150;					
				TL90NW, TL91NW, SW, SE. Grid references:- 589008, 215303; 589401, 215055; 589817, 215417; 590727,215704; 590157, 215455; 590465, 215216; 590585, 215261; 590217, 208150; 594533, 210071;					
				TL90NW, TL91NW, SW, SE. Grid references:- 589008, 215303; 589401, 215055; 589817, 215417; 590727,215704; 590157, 215455; 590465, 215216; 590585, 215261; 590217, 208150;					

Statement dated 09/01/09 and seven plans.		
09/01/09 and		
09/01/09 and	 Statement da	ted
	09/01/09 and	
	seven plans.	

Page 122 of 308

				595904, 211056.					
C/PW 294	393	Unknown.	1. John Gerald Sixth Baron Rayleigh. Terling Place, Terling, Essex. David James Harden. Nanhoron, Pwllheli, Gwynedd, N. Wales. 2. As above.	1. (Part of) the Terling Estate. 2. Definitive Map Sheets: TL71NW, NE, SW, SE. 81NW, SW. Grid references:- 575730, 218140; 577420, 217060; 577420, 217060; 575770, 216280; 576860, 215600; 576640, 214800; 5766410, 214780; 576760, 214890; 578210, 215380; 579720, 215360; 580110, 214620; 579320, 213680; 577940, 213310 574320, 212930; 577380, 212140; 577600, 211530; 578450, 211730; 579860, 212580.	To admit to public footpaths and public bridleways only.	Boreham; Fairstead; Faulkbourne; Great and Little Leighs; Hatfield Peverel; Little Waltham; Terling; White Notley; Witham.	00/00/00	One appropriate parish - Little Waltham - not stated. The document states that the land lies in the Parishes of Terling, Fairstead, Hatfield Peverel, Witham, Great and Little Leighs, Boreham and White Notley. The landholding comprises seventeen parcels.	link
C/PW 294	394	Unknown.	 John Gerald Sixth Baron Rayleigh. Address not stated. David James Harden. Address not stated. As above. 	1. (Part of) the Terling Estate. 2. Definitive Map Sheets: TL71NW, NE, SW, SE. 81NW, SW. Grid references:- 575730, 218140; 577420, 217060; 575770, 216280; 576860, 215600; 576640, 215600; 576640, 214780; 576640, 214780; 576760, 214890; 578210, 215380; 579720, 215360; 580110, 214620; 579320, 213680; 577940, 213310 574320, 212930; 577380, 212140;	To confirm the deposit of a statement and plan on 25/07/00; to admit to no additional public rights of way since the statement dated 03/07/00.	Boreham; Fairstead; Faulkbourne; Great and Little Leighs; Hatfield Peverel; Little Waltham; Terling; White Notley; Witham.	00/00/00	Appropriate parishes not stated. The landholding comprises seventeen parcels.	link

Statement da 03/07/00 and plan.	ted
Statutory Declaration da 27/07/00 and plan.	ated

Page 123 of 308

				577600, 211530; 578450, 211730; 579860, 212580.					
C/PW 294	963	Unknown.	 John Gerald Sixth Baron Rayleigh. Terling Place, Terling, Essex. As above. 	1. (Part of) the Terling Estate. 2. Definitive Map Sheets: TL61NE, TL71NW, NE, SW, SE. Grid references:- 574630, 214480; 576280, 214320; 576911, 214767; 577333, 215048; 577390, 214595; 574510, 213730; 576160, 213100; 575320, 212140. 570286, 219217; 570832, 219048; 569575, 218675; 570670, 218420; 569700, 217950; 570800, 217590.	To admit to public footpaths and public bridleways only.	Boreham; Felsted; Great and Little Leighs; Great Waltham; Hatfield Peverel; Terling;	00/00/00	Two appropriate parishes - Felsted and Great Waltham - not stated. The document states that the land lies in the Parishes of Terling, Hatfield Peverel, Witham, Great and Little Leighs and Boreham. None of the landholding lies in Witham. The landholding comprises fourteen parcels.	link
C/PW 294	392	Unknown.	 John Gerald Sixth Baron Rayleigh. Address not stated. As above. 	1. (Part of) the Terling Estate. 2. Definitive Map Sheets: TL61NE, TL71NW, NE, SW, SE. Grid references:- 574630, 214480; 576280, 214320; 576911, 214767; 577333, 215048; 577390, 214595; 574510, 213730; 576160, 213100; 575320, 212140. 570286, 219217; 570832, 219048; 569575, 218675; 570670, 218420; 569700, 217950; 570800, 217590; 571455, 217874.	To confirm the deposit of a statement and plans dated 25/07/00; to admit to no additional public rights of way since the statement dated 24/07/00.	Boreham; Felsted; Great and Little Leighs; Great Waltham; Hatfield Peverel; Terling;	00/00/00	Appropriate parishes not stated. The landholding comprises fifteen parcels. One parcel was not delineated by yellow edging on the related plan deposited with the statement dated 24/07/00.	Link

Statement dated 24/07/00 and two plans, marked "LORD RAYLEIGH (1)" and "LORD RAYLEIGH (2)" respectively.	
Statutory Declaration date 27/07/00 and two plans.	

Page 124 of 308

C/PW 295	395	24/01/03	1. Douglas Maitland Roberts. Valerie Joan Roberts. Thorpe Park Farm, Thorpe-le-Soken, Clacton-on-Sea, Essex, CO16 0HN. 2. As above.	1. Thorpe Park Farm Thorpe-le-Soken Clacton-on-Sea Essex. 2. Definitive Map Sheets: TM11NE, TM12SE, TM22SW. Grid references:- 619552, 221025; 620236, 221420; 620345, 220983; 618864, 220455; 619637, 220152.	To admit to one public right of way on the land, being Public Footpath No 16 for the Parish of Frinton and Walton.	Frinton and Walton; Thorpe-le-Soken.	00/00/00	One appropriate parish - Frinton and Walton - not stated. This document replaced a previous statement dated 21/11/02, catalogued under C/PW 290. The landholding comprises five parcels.	link
C/PW 296	396	Unknown.	 Sarah Priestman, Trainee Land Agent authorised to sign on behalf of the Woodland Trust. Address not stated. The Woodland Trust. Address not stated. 	 Wheatley Wood (WOYD), Rayleigh, Essex. Definitive Map Sheet: TQ79SE. Grid reference:- 578611, 191090. 	To confirm the deposit of a statement and plan on 02/04/97; to admit to no additional public rights of way since other than those footpaths marked on the plan accompanying this declaration.	Rawreth.	00/00/00	Appropriate parish not stated.	link
C/PW 296	884	14/12/12	 Averil Harold, Legal Officer authorised to sign on behalf of the Woodland Trust. Kempton Way, Grantham, Lincolnshire, NG31 6LL. The Woodland Trust. Address as above. 	1. Wheatley Wood (WOYD), Rayleigh. 2. Definitive Map Sheet: TQ79SE. Grid reference:- 578611, 191090.	To confirm the deposit of a statutory declaration and plan on 27/01/03; to admit to no additional public rights of way since other than those footpaths marked on the plan accompanying this declaration.	Rawreth.	00/00/00	Appropriate parish not stated. Accompanied by a copy of a covering letter dated 11/12/12 from The Woodland Trust to Essex County Council. The landholding is delineated as the unhatched area edged red on the accompanying plan. Copy documents filed as original documents missing.	link

Statement da 20/01/03 and plan.	ted
Statutory Declaration d 27/01/03 and plan.	ated
Statutory Declaration d 07/12/12 and plan.	ated

Page 125 of 308

C/PW 297	397	Unknown.	 L. R. Fuller, Town Clerk, Loughton Town Council. Full name not stated. Buckingham Court, Rectory Lane, Loughton, Essex, IG10 2QZ. Loughton Town Council. Address as above. 	 Land shown edged red on the attached plan. Definitive Map Sheet: TQ49NW. Grid reference:- 544583, 197976. 	To admit to public footpaths, public bridleways and public byways only; to admit to one permissive path.	Loughton.	00/00/00	Appropriate parish not stated. The accompanying plans serve both Statement and Statutory Declaration. No public rights of way are shown within the landholding on the accompanying plans. The permissive path referred to is shown on one of the plans.	link
C/PW 297	398	Unknown.	 L. R. Fuller, Town Clerk, Loughton Town Council. Full name not stated. Buckingham Court, Rectory Lane, Loughton, Essex, IG10 2QZ. Loughton Town Council. Address as above. 	 Land edged red on the plan attached to the Statement. Definitive Map Sheet: TQ49NW. Grid reference:- 544583, 197976. 	To confirm the deposit of a statement and plans dated 26/02/0; to admit to no additional public rights of way since.	Loughton.	00/00/00	Appropriate parish not stated. The accompanying plans serve both Statement and Statutory Declaration.	link
C/PW 298	399	Unknown.	1. Graham Andrew John Morse. Haverhill Angling Club. Terry Langley. 30 Parkside, Haverhill, Suffolk, CB9 8NG. 2. As above.	1. Stoke - By - Clare Fishery. 2. Definitive Map Sheet: TL74SW. Grid reference:- 574675, 243246.	To admit to public footpaths, public bridleways, roads used as public paths and public byways only.	Ashen.	00/00/00	Appropriate parish not stated. The document states that the land lies in the County of Suffolk. No public rights of way are shown within the landholding on the accompanying plan. The accompanying plan serves both Statement and	link

2	tatement da 6/02/03 and lans.	
D 2	tatutory eclaration d 6/02/03 and lans.	
0	tatement da 9/07/02 and lan.	ted

Page 126 of 308

								Statutory		Г
								Declaration.		
C/PW 298	400	Unknown.	 Graham Morse. Queens Head, Queen Street, Haverhill. Terry Langley. 30 Parkside, Haverhill, Suffolk, CB9 8NG. As above. 	1. Stoke - By - Clare Fishery. 2. Definitive Map Sheet: TL74SW. Grid reference:- 574675, 243246.	Unknown. Paragraphs 3 and 4 of the document do not appear to have been filled out correctly and furthermore have been marked as not applicable.	Ashen.	00/00/00	Appropriate parish not stated. No public rights of way are shown within the landholding on the accompanying plan. The accompanying plan serves both Statement and Statutory Declaration.	link	
C/PW 299	401	Unknown.	 E. W. Bucknell. Full name not stated. Ladylands Farm, Norton Heath, Ingatestone, CM4 0LP. As above. 	1. Fingrith Hall, Horsfrithpark and Bassetts Farm. 2. Definitive Map Sheets: TL60NW, SW. Grid references:- 561159, 205034; 561650, 204982; 562202, 204957; 561517, 203875; 560530, 203300.	To admit to public footpaths, public bridleways and public byways only.	Blackmore; High Ongar; Highwood; Willingale.	00/00/00	One appropriate parish - High Ongar - not stated. The document states that the land lies in the parishes of Blackmore, Highwood, Norton Mandeville and Willingale. The landholding comprises five parcels.	link	
C/PW 299	402	Unknown.	 Eric W. Bucknell. Full name not stated. Address not stated. As above. 	1. Fingrith Hall, Horsfrithpark and Bassetts Farm. 2. Definitive Map Sheets: TL60NW, SW. Grid references:- 561159, 205034; 561650, 204982; 561517, 203875; 560530, 203300.	To confirm the deposit of a statement and plans on 20/03/96; to admit to no additional public rights of way since.	Blackmore; High Ongar; Highwood; Willingale.	00/00/00	Appropriate parishes not stated. The landholding comprises five parcels.	link	

Statutory Declaration d 09/07/02 and plan.	ated
Statement da 19/03/96 and plan.	ted
Statutory Declaration d 22/03/96 and plans.	alou

Page 127 of 308

C/PW 299	403	Unknown.	 E. W. Bucknell. Full name not stated. Ladylands Farm, Norton Heath, Ingatestone, CM4 0LP. As above. 	1. Fingrith Hall, Horsfrithpark, Bassetts Farm and Ladylands Farm. 2. Definitive Map Sheets: TL60NW, SW. Grid references:- 561159, 205034; 561650, 204982; 562202, 204957; 561517, 203875; 560530, 203300.	To admit to public footpaths, public bridleways and public byways only.	Blackmore; High Ongar; Highwood; Willingale.	00/00/00	One appropriate parish - High Ongar - not stated. The document states that the land lies in the parishes of Blackmore, Highwood, Norton Mandeville and Willingale. The landholding comprises five parcels.	link
C/PW 300	404	Unknown.	 Eric W. Bucknell. Full name not stated. Ladylands Farm, Norton Heath, Ingatestone, CM4 0LP. As above. 	1. Nabbotts Farm, Gardeners Farm and Hill Farm. 2. Definitive Map Sheets: TL70NW, TL71SW. Grid references:- 571470, 210597; 571785, 210290; 572090, 210192; 571826, 209989; 571639, 209724.	To admit to public bridleways only.	Broomfield; Springfield.	00/00/00	The landholding comprises five parcels.	link
C/PW 300	405	Unknown.	 Eric W. Bucknell. Full name not stated. Address not stated. As above. 	1. Nabbotts Farm, Gardeners Farm and Hill Farm. 2. Definitive Map Sheets: TL70NW, TL71SW. Grid references:- 571470, 210597; 571785, 210290; 572090, 210192; 571826, 209989; 571639, 209724.	To confirm the deposit of a statement and plan on 20/03/96; to admit to no additional public rights of way since.	Broomfield; Springfield.	00/00/00	The landholding comprises five parcels.	link
C/PW 300	406	Unknown.	1. E. W. Bucknell. Full name not stated. Ladylands Farm, Norton Heath, Ingatestone, CM4 0LP. 2. As above.	1. Nabbotts Farm, Gardeners Farm and Hill Farm. 2. Definitive Map Sheets: TL70NW, TL71SW. Grid references:- 571459, 210589;	To admit to public bridleways only.	Broomfield; Springfield.	00/00/00	Some of the land shown edged red on the plan accompanying the Statutory Declaration dated 22/03/96 is not so shown on	link

Statement da 09/01/03 and plans.	two	
Statement da 19/03/96 and plan.	ted	
Statutory Declaration d 22/03/96 and plan.		
Statement da 09/01/03 and plans.		

Page 128 of 308

I				571843, 210435;				the smaller plan		
				571643, 210435, 571783, 210297; 571668, 209731; 571831, 209974.				accompanying this Statement. The landholding comprises five parcels.		
C/PW 301								No documents are catalogued in Deeds Registry or in ELS List under C/PW 301.		
C/PW 302	407	Unknown.	 P. F. Magness, duly authorised by the owners of the land to make this statement on their behalf. Full name not stated. Nine Acres, Belstead Hall Farm, White Hart Lane, Chelmsford, CM1 6TD. L. P. Magness, duly authorised by the owners of the land to make this statement on their behalf. Full name not stated. Belstead Hall Farm, White Hart Lane, Chelmsford, CM1 6TD. Statement on their behalf. Full name not stated. Belstead Hall Farm, White Hart Lane, Chelmsford, CM1 6TD. P. F. Magness, L. P. Magness together with others. 	1. Belstead Hall Farm White Hart Lane Chelmsford Essex. 2. Definitive Map Sheets: TL70NW, TL71SW. Grid reference:- 572394, 210391.	To admit to public footpaths and public bridleways only.	Springfield.	00/00/00		link	
C/PW 303	408	Unknown.	 Stephen George Norris. Hole Farm, Ovington, Sudbury, Suffolk. Stephen George Norris, Thomas George Norris and Norris Bros. 	 Hole Farm, Ashen Road, Ovington, part of Ashen House Farm, Ashen, the land known as Stours Farm Ashen and Mill Farm Ashen Rd Clare and part of Street Farm Ashen. Definitive Map Sheet: TL74SW, SE. Grid references:- 575526, 244048; 	To admit to public footpaths only.	Ashen; Belchamp St. Paul; Ovington; Tilbury Juxta Clare.	00/00/00	The landholding comprises nine parcels.	link	

Statement da 07/07/03 and plans.	
Statement da 14/07/03 and plan.	ted

Page 129 of 308

		_					-		
				575234; 243176; 574583, 242258; 574817, 241935; 574983, 241911; 575090, 242177; 575243, 242166; 575921, 242156; 576240, 241737.					
C/PW 304	409	Unknown.	1. R. C. M. King. R. E. King. Full names not stated. Proctors, Beauchamp Roding, Ongar, Essex, CM5 0PJ. 2. As above.	1. Land at Fyfield. 2. Definitive Map Sheet: TL50NE. Grid reference:- 556721, 207145.	To admit to public footpaths only.	Fyfield.	00/00/00		link
C/PW 304	410	Unknown.	 R. C. M. King. R. E. King. Full names not stated. Addresses not stated. As above. 	 Land at Fyfield, Essex. Definitive Map Sheet: TL50NE. Grid reference:- 556721, 207145. 	To confirm the deposit of a statement and plan on 22/09/03; to admit to no additional public rights of way since.	Fyfield.	00/00/00		link
C/PW 305	411	Unknown.	 B. A. F. Swayne - Partner of Smiths Gore, Agents for and on behalf of the Co-operative Group (CWS) Limited Pension Fund. Full name not stated. The King`s Lodging, Minster Precincts, Peterborough, PE1 1XT. Co-operative Group (CWS) Limited Pension Fund, P O Box 53, New Century House, Manchester, M60 4ES. 	1. The land shown on Plan 1, Plan 2 and Plan 3. 2. Definitive Map Sheets: TL50NE, SE, TL51SE, TL60NW, SW, TL61SW, TL62NE, SE. Grid references:- 558100, 203580; 557910, 202890; 560040, 203980; 560020, 203150; 557870, 211180; 557680, 210640; 557680, 210510; 560530,209360; 566750, 225870; 568700, 227790; 569280, 227530; 569070, 226920; 568330, 225820; 569240, 225610.	To admit to public footpaths, public bridleways and public byways only.	Abbess, Beauchamp and Berners Roding; Bardfield Saling; Blackmore; Great Bardfield; Great Saling High Ongar; Stebbing; Willingale	00/00/00	One appropriate parish - Great Saling - not stated. Three parishes stated - Margaret Roding, Roxwell and Stondon Massey - not appropriate as none of the landholding appears to lie in them. Accompanied by a letter of introduction dated 20/08/03 from Co- operative Group Pension Fund Trustees Limited re B A F Swayne.	link

Statement da 22/09/03 and plan.	ted
Statutory Declaration d 22/09/03 and plan.	ated
Statement da 11/09/03 and three plans.	ted

Page 130 of 308

								The landholding comprises fourteen parcels.	
C/PW 305	412	Unknown.	1. Bennett Alan Felix Swayne, a member of the Firm of Smiths Gore, Agents for the Co- operative Group (CWS) Limited Pension Fund. Address not stated. 2. Co-operative Group (CWS) Limited Pension Fund. Address not stated.	1. The land shown on Plan 1, Plan 2 and Plan 3 accompanying this declaration and thereon edged red. 2. Definitive Map Sheets: TL50NE, SE, TL51SE, TL60NW, SW, TL61SW, TL62NE, SE. Grid references:- 558100, 203580; 557910, 202890; 560040, 203980; 560020, 203150; 557870, 211180; 557680, 210640; 558480, 210510; 560530,209360; 566750, 225870; 568700, 227790; 569280, 227530; 569070, 226920; 568330, 225820; 569240, 225610.	To confirm the deposit of a statement and plans on 23/09/03; to admit to no additional public rights of way since the statement dated 11/09/03.	Abbess, Beauchamp and Berners Roding; Bardfield Saling; Blackmore; Great Bardfield; Great Saling High Ongar; Stebbing; Willingale.	00/00/00	Six appropriate parishes - Abbess, Beauchamp and Berners Roding, Blackmore, Great Saling, High Ongar, Stebbing and Willingale - not stated. The landholding is shown edged black on the plans. The landholding comprises fourteen parcels.	link
C/PW 306	413	10/09/03	1. Martin Wootton. Thorpe Hall, Thorpe-le-Soken, Essex, CO16 0HE. 2. Tangram Leisure Limited. 41 New Road, Chippenham, Wiltshire, SN15 1JQ.	1. Thorpe Hall, Thorpe-le-Soken, Essex. 2. Definitive Map Sheet: TM12SE. Grid reference:- 618251, 221776.	To admit to public footpaths only.	Thorpe-le-Soken.	00/00/00		link
C/PW 307	414	Unknown.	1. P. A. E Boyton. D. M. Wheel. Full names not stated. Ponders Lodge, Fyfield, Ongar, CM5 0NN. 2. As above.	1. Ponders Lodge Farm. 2. Definitive Map Sheet: TL50NE. Grid references:- 556350, 207586; 556678, 207612; 557042, 207601; 556717, 207334;	To admit to public footpaths only.	Fyfield.	00/00/00	The landholding comprises six parcels.	link

Statutory Declaration d 19/12/03 and three plans.	
Statement da 01/09/03 and plan.	ted
Statement da 29/09/03 and plans.	

Page 131 of 308

				557041, 207106; 557239, 207083.					
C/PW 307	415	Unknown.	 Doris Mary Wheel. Phyllis Amy Elizabeth Boyton. Address not stated. As above. 	1. Land at Ponders Lodge, Fyfield, Essex. 2. Definitive Map Sheet: TL50NE. Grid references:- 556350, 207586; 556678, 207612; 557042, 207601; 556717, 207334; 557041, 207106; 557239, 207083.	To confirm the deposit of a statement and plans on 29/09/03; to admit to no additional highways since.	Fyfield.	00/00/00	The landholding comprises six parcels.	link
C/PW 308	416	05/09/03	 Mary Anne Fox. St. Mary's Farm, Gt. Bentley, Colchester, Essex. G. K. Mitchell Ltd. Address as above. 	1. St. Mary`s Farm. 2. Definitive Map Sheet: TM12SW. Grid references:- 611811, 221489; 612948, 221342; 612473, 220727; 612123, 220254.	To admit to public footpaths only.	Great Bentley	00/00/00	The landholding comprises four parcels.	link
C/PW 308	417	Unknown.	 Mary Fox, Director of G. K. Mitchell Ltd. St. Mary's Farm, Gt. Bentley, Colchester. G. K. Mitchell Ltd. Address as above. 	1. St. Mary's Farm. 2. Definitive Map Sheet: TM12SW. Grid references:- 611811, 221489; 612948, 221342; 612473, 220727; 612123, 220254.	To confirm the deposit of a statement and plan on 03/09/03; to admit to no additional public rights of way since the statement dated 03/09/03.	Great Bentley.	00/00/00	Previously catalogued under C/PW 309. The landholding comprises four parcels.	link
C/PW 309	<mark>417</mark>							Now catalogued under C/PW 308.	
C/PW 310	418	Unknown.	 P. W. Scott as Countryside Manager of the National Trust. Full name not stated. Address not stated. National Trust. Address not stated. 	1. Lower Barn Farm. 2. Definitive Map Sheet: TM03SE. Grid reference:- 607188, 232385.	To confirm the deposit of a statement and plan on 18/02/94; to admit to no additional public rights of way or boundary changes since.	Dedham.	00/00/00	There appears to be no record of the asssociated statement having been received. In the absence of a plan, it is not possible to pinpoint the site exactly.	link

0	
Statutory Declaration d 01/10/03 and plans.	four
Statement da 03/09/03 and plan.	ted
Statutory Declaration d 24/10/03 and plan.	ated
Statutory Declaration d 17/01/00. No plan deposited.	ated

Page 132 of 308

		T							
C/PW 311	419	Unknown.	 P. W. Scott as Countryside Manager of the National Trust. Full name not stated. Address not stated. National Trust. Address not stated. 	1. Hatfield Forest. 2. Definitive Map Sheets: TLTL51NW, 52SW. Grid reference:- 553800, 220210.	To confirm the deposit of a statement and plan on 28/01/94; to admit to no additional public rights of way or boundary changes since.	Hatfield Broad Oak.	00/00/00	Appropriate parish not stated. There appears to be no record of the asssociated statement having been received. In the absence of a plan, it is not possible to pinpoint the site exactly.	link
C/PW 312	420	Unknown.	 Rayleigh, the sole Director, Lord Rayleigh's Farms Limited, for and on behalf of Lord Rayleigh's Farms Limited. Full name not stated. Terling Place, Terling, Essex. Lord Rayleigh's Farms Limited. Address as above. 	1. (Part of) the Terling Estate. 2. Definitive Map Sheets: TL62SE, TL72SW, TL71NW, NE, SE. Grid references:- 569020, 222030; 569390, 221910; 569780, 221270; 571130, 219490; 570960, 219160; 576150, 217250; 576580, 217730; 577971, 211493.	To admit to public footpaths and public bridleways only.	Fairstead; Felsted; Hatfield Peverel; White Notley.	00/00/00	The document states that the land lies in the parishes of Terling, Fairstead, White Notley, Hatfield Peverel and Felsted. None of the landholding appears to lie in Terling. The landholding comprises eight parcels.	link
C/PW 313	421	Unknown.	1. Barrie Nigel Hughes, Mary Anne Hughes. Mill House, Mill Lane, Layer de la Haye, CO2 0JZ 2. As above.	Mill Grove. 2. Definitive Map Sheet: TL92SE. Grid reference:- 598276, 220525.	To admit to public footpaths only.	Layer de la Haye.	00/00/00		link
C/PW 313	422	15/01/04	 Barrie Nigel Hughes, Mary Anne Hughes. Address not stated. As above. 	Mill Grove. 2. Definitive Map Sheet: TL92SE. Grid reference:- 598276, 220525.	To confirm the deposit of a statement and plan on 30/10/03; to admit to no additional public rights of way since the statement dated 13/10/03.	Layer de la Haye.	00/00/00	Appropriate parish not stated.	link

Statutory Declaration d 17/01/00. No plan deposited.	ated
Statement da 17/11/03 and plans.	
Statement da 13/10/03 and plan.	ted
Statutory Declaration d 09/01/04 and plan.	ated

Page 133 of 308

C/PW 313	939	30/09/13	 Barrie Nigel Hughes, Mary Anne Hughes. Address not stated. As above. 	Mill Grove, Layer de la Haye, Colchester, Essex. 2. Definitive Map Sheet: TL92SE. Grid reference:- 598276, 220525.	To confirm the deposit of a statement and plan on 30/10/03; to confirm the deposit of a statutory declaration and plan dated 09/01/04 on 12/04/04; to admit to no additional public rights of way since the statement dated 13/10/03 and the statutory declaration dated 09/01/04.	Layer de la Haye.	00/00/00		link
C/PW 314	<mark>423</mark>							Now catalogued under C/PW 144.	
C/PW 314	<mark>424</mark>							Now catalogued under C/PW 144.	
C/PW 315	425	Unknown.	 Birkett Long. Red House, Colchester Road, Halstead, Essex, CO9 2DZ. R. R. Long. D. L. Colthorpe. A. H. Frost. C. J. Holmes. All c/o Birkett Long. Red House, Colchester Road, Halstead, Essex, CO9 2DZ. 	 Land at Manfield, Halstead. Definitive Map Sheet: TL83SW. Grid reference:- 581648, 230779. 	To admit to no public rights of way over the land.	Halstead.	00/00/00	A duplicate copy of the Statement and plan was also deposited.	link
C/PW 316	426	Unknown.	1. P. J. Gardner, duly authorised person on behalf of International Flavours & Fragrances IFF (Great Britain) Limited. Full name not stated.	1. Land at Liston. 2. Definitive Map Sheet: TL84NW. Grid references:- 584710, 245450; 584900, 245590.	To admit to no public rights of way over the land.	Liston.	00/00/00	The landholding comprises two parcels.	link

Statutory Declaration d 25/09/13 and plan.	ated
Statement da 01/03/04 and plan.	
Statement da 30/01/04 and plan.	ted

Page 134 of 308

			Duddery Hill, Haverhill, Suffolk, CB9 8LG. 2. International Flavours & Fragrances IFF (Great Britain) Limited. Address as above.						
C/PW 316	427	Unknown.	 P. J. Gardner, duly authorised person on behalf of International Flavours & Fragrances IFF (Great Britain) Limited. Full name not stated. Duddery Hill, Haverhill, Suffolk, CB9 8LG. International Flavours & Fragrances IFF (Great Britain) Limited. Address as above. 	1. Land at Liston. 2. Definitive Map Sheet: TL84NW. Grid references:- 584710, 245450; 584900, 245590.	To admit to one public footpath only.	Liston.	00/00/00	The landholding comprises two parcels.	link
C/PW 317	428	07/04/04	 S. J. Barton, Senior Bursar, on behalf of the Master, Fellows and Scholars of Jesus College, Jesus Lane, Cambridge, CB5 8DL. Full name not stated. Jesus College, Jesus Lane, Cambridge, CB5 8DL. The Master, Fellows and Scholars of Jesus College, Jesus Lane, Cambridge, CB5 8DL. Address as above. 	1. Elmstead Estate. 2. Definitive Map Sheets: TM02NE, SE. Grid references:- 606640, 226470; 608180, 225530; 607060, 225090; 607980, 224450.	To admit to public footpaths only.	Elmstead; Great Bromley.	00/00/00	The landholding comprises four parcels.	link
C/PW 317	429	07/04/04	 Stephen James Barton, Senior Bursar, on behalf of Master and Fellows of Jesus College, Cambridge. Address not stated. Master and Fellows of Jesus College, Cambridge. 	1. Land at Elmstead. 2. Definitive Map Sheets: TM 02NE, SE. Grid references:- 606640, 226470; 608180, 225530; 607060, 225090; 607980, 224450.	To confirm the deposit of a statement and plan on 25/04/04.	Elmstead; Great Bromley.	00/00/00	Appropriate parishes not stated. The landholding comprises four parcels.	link

Statement da 08/03/04 and plan.	
Statement da 25/03/04 and plan.	ted
Statutory Declaration d 25/03/04 and plan.	ated

Page 135 of 308

			Address not stated.							Ţ
C/PW 318	430	Unknown.	1. E. J. Webster (Mrs). Knights Hill, Cannons Green, Fyfield, Ongar, Essex, CM5 0SG. 2. As above.	1 .Fyfield Farms. 2. Definitive Map Sheets: TL50NE, SE. Grid references:- 557692, 207266; 558111, 207168; 557003, 206447; 557301, 206276; 557526, 206580; 557897, 205865.	To admit to public footpaths and public bridleways only.	Fyfield; High Ongar.	00/00/00	The landholding comprises six parcels.	link	
C/PW 318	431	Unknown.	 Elizabeth Jean Webster. Address not stated. As above. 	1 .Fyfield Farms. 2. Definitive Map Sheets: TL50NE, SE. Grid references:- 557692, 207266; 558111, 207168; 557003, 206447; 557301, 206276; 557526, 206580; 557897, 205865.	To confirm the deposit of a statement and plan on 23/03/04; to admit to no additional public rights of way since the statement dated 22/03/04.	Fyfield; High Ongar.	00/00/00	Appropriate parishes not stated. The landholding comprises six parcels.	link	
C/PW 319	432	Unknown.	 The Rt. Hon. The Earl of Inchcape. Address not stated. As above. 	The land edged brown on the attached plan. 2. Definitive Map Sheet: TL53SW. Grid references:- 551610, 233350; 552250, 233010.	To admit to public footpaths, public bridleways and public byways only.	Newport.	00/00/00	Appropriate parish not stated. The landholding comprises two parcels.	link	
C/PW 319	433	Unknown.	 The Rt. Hon. Earl of Inchcape, Chairman of Inchcape Family Estates Limited, on behalf of himself and other Directors of Inchcape Family Estates Limited. Manor Farm, Clyffe Pypard, Swindon, Wiltshire, SN4 7PY. Inchcape Family Estates Limited. Address as above. 	1. Land at Newport. 2. Definitive Map Sheet: TL53SW. Grid references:- 551610, 233350; 552250, 233010.	To confirm the deposit of a statement and plan on 17/12/03; to admit to no additional highways since.	Newport.	00/00/00	Appropriate parish not stated. The landholding comprises two parcels.	link	

Statement da 22/03/04 and plan.	ted
Statutory Declaration d 01/04/04 and plan.	ated
Statement da 17/12/03 and plan.	ted
Statutory Declaration d 14/05/04 and plan.	ated

Page 136 of 308

C/PW 320	434	Unknown.	 Nic Harper (Trustee) for and on behalf of The Guide Dogs for the Blind Association (Registered as a Charity No. 209617). Hillfields, Burghfield Common, Reading, RG7 3YG. The Guide Dogs for the Blind Association. Address not stated. 	1. Land to the rear of Peascroft, Lower Lane, Little Hallingbury, Essex. 2. Definitive Map Sheet: TL51NW. Grid reference:- 550464, 217286.	To admit to no public rights of way over the land.	Little Hallingbury.	00/00/00	link
C/PW 321	435	Unknown.	1. Leonard Gray, Solicitors for and on behalf of Mrs A. G. Hunter, Mrs S. Cole and Mrs C. Ford. 72-74 Duke Street, Chelmsford, Essex, CM1 1JY. 2. Anne Gilmour Hunter. Wickets. 24 Church Road, Wickham Bishops, Witham, Essex, CM8 3LA. Sue Cole. Mill House, Muckingford Road, West Tilbury, Essex, RM18 8TP. Clare Ford, Childerditch Hall, Childerditch, Brentwood, Essex, CM13 3HD.	1. Land lying to the west of Chelmer Road, Chelmsford, Essex. 2. Definitive Map Sheet: TL70NW. Grid reference:- 572136, 206557.	To give notice pursuant to Section 31(5) Highways Act 1980 that no rights of way across the land have been dedicated to the public.	Chelmsford.	00/00/00	link

Statement dated 29/06/04 and plan.	
Notice pursuant to Highways Act 1980 Section 31(5) dated 05/07/04 and plan.	

Page 137 of 308

C/PW 322	436	19/08/04	1. Sylvia M. Woodford. Full name not stated. Bolt Hall Farm, Canewdon, Rochford, SS4 3SA. 2. As above.	 Bolt Hall Farmhouse and adjoining land. Definitive Map Sheet: TQ89SE. Grid reference:- 589052, 194793. 	To admit to public footpaths only.	Canewdon.	00/00/00		link	
C/PW 323	<mark>437</mark>							Now catalogued under C/PW 109.		
C/PW 324	438	Unknown.	 An unidentified person for Strutt and Parker as agents on behalf of George Courtauld Farms. Name not stated. Coval Hall, Chelmsford, Essex, CM1 2QF. George Courtauld Farms. Address as above. 	1. Knights Farm. The access route shown on the attached map. 2. Definitive Map Sheet: TL82NW. Grid reference:- 584297, 228830.	To give notice pursuant to the Highways Act 1980 that the access has not been dedicated to the public.	Earls Colne.	00/00/00	Appropriate parish not stated. The depositor has not stated their name and their signature is indecipherable. Countryside Stewardship agreement with DEFRA. Unless the agreement is terminated earlier, the access lasts until 30/09/12. The access comprises one site.	link	
C/PW 325	439	Unknown.	 Karin Turner. Church Farm, Elmdon, Essex. As above. 	 The land situated in the parishes of Elmdon and Chrishall in the County of Essex shown edged red on the attached plan. Definitive Map Sheet: TL43NE. Grid references:- 546351, 239507; 545828, 239419; 546665, 239720. 	To admit to public footpaths, public bridleways and public byways only.	Elmdon.	00/00/00	The document states that the land lies in the parishes of Elmdon and Chrishall. None of the landholding lies in Chrishall. The landholding comprises three parcels.	link	

Statement da 10/08/04 and plan.	ted
Statement of Intention to Dedicate a Ri of Way pursu to the Highwa Act 1980 date 22/09/04 and plan.	ght ant iys
Statement da 20/01/04 and plan.	ted

Page 138 of 308

					1			r	
C/PW 326	440	Unknown.	 Christopher Humfrey Nils Chamberlain. Berewyk Hall, White Colne, Colchester, Essex, CO6 2QD. Christopher Humfrey Nils Chamberlain. Bridget Mary Chamberlain. Address as above. 	 Berewyk Hall Farm White Colne Colchester Essex CO6 2QD. Definitive Map Sheets: TL82NE, TL83SE. Grid reference:- 588075, 230250. 	To admit to public footpaths only.	White Colne.	00/00/00		link
C/PW 326	441	Unknown.	 Christopher Humfrey Nils Chamberlain. Address not stated. Christopher Humfrey Nils Chamberlain. Bridget Mary Chamberlain. Address as above. 	 Berewyk Hall Farm White Colne Colchester Essex CO6 2QD. Definitive Map Sheets: TL82NE, TL83SE. Grid reference:- 588075, 230250. 	To confirm the deposit of a statement and plan on 10/11/04; to admit to no additional public rights of way since the statement dated 08/11/04.	White Colne.	00/00/00		link
C/PW 327	442	Unknown.	 Gary Paul Sharp. Julie Sharp. Woodham Mortimer Lodge, Lodge Road, Woodham Mortimer, Maldon, CM9 6SJ. As above. 	 Fristling Hall Farm, Swan Lane, Stock, CM4 9QP. Definitive Map Sheets: TL60SE, TL69NE. Grid reference:- 567981, 200070. 	To admit to public footpaths and public bridleways only.	Margaretting; Stock.	00/00/00	One appropriate parish - Stock - not stated.	link
C/PW 328	443	Unknown.	1. John Edward Bayman. Middle Cottage, Sandwich Bay, Kent, CT13 9PG. Nigel Edward Bayman. Warhams, Bucks Green, Rudgwick, Horsham, West Sussex, RH12 3BU. David Wynne Bull. 34 South Molton Street, London,	1. Land at Shenfield, Brentwood, Essex. 2. Definitive Map Sheets: TQ59SE. TQ69NW, SW. Grid reference:- 560058, 194849.	To admit to public footpaths only.	Brentwood.	00/00/00		link

Statement da 08/11/04 and plan.	ted
Statutory Declaration da 19/03/04 and plan.	
Statement da 02/11/04 and plan.	ted
Statement da 26/10/04 and plan.	ted

Page 139 of 308

			F	1						—
			W1Y 2BP. 2. As above.							
C/PW 328	444	Unknown.	1. John Edward Bayman. Middle Cottage, Sandwich Bay, Kent, CT13 9PG. Nigel Edward Bayman. Warhams, Bucks Green, Rudgwick, Horsham, West Sussex, RH12 3BU. David Wynne Bull. 34 South Molton Street, London, W1Y 2BP. 2. As above.	1. Land at Shenfield, Brentwood, Essex. 2. Definitive Map Sheets: TQ59SE. TQ69NW, SW. Grid reference:- 560058, 194849.	To confirm the deposit of a statement and plan on 26/10/04; to admit to no additional public rights of way since the statement dated 26/10/04.	Brentwood.	00/00/00		link	
C/PW 329	445	20/12/04	 Strutt & Parker, Agents for and on behalf of Land Securities. St Margarets Street, Canterbury, Kent, CT1 2SL. Land Securities. Address as above. 	1. The Easton Park Estate. 2. Definitive Map Sheets: TL52NE, SE, TL62SW. Grid references:- 559779, 223238; 561209, 223864.	To admit to public footpaths, public bridleways, public byways and roads used as public paths only.	Broxted; Great Dunmow; Little Canfield; Little Easton.	00/00/00	Three appropriate parishes - Broxted, Great Dunmow and Little Canfield - not stated. The landholding comprises two parcels.	link	

Statutory Declaration d 26/10/04 and plan.	ated
Statement da 16/12/04 and plans.	

Page 140 of 308

C/PW 329	446	Unknown.	 Strutt & Parker, Agents for and on behalf of Land Securities. St Margarets Street, Canterbury, Kent, CT1 2SL. Land Securities. Address as above. 	1. The Easton Park Estate. 2. Definitive Map Sheets: TL52NE, SE, TL62SW. Grid references:- 559779, 223238; 561209, 223864.	To admit to public footpaths, public bridleways, public byways and roads used as public paths only.	Great Dunmow;	00/00/00	The landholding comprises two parcels.	link
C/PW 329	447	14/08/07	1. An unidentified person, a Director of L S Easton Park Investments Limited. Name not stated. 5 Strand, London, WC2N 5AF, C/o Strutt & Parker, 2 St. Margarets Street, Canterbury, Kent, CT1 2SL. 2. L S Easton Park Investments Limited. Address as above.	1. The Easton Park Estate. 2. Definitive Map Sheets: TL52NE, SE, TL62SW. Grid references:- (a) 559779, 223238; (b) 561209, 223864; (c) 558881, 221366; (d) 559588, 221603; (e) 560136, 221505.	To admit to public footpaths, public bridleways, and greenways (<i>sic</i>) only.	Broxted; Great Dunmow; Little Canfield; Little Easton.	00/00/00	The depositor has not stated their name and their signature is indecipherable. The landholding comprises five parcels.	link

10/01/05 and to plans.	
Statement date 18/12/06 and o plan.	

Page 141 of 308

	1	1	1	1					1
C/PW 330	448	Unknown.	1. The Hon. S. J. Butler. Full name not stated. 38 rue de Varenne, Paris, 75007, France. Malcolm Borthwick. 8 Old Church lane, Edinburgh, EH11 3PX, Scotland. Colin Russell. Compass House, Lypiatt Road, Cheltenham 3PX Glos, GL50 2QJ, 2. As above.	1. Bluebridge and Balls Farm. 2. Definitive Map Sheet: TL82NW. Grid reference:- 582154, 229650.	To admit to public footpaths only.	Greenstead Green and Halstead Rural.	00/00/00	Appropriate parish not stated. The document states that the land lies in the Parish of Halstead. Accompanied by a letter dated 22/11/04 from ECC Law & Administration to Strutt & Parker, Chelmsford advising that the plan submitted contains some inaccuracies and that the statement is undated is filed with the original deposited documents, together with a letter dated 02/12/04 from Strutt & Parker, Chelmsford to ECC in response.	Link

Γ	
Statement da	ted
15/06/04 and plan.	

Page 142 of 308

C/PW 331	451	21/09/05	 Timothy Hugh Breitmeyer. Address not stated. As above. 	 Land at Ashdon and Hadstock. Definitive Map Sheets: TL54NE, SE. Grid references:- 557640, 245240; 557780, 244204, 558930, 244280. 	To admit to public footpaths, public bridleways and public byways only.	Ashdon; Hadstock. Part also lies in Cambridgeshire.	00/00/00	The landholding comprises three parcels.	link
C/PW 331	449	25/01/05	 Adrian Horwood- Smart. Address not stated. John Andrew Charles Maitland. Address not stated. The Alan Breitmeyer 1987 Settlement. Address not stated. 	1. Land at Hadstock, Essex. 2. Definitive Map Sheets: TL54NE, SE. Grid references:- 556744, 245564; 557199, 245338; 556649, 244988.	To admit to public footpaths and public bridleways only.	Hadstock. Part also lies in Cambridgeshire.	00/00/00	The landholding comprises three parcels.	link
C/PW 331	450	05/02/05	 Patricia Anne Fenwick. Address not stated. Timothy Hugh Breitmeyer. Address not stated. As above. 	 Land at Hadstock, Essex. Definitive Map Sheets: TL54NE, SE. Grid reference:- 556890, 244910. 	To admit to public footpaths, public bridleways and public byways only.	Hadstock.	00/00/00	No bridleways or byways are shown within the landholding on the accompanying plan.	link
C/PW 332	452	01/12/04	1. G. D. Wallace. Margaret H. Wallace. Full names not stated. Kestrels, Main Road, Wormingford, Colchester, CO6 3AX. 2. As above.	 Land at the rear of Kestrels, Main Road, Wormingford. Definitive Map Sheet: TL93SW. Grid reference:- 593465, 231682. 	To admit to no public rights of way over the land while acknowledging the presence of Footpath 34.	Wormingford.	00/00/00		link

Statement da 29/11/04 and plan.	
Statement da 21/01/05 and plan.	
Statement da 14/02/05 and plan.	ted
Statement comprising a letter dated 25/11/04 and plan.	

Page 143 of 308

C/PW 333	454	21/01/05	 J. F. Atkinson, Trustee of the J E Atkinson 1986 Trust. Full name not stated. Haconby Hall, Nr. Bourne, Lincolnshire, PE10 OU7. The J E Atkinson 1986 Trust. Address as above. 	 Part Mell Farm, Tollesbury, Maldon, Essex. Definitive Map Sheets: TL90NE, TL91SE. Grid references:- 596033, 210072; 596634, 209798. 	To admit to public footpaths only.	Tollesbury.	00/00/00	The landholding comprises two parcels.	link
C/PW 333	455	21/01/05	 John F Atkinson, Trustee of the J E Atkinson 1986 Trust. Full name not stated. Address not stated. J E Atkinson 1986 Trust. Address not stated. 	 Part Mell Farm, Tollesbury, Maldon, Essex. Definitive Map Sheets: TL90NE, TL91SE. Grid references:- 596033, 210072; 596634, 209798. 	To confirm the deposit of a statement and plan on 22/01/05; to admit to no additional public rights of way since the statement dated 05/01/05.	Tollesbury.	00/00/00	The landholding comprises two parcels.	link
C/PW 333	453	05/01/06	1. A. K. M. St Joseph. A. V. St Joseph. Full names not stated. Mell Farm, Mell Road, Tollesbury, Maldon, Essex, CM9 8SS. 2. As above.	1. Land at Mell Farm. 2. Definitive Map Sheet: TL90NE. Grid reference:- 596335, 209249.	To admit to public footpaths only.	Tollesbury.	00/00/00		link
C/PW 333	784	13/01/12	1. A. K. M. St Joseph. A. V. St Joseph. Full names not stated. Mell Farm, Mell Road, Tollesbury, Maldon, Essex, CM9 8SS. 2. As above.	1. Land at Mell Farm. 2. Definitive Map Sheet: TL90NE. Grid reference:- 596335, 209249.	To admit to public footpaths only.	Tollesbury.	00/00/00		link

Statement da 05/01/05 and plan.	ted
Statutory Declaration da 10/01/05 and plan.	
Statement da 05/12/05 and plan.	ted
Statement da 10/01/12 and plan.	ted

Page 144 of 308

C/PW 334	456	Unknown.	 Anna Elizabeth Franklin, Secretary of the Chelmsford Diocesan Board of Finance Glebe Committee. Diocesan Office, 53 New Street, Chelmsford, Essex. Chelmsford Diocesan Board of Finance. Address as above. 	 The glebe field at Coggeshall, shown edged red on the plan annexed, and registered at H M Land Registry under Title Number EX583211. Definitive Map Sheet: TL82SW. Grid reference:- 584610, 222640. 	To admit to public footpaths numbers 17 and 20 only.	Coggeshall.	00/00/00	Title Number EX583211. The document is headed "STATUTORY DECLARATION of ANNA ELIZABETH FRANKLIN relating to Land in Coggeshall" but has been treated as a Statement.	link
C/PW 334	457	Unknown.	 Anna Elizabeth Franklin, Secretary of the Chelmsford Diocesan Board of Finance Glebe Committee. Diocesan Office, 53 New Street, Chelmsford, Essex. Chelmsford Diocesan Board of Finance Glebe Committee. Address as above. 	 The glebe field at Coggeshall. Definitive Map Sheet: TL82SW. Grid reference:- 584610, 222640. 	To confirm the making of a statutory declaration on 07/02/05 admitting to public footpaths numbers 17 and 20 only; to admit to one additional public footpath, part of public footpath number 1, since.	Coggeshall.	00/00/00	The statutory declaration made on 07/02/05 has been treated as a Statement.	link

Statement da 07/02/05 and plan marked "	
Statutory Declaration da 04/03/05 and plan marked "A1".	ated

Page 145 of 308

C/PW 335	459	Unknown.	1. R. B. Tattershall, Agent and Clerk to the Trustees of the Thomas Phillips Price Trust. Full name not stated. C/o Fortescues, Good Easter, Chelmsford, Essex, CM1 4RY. 2. Thomas Phillips Price Trust. Address as above.	1. Marks Hall Estate. 2. Definitive Map Sheets: TL82NW, NE, SW, SE. Grid references:- 584050, 226200; 584000, 227860; 584350, 227500; 586030, 226710; 585500, 226410; 5856070, 226490; 585640, 225210; 585820, 224150; 585820, 224150; 584910, 224080; 584940, 223640; 585760, 223370.	To admit to public footpaths, public bridleways and public byways only.	Coggeshall; Earls Colne; Greensted Green and Halstead Rural.	00/00/00	One appropriate parish - Greensted Green and Halstead Rural - not stated. The landholding comprises eleven parcels.	link
C/PW 335	460	Unknown.	 R. B. Tattershall, Agent to the Trustees of the Thomas Phillips Price Trust. Full name not stated. Address not stated. Thomas Phillips Price Trust. Address not stated. 	1. Marks Hall Estate. 2. Definitive Map Sheets: TL82NW, NE, SW, SE. Grid references:- 584050, 226200; 584000, 227860; 584350, 227500; 586030, 226710; 585500, 226410; 5856070, 226490; 585640, 225210; 585820, 224150; 584910, 224080; 584940, 223640; 585760, 223370.	To confirm the deposit of a statement and plan on 12/04/05; to admit to no additional public rights of way since.	Coggeshall; Earls Colne; Greensted Green and Halstead Rural.	00/00/00	Appropriate parishes not stated. The landholding comprises eleven parcels.	link
C/PW 336	461	22/04/05	 Andrew d'Angibau, Company Secretary, for and on behalf of Wick Farm Ltd. Wick Farm, Aldham, Colchester, Essex, CO6 3QY. Wick Farm Ltd. Address as above. 	1. Wick Farm. 2. Definitive Map Sheet: TL92NW. Grid references:- 590850, 226790; 592000, 226490; 592460, 226730; 592430, 226060.	To admit to public footpaths only.	Aldham; Chappel; Eight Ash Green.	00/00/00	The landholding comprises four parcels.	link
C/PW 337	462	02/06/05	1. Eva Maija Golding. Meghills Farm, Leaden Roding, Dunmow,	 Meghills Farm Leaden Roding Dunmow Essex. Definitive Map 	To admit to public footpaths only.	Aythorpe Roding; Leaden Roding.	00/00/00	One appropriate parish - Aythorpe Roding - not stated.	link

Statement da 12/04/05 and plan.	ted
Statutory Declaration d 26/04/05 and plan.	ated
Statement da 19/04/05 and plan.	ted
Statement da 27/05/05 and three plans.	ted

Page 146 of 308

I			Facey	Shaata, TI 5405				The	
			Essex. CM6 1QJ. 2. As above.	Sheets: TL51SE, TL61SW. Grid references:- 559278, 212876; 559692, 213087; 559898, 213347; 560101, 213243; 560213, 213020; 559693, 213884; 558732, 212617.				accompanying plan serves both Statement and Statutory Declaration. The landholding comprises seven parcels.	
C/PW 337	463	Unknown.	 Eva Maija Golding. Address not stated. As above. 	1. Meghills Farm Leaden Roding Dunmow. 2. Definitive Map Sheets: TL51SE, TL61SW. Grid references:- 559278, 212876; 559692, 213087; 559898, 213347; 560101, 213243; 560213, 213020; 559693, 213884; 558732, 212617.	To confirm the deposit of a statement and plan on 27/05/05; to admit to no additional highways since.	Aythorpe Roding; Leaden Roding.	00/00/00	One appropriate parish - Aythorpe Roding - not stated. The accompanying plan serves both Statement and Statutory Declaration. The landholding comprises seven parcels.	link
C/PW 338	464	18/05/05	 M. G. S. Curtis. Full name not stated. 25 Linton Road, Hastings, TN34 1TW. D. M. A. Wallace. Full name not stated. Nately Scures House, Scures Hill, Hook, Hants, RG 27 9JR. C. G. Rutter. Full name not stated. Ridgemont, East Stoke, Stoke sub Hamdon, Somerset, TA14 6 UQ. Victoria Curtis. 44 Huntingdon Road, Brampton, Cambs, PE28 4PA. As above. 	1. Numbers 1 & 2 New Houses, Moor End, Great Sampford. 2. Definitive Map Sheet: TL63NW. Grid reference:- 563854, 235952.	To admit to no public rights of way over the land.	Great Sampford.	00/00/00		link

D 27	atutory eclaration d 7/05/05.	
16	atement da 6/05/05 and an.	ted

Page 147 of 308

	405	00/00/05					00/00/00			
C/PW 338	465	09/08/05	 Maurice Gerald Seymour Curtis. 25 Linton Road, Hastings, East Sussex. Victoria Ada Curtis. 44 Huntingdon Road, Brampton, Cambridgeshire. Delicia Margaret Agnes Curtis. Nately Scures House, Scures Hill, Hook, Basingstoke , Hampshire. Charmaine Gay Rutter, Ridgemont, East Stoke, Stoke sub Hamdon, Somerset. As above. 	 The land at Great Sampford shown edged red on the plan attached to this declaration. Definitive Map Sheet: TL63NW. Grid reference:- 563854, 235952. 	To confirm the deposit of a statement and plan on 16/05/05; to admit to no additional highways since.	Great Sampford.	00/00/00		link	
C/PW 339	466	16/06/05	 Anthony Cyril Oliver. Olivers, The Avenue, Hornchurch, Essex, RM12 4AY. As above. 	 Part Brickwall Farm, Maldon Road, Colchester. Definitive Map Sheet: TL92SE. Grid reference:- 595939, 222669. 	To admit to no public rights of way over the land.	Stanway.	00/00/00	Appropriate parish not stated.	link	
C/PW 339	467	06/07/05	 Anthony Cyril Oliver. Olivers, The Avenue, Hornchurch, Essex. As above. 	 Part Brickwall Farm, Stanway. Definitive Map Sheet: TL92SE. Grid reference:- 595939, 222669. 	To confirm the deposit of a statement and plan on 16/06/05; to admit to no additional highways since.	Stanway.	00/00/00		link	
C/PW 340	468	Unknown.	 Richard Henry Scopes, Director, Frederick Gordon & Co Ltd. Westfield House, River Hill, Flamstead, Herts, AL3 8DA. Frederick Gordon & 	 Snails Hall Farm, Billericay, Essex. Definitive Map Sheet: TQ69SE. Grid reference:- 568657, 194038. 	To admit to no public rights of way over the land.	Billericay.	00/00/00		link	k k

Statutory Declaration d 03/08/05 and plan marked "P1".	ated
Statement da 09/04/05 and plan.	ted
Statutory Declaration d 17/06/05 and plan marked "PLAN 1".	ated
Statement da 20/09/05 and plan.	ted

Page 148 of 308

			Co Ltd.						
			Address as above.						
C/PW 340	469	Unknown.	1. Richard Scopes, Director, Frederick Gordon & Co Ltd. Westfield House, River Hill, Flamstead, Hertfordshire, AL3 8DA. 2. Frederick Gordon & Co Ltd. Address as above.	1. Snails Hall Farm, Billericay, Essex. 2. Definitive Map Sheet: TQ69SE. Grid reference:- 568657, 194038.	To admit to no public rights of way over the land.	Billericay.	00/00/00	One plan is marked up to show the position of signs indicating that the land is private and that there is no public right of way.	link
C/PW 341	473	Unknown.	1. Nigel McNaughton Nott. Catherine Elsie Nott. Maplestead Hall, Little Maplestead, Halstead, Essex, CO9 2SL. 2. As above.	 Part Maplestead Hall Farm. Definitive Map Sheet: TL83SW. Grid reference:- 581998, 234574. 	To admit to public footpaths, public bridleways, roads used as public paths and public byways only.	Little Maplestead.	00/00/00	Appropriate parish not stated. Public bridleways only are shown on the accompanying plan.	link
C/PW 341	472	Unknown.	1. Nigel McNaughton Nott. Maplestead Hall, Little Maplestead, Halstead, Essex, CO9 2SL. 2. As above.	 Part Maplestead Hall Farm. Definitive Map Sheet: TL83SW. Grid references: - 581785, 233762; 582473, 233400. 	To admit to public footpaths, public bridleways, roads used as public paths and public byways only.	Great Maplestead; Little Maplestead.	00/00/00	Appropriate parishes not stated. The landholding comprises two parcels.	link
C/PW 341	470	Unknown.	1. Andrew McNaughton Nott. Brooklands,, The Street, Pebmarsh, Essex, 2. As above.	 Part Maplestead Hall Farm. Definitive Map Sheet: TL83SW. Grid reference:- 582194, 233542. 	To admit to public footpaths, public bridleways, roads used as public paths and public byways only.	Little Maplestead.	00/00/00	Appropriate parish not stated. Public footpaths only are shown on the accompanying plan.	link
C/PW 341	471	Unknown.	1. Iain McNaughton Nott. 58 Baker Way, Witham, Essex, CM8 1FN. 2. As above.	 Part Maplestead Hall Farm. Definitive Map Sheet: TL83SW. Grid reference:- 582885, 233491. 	To admit to public footpaths, public bridleways, roads used as public paths and public byways only.	Little Maplestead.	00/00/00	Appropriate parish not stated. A footnote states "Note: There are in fact no routes on this land andtherefore none are shown on the plan attached.".	link

Statutory Declaration d 24/10/05 and plans marked "PLAN 1".	two
Statement da 12/08/05 and plan.	
Statement da 12/08/05 and plan. The plan is missing.	ted
Statement da 12/08/05 and plan.	
Statement da 20/08/05 and plan.	ted

Page 149 of 308

C/PW 341	478	15/12/08	 Andrew McNaughton Nott. Address not stated. As above. 	 Part Maplestead Hall Farm. Definitive Map Sheet: TL83SW. Grid reference:- 582194, 233542. 	To confirm the deposit of a statement dated 12/08/05; to admit to no additional public rights of way since the statement dated 12/08/05.	Little Maplestead.	00/00/00	Appropriate parish not stated.	link
C/PW 341	475	15/12/08	 Nigel McNaughton Nott. Catherine Elsie Nott. Address not stated. As above. 	 Part Maplestead Hall Farm. Definitive Map Sheet: TL83SW. Grid reference:- 581998, 234574. 	To confirm the deposit of a statement dated 12/08/05; to admit to no additional public rights of way since the statement dated 12/08/05.	Little Maplestead.	00/00/00	Appropriate parish not stated.	link
CPW 341	476	15/12/08	 Nigel McNaughton Nott. Address not stated. As above. 	 Part Maplestead Hall Farm. Definitive Map Sheet: TL83SW. Grid reference:- 582195, 234274. 	To confirm the deposit of a statement dated 12/08/05; to admit to no additional public rights of way since the statement dated 12/08/05.	Little Maplestead.	00/00/00	Appropriate parish not stated. North land.	link
CPW 341	477	15/12/08	 Nigel McNaughton Nott. Address not stated. As above. 	 Part Maplestead Hall Farm. Definitive Map Sheet: TL83SW. Grid references: - 581785, 233762; 582473, 233400. 	To confirm the deposit of a statement dated 12/08/05; to admit to no additional public rights of way since the statement dated 12/08/05.	Great Maplestead; Little Maplestead.	00/00/00	Appropriate parishes not stated. South land. The landholding comprises two parcels.	link
C/PW 341	479	15/12/08	 Iain McNaughton Nott. Address not stated. As above. 	 Part Maplestead Hall Farm. Definitive Map Sheet: TL83SW. Grid reference:- 582885, 233491. 	To confirm the deposit of a statement dated 20/08/05; to admit to no additional public rights of way	Little Maplestead.	00/00/00	Appropriate parish not stated.	link

Statutory Declaration d 05/12/08. No plan deposited.	ated
Statutory Declaration d 05/12/08 and plan.	ated
Statutory Declaration d 05/12/08 and plan.	ated
Statutory Declaration d 05/12/08 and plan.	ated
Statutory Declaration d 10/12/08. No plan deposited.	ated

Page 150 of 308

					since the statement dated 12/08/05.				
C/PW 342	480	Unknown.	1. W. D. Robson, J. R. Robson, A. H. Robson, M. T. Thomasin-Foster, R. S. Gosling, C. O. Gosling, A. C. Streeter, for and on behalf of Trustees of C. H. Gosling`s 1965 Settlement, Trustees of of C. H. Gosling`s Will Trust, Mr. and Mrs. W. D. Robson, Mr and Mrs R. S. Gosling, R. S. Gosling 1982 Settlement, Little Barrington Hall Farms Ltd. Full names not stated. Addresses not stated. 2. As above.	1. The land edged red on the attached map. 2. Definitive Map Sheets: TL51NW, NE, TL52SE. Grid reference:- 555240, 218474; 554579, 216425; 554588, 216437; 554991, 216523; 555036, 216546; 555093, 216532.	To admit to public footpaths and public bridleways only.	Great Canfield; Hatfield Broad Oak.	00/00/00	Appropriate parishes not stated. The accompanying plan is titled "Barrington Hall Estate". The landholding comprises six parcels.	link
C/PW 343	481	Unknown.	 Alan Francis Nicholls and Jennifer Mary Nicholls acting as Trustees of the A F Nott Will Trust. The Orchard, Braintree Road, Felsted, Dunmow, Essex, CM6 3DE. As above. 	 Approximately 53.37 hectares of land forming part of Wickham Hall Farm in the County of Essex shown edged red on the plan hereto. Definitive Map Sheet: TL83NW. Grid reference:- 582220, 237800. 	To admit to public footpaths, public bridleways and public byways only.	Wickham St Paul.	00/00/00	Appropriate parish not stated. No public bridleways or public byways are shown within the landholding on the accompanying plan although referred to in the document.	link
C/PW 343	482	30/08/05	 Bridget Elizabeth Moser. Linkside, Holland Road, Frinton-on Sea, Essex, CO13 9EN. As above. 	1. Part Wickham Hall. 2. Definitive Map Sheet: TL83NW. Grid reference:- 582640, 238250.	To admit to public footpaths, public bridleways and public byways only.	Wickham St Paul.	00/00/00	Appropriate parish not stated. No public bridleways or public byways are shown within the landholding on the accompanying plan although referred to in the document.	link

Statement da 12/09/05 and plan.	ted
Statement da 30/07/05 and plan.	ted
Statement da 08/08/05 and plan.	ted

Page 151 of 308

C/PW 343	483	15/12/08	 Bridget Elizabeth Moser. Address not stated. As above. 	1. Part Wickham Hall. 2. Definitive Map Sheet: TL83NW. Grid reference:- 582640, 238250.	To confirm the deposit of a statement dated 08/08/05 and plan; to admit to no additional public rights of way since.	Wickham St Paul.	00/00/00	Appropriate parish not stated.	link
C/PW 343	484	15/12/08	1. Alan Francis Nicholls and Jennifer Mary Nicholls acting as Trustees to the A F Nott Will Trust. Address not stated. 2. As above.	 Approximately 3.37 hectares of land forming part of Wickham Hall Farm. Definitive Map Sheet: TL83NW. Grid reference:- 582220, 237800. 	To confirm the deposit of a statement dated 30/07/05 and plan; to admit to no additional public rights of way since.	Wickham St Paul.	00/00/00	Appropriate parish not stated.	link
C/PW 344	485	Unknown.	 Miss S. Harrison. Full name not stated. Address not stated. As above. 	 The land edged brown on the attached plan. Definitive Map Sheet: TL92SW. Grid reference:- 593285, 223936. 	To admit to public footpaths, public bridleways and public byways only.	Copford.	00/00/00	Appropriate parish not stated. No public bridleways or public byways are shown within the landholding on the accompanying plan although referred to in the document.	link
C/PW 345	486	19/09/05	1. Birkett Long on behalf of Mr and Mrs R F Jiggins. Full name not stated. Red House, Colchester Road, Halstead, Essex, CO9 2DZ. 2. Mr and Mrs R .F. Jiggins. Full name not stated. Goulds Farm, Rayne.	1. Goulds Farm, Rayne. 2. Definitive Map Sheet: TL72SW. Grid references:- 572551, 223469; 572214, 222866; 572402, 222434; 572329, 222142; 572181, 221960.	To admit to public footpaths only.	Rayne.	00/00/00	The landholding comprises five parcels.	link
C/PW 346	962	Unknown.	1. John Bolingbroke, on behalf of the Bolingbroke Family. Willoughby House, 6 Willoughby Avenue, West Mersea,	 Land off Seven Ash Green, Chelmsford. Definitive Map Sheet: TL70NW. Grid reference:- 	To give notice pursuant to the Highways Act 1980 that the access shown has not been	Chelmsford.	00/00/00	The open access shown on the attached plan is being provided through a permissive	link

Statutory Declaration d 26/08/08. No plan deposited.	ated
Statutory Declaration d 01/10/08. No plan deposited.	ated
Statement da 04/07/05 and plan.	ted
Statement comprising a letter from Bir Long dated 24/08/05 and plan.	
Statement of Intention to	
Dedicate a Ri of Way pursu to the Highwa	ant iys
Act 1980 date	a

Page 152 of 308

			Colchester, Essex, CO5 8AU. 2. The Bolingbroke Family. Address as above.	571232, 207899.	dedicated to the public.			access arrangement. Notification of the suspension of the permissive access arrangement referred to above has been given by a letter dated 06/11/15 from John Bolingbroke, West Mersea, CO5 8AU.	
C/PW 346	487	Unknown.	 John Bolingbroke, on behalf of the Bolingbroke Family. The Bell House, Malting Green, Layer de-la-Haye, Colchester, CO2 0JA. The Bolingbroke Family. Address as above. 	1. Brambles Land. 2. Definitive Map Sheet: TL70NW. Grid reference:- 571232, 207899.	To admit to no public rights of way over the land.	Chelmsford.	00/00/00	Appropriate parish not stated. The document states that the land lies in the District of Chelmsford.	link
C/PW 346	488	Unknown.	 An unidentified person, thought to be John Bolingbroke, on behalf of the Bolingbroke Family. Name not stated. Address not stated. The Bolingbroke Family. Address not stated. 	1. Brambles Land. 2. Definitive Map Sheet: TL70NW. Grid reference:- 571232, 207899.	To confirm the deposit of a statement and plan on 15/12/05; to admit to no additional public rights of way since the statement dated 10/12/05.	Chelmsford.	00/00/00	Appropriate parish not stated. The depositor has not stated their name and their signature is indecipherable.	link

02/04/07 and plan.	
Statement da 10/12/05 and plan.	ted
Statutory Declaration d 18/12/05 and plan.	ated

Page 153 of 308

C/PW 346	769	11/07/11	 John Bolingbroke, on behalf of the Bolingbroke Family. Willoughby House, 6 Willoughby Avenue, West Mersea, Colchester, CO5 8AU. The Bolingbroke Family. Address as above. 	1. Brambles Land. 2. Definitive Map Sheet: TL70NW. Grid reference:- 571232, 207899.	To admit to no public rights of way over the land.	Chelmsford.	00/00/00	Appropriate parish not stated. The document states that the land lies in the District of Chelmsford. Accompanied by a signed receipt dated 11/07/11 attached to a copy of the statement and plan to confirm that the latter was deposited and signed for.	link
C/PW 346	773	26/07/11	 An unidentified person, thought to be John Bolingbroke, on behalf of the Bolingbroke Family. Name not stated. Address not stated. The Bolingbroke Family. Address not stated. 	1. Brambles Land. 2. Definitive Map Sheet: TL70NW. Grid reference:- 571232, 207899.	To confirm the deposit of a statement and plan on 11/07/11; to admit to no additional public rights of way since the statement dated 11/07/11.	Chelmsford.	00/00/00	Appropriate parish not stated. The depositor has not stated their name and their signature is indecipherable.	link
C/PW 347	489	23/12/05	 Harold Donaldson Patrick Rankin. James Harold Donaldson Rankin. Little Hall Farms Ltd, Little Stambridge Hall, Rochford, Esssex. As above. 	1. Little Hall Farms. 2. Definitive Map Sheet: TQ89SE. Grid references:- 588952, 191767; 589201, 190497; 588591, 190474.	To admit to public footpaths and public bridleways only.	Rochford; Stambridge.	00/00/00	One appropriate parish - Stambridge - not stated. The landholding comprises three parcels.	link

Statement 11/07/11 a plan.	
Statutory Declaratior 11/07/11 a plan.	
Statement 15/12/05 a plan.	

Page 154 of 308

C/PW 348	490	01/12/05	 T. W. Glover. Full name not stated. Mill Farm, Thorrington, Colchester, Essex, CO7 8JJ. As above. 	1. Land at Mill Farm. 2. Definitive Map Sheet: TM01NE. Grid reference:- 608144, 219666.	To admit to public footpaths only.	Alresford; Thorrington.	00/00/00	Appropriate parishes not stated.	link
C/PW 348	491	09/01/06	 T. W. Glover. Full name not stated. Mill Farm, Thorrington, Colchester, Essex, CO7 8JJ. As above. 	1. Mill Farm. 2. Definitive Map Sheet: TM01NE. Grid reference:- 608144, 219666.	To confirm the deposit of a statement dated 01/12/05 and plan; to admit to no additional public rights of way since.	Alresford; Thorrington.	00/00/00	One appropriate parish - Alresford - not stated.	link
C/PW 349	492	Unknown.	 J. O. Parker. Full name not stated. C/o Strutt & Parker, Coval Hall, Chelmsford, Essex, CM1 2QF. As above. 	 Thrift Wood and adjacent land at Woodham Mortimer. Definitive Map Sheets: TL70NE, TL80NW. Grid reference:- 580445, 205544. 	To admit to public footpaths only.	Danbury; Woodham Mortimer; Woodham Walter.	00/00/00	Two appropriate parishes — Danbury and Woodham Walter - not stated.	link

Statement da 21/11/05 and plan.	ted
Statutory Declaration d 05/01/06 and plan.	ated
Statement da 17/11/05 and plan.	ted

Page 155 of 308

C/PW 349	493	Unknown.	 Jonathan Oxley Parker. Faulkbourne Hall, Witham, Essex, CM8 1SP. As above. 	1. Land at Thrift Wood. 2. Definitive Map Sheets: TL70NE, TL80NW. Grid reference:- 580445, 205544.	To confirm the deposit of a statement and plan on 28/11/05; to admit to no additional public rights of way since.	Danbury; Woodham Mortimer; Woodham Walter.	00/00/00	Appropriate parishes not stated.	link
C/PW 350	494	Unknown.	 John Boyne on behalf of Pegasi Management Company Limited. C/o Strutt and Parker, Coval Hall, Chelmsford, Essex, CM1 2QF. Pegasi Management Company Limited. Address as above. 	1. The Quendon Estate. 2. Definitive Map Sheets: TL42NE, TL43SE, TL52NW, TL53NW, SW. Grid references:- 550137, 234332; 551232, 233819; 549470, 232740; 550635, 231831; 551366, 233612; 552271, 232183; 549237, 231385; 549731, 231354; 550827, 230163; 551066, 230099; 551976, 230372; 550568, 229611; 551187, 229643; 550713, 229094.	To admit to public footpaths, public bridleways and public byways only.	Arkesden; Clavering; Newport; Quendon and Rickling; Ugley; Wicken Bonhunt.	00/00/00	Five appropriate parishes - Arkesden, Clavering, Newport, Quendon and Rickling and Ugley - not stated. The document states that the land lies in the Parish of Wicken Bonhunt and Quendon. The landholding comprises fourteen parcels.	link
C/PW 351	495	16/02/06	1. John Walter Robinson. Canewdon Hall Farm, Canewdon, Rochford, Essex, SS4 3QW. Paul William Robinson. Betts Farm, Lower Road, Hockey (<i>sic</i>), Essex, SS5 5LR. Sally Ann Stokes.	 Land Lying to the North of Sumpters Way. Definitive Map Sheet: TQ79SE. Grid reference:- 576678, 193502. 	To admit to public footpaths only.	Sutton.	00/00/00		link

Statutory Declaration d 16/01/06 and plan.	ated
Statement da 07/03/06 and plan titled "Quendon Es - Rights of Wa	tate
Statement da 16/02/06 and plan.	ted

Page 156 of 308

			Lower Wyburns Farm,						
			Lower Wyburns Faim, Thundersley, Rayleigh, Essex. Michael Elwyn Hughes. The Black Barn, Lubards Lodge Farm, Hullbridge Road, Rayleigh, Essex, SS6 9QG, (previously 22 South Street, Rochford, Essex, SS4 1BQ). Peter Blomfield Willows. Clarendon House, Clarendon Road, Redhill, Surrey, RH1 1FB. 2. As above.						
C/PW 351	496	19/07/06	 John Walter Robinson. Address not stated. Paul William Robinson. Address not stated. Sally Ann Stokes. Address not stated. Michael Elwyn Hughes. Address not stated. Peter Blomfield Willows. Address not stated. 2. As above. 	 Land Lying to the North of Sumpters Way. Definitive Map Sheet: TQ88NE. Grid reference:- 587854, 188648. 	To confirm the deposit of a statement and plan on 16/02/06; to admit to no additional public rights of way since the statement dated 16/02/06.	Sutton.	00/00/00	Appropriate parish not stated.	link
C/PW 352	497	Unknown.	 Peter G. Kirby, Land Manager, a representative of Martin Grant Homes Limited. Full name not stated. Address not stated. Martin Grant Homes Limited. Address not stated. 	 Shotgate Farm South End Road Wickford Essex. Definitive Map Sheet: TQ79SE. Grid reference:- 576678, 193502. 	To admit to public footpaths only.	Originally Basildon. From 01/04/2007: Shotgate.	00/00/00	The parish of Shotgate was created on 01/04/07.	link

Statutory Declaration d	
Declaration d	ated
05/07/06 and plan.	
pian	
Statement da	ted
05/01/06 and	leu
plan.	
-	

Page 157 of 308

C/PW 352	498	Unknown.	 Peter Kirby, an officer of Martin Grant Homes Limited. Address not stated. Martin Grant Homes Limited. Address not stated. 	 Shotgate Farm South End Road Wickford Essex. Definitive Map Sheet: TQ79SE. Grid reference:- 576678, 193502. 	To admit to public footpaths only.	Originally Basildon. From 01/04/2007: Shotgate.	00/00/00	The parish of Shotgate was created on 01/04/07.	link
C/PW 353	499	08/02/06	1. Eamonn Ryan, Director of Drury Investments Ltd. Suite 17-18 Riverside House, Lower Southend Road, Wickford, Essex, SS1 8PB. 2. Drury Investments Ltd. Address as above.	 Thorpe Park Golf Club, Thorpe le Soken. Definitive Map Sheet: TM12SE. Grid reference:- 619016, 221458. 	To confirm the deposit of a statement and plan on 20/01/06: to admit to no additional public rights of way since the statement dated 18/01/06.	Thorpe le Soken.	00/00/00	Accompanied by a letter dated 10/02/06 from ECC Legal Services to E Ryan Developments, Thorpe le Soken, advising they do not have the statement said to have been deposited on 20 January 2006.	link
C/PW 354	500	Unknown.	 John Devall, as Operational Director Water & Networks, for and on behalf of Northumbrian Water Ltd. Address not stated. Northumbrian Water Ltd. Address not stated. 	 The land edged brown on the attached plan. Definitive Map Sheet: TQ49SE. Grid reference:- 545606, 193695. 	To admit to public footpaths, public bridleways and public byways only.	Chigwell.	00/00/00	No bridleways or byways are shown within the landholding on the accompanying plan.	link
C/PW 354	501	Unknown.	 John Devall, as Operational Director Water & Networks, acting for Northumbrian Water Limited. Address not stated. Northumbrian Water Limited. Address not stated. 	 Chigwell Water Treatment Works Access. Definitive Map Sheet: TQ49SE. Grid reference:- 545606, 193695 	To confirm the deposit of a statement and plan on 19/04/06; to admit to no additional public rights of way since.	Chigwell.	00/00/00		link

Statutory Declaration da 05/01/06 and plan marked "PK1".	ated
Statutory Declaration da 06/02/06 and plan	
Statement da 19/04/06 and plan.	ted
Statutory Declaration da 08/01/07 and plan.	ated

Page 158 of 308

C/PW 355	502	13/07/06	1. M. D. M. Keddie. Full name not stated. Ark House, Rochford, Essex, SS4 1PJ. 2. As above.	 Primrose and Potash Woods on The Lawn Estate, Hall Road, Rochford, Essex. Definitive Map Sheets: TQ89SW, SE. Grid references:- 584932, 190887; 584600, 190418. 	To admit to no public rights of way over the land.	Rochford.	00/00/00	The document states that the land lies in the Parish of St. Andrew`s in the District/Borough of Rochford. The landholding comprises two parcels.	link
C/PW 355	503	19/07/06	 Murray David Maitland Keddie. Address not stated. As above. 	1. Primrose Wood, off Hall Road, Rochford, Essex. 2. Definitive Map Sheets: TQ89SW, SE. Grid references:- 584932, 190887; 584600, 190418.	To confirm the deposit of a statement and plan on 12/07/06; to admit to no additional public rights of way since.	Rochford.	00/00/00	The landholding comprises two parcels.	link
C/PW 356	504	Unknown.	 Henry Richards, Managing Director, on behalf of Landmatch Ltd. Buckingham Place, London, SW1 6HR. Landmatch Ltd. Address as above. 	1. Land at Wivenhoe. 2. Definitive Map Sheet: TM02SW. Grid reference:- 604403, 222749.	To admit to public footpaths only.	Wivenhoe.	00/00/00	Land east of Field Way and Rectory Road.	link
C/PW 356	926	22/08/13	1. Robert Bloomfield, Director, WL2010 Limited. Estuary House, Whitehall Road, Colchester, CO2 8HA. 2. WL2010 Limited. Address as above.	1. Land lying to the north east of Rectory Road Wivenhoe. 2. Definitive Map Sheet: TM02SW. Grid reference:- 604450, 222730.	To admit to public footpaths only; to admit to certain permissive paths.	Wivenhoe.	00/00/00	Title Number EX664410. Previously catalogued under C/PW 555. Accompanied by a covering letter dated 21/08/13 from Ellisons, Solicitors, Colchester, CO1 1NP.	link

Statement da 12/07/06 and plan.	ted
Statutory Declaration d 18/07/06 and plan.	
Statement da 14/06/06 and plan.	ted
Statement da 20/08/13 and plan.	ted

Page 159 of 308

C/PW 357	505	Unknown.	1. Roy Frederick Clarke. Blackwater farm, Lee Wick Lane, St. Osyth, Clacton On Sea Essex, CO16 8ES. 2. As above.	 High Birch Road, St. Osyth. Definitive Map Sheets: TM11NW, 12SW. Grid reference:- 613783,220074. 	To admit to no public rights of way over the land.	St. Osyth.	00/00/00		link
C/PW 357	506	Unknown.	 Roy Frederick Clarke. Address not stated. As above. 	1. High Birch Road, St. Osyth, Essex. 2. Definitive Map Sheets: TM11NW, 12SW. Grid reference:- 613783, 220074.	To confirm the deposit of a statement and plan on 14/06/06; to admit to no additional public rights of way since.	St. Osyth.	00/00/00		link
C/PW 358	507	Unknown.	1. Roy Frederick Clarke. Blackwater Farm, Lee Wick Lane, St. Osyth, Clacton On Sea Essex, CO16 8ES. 2. As above.	1. Land at Lee Wick Lane. 2. Definitive Map Sheet: TM11SW. Grid references:- 610571, 214696; 610817, 214829; 610972, 214842; 610957, 214450.	To admit to no public rights of way over the land.	St. Osyth.	00/00/00		link
C/PW 358	508	Unknown.	 Roy Frederick Clarke. Address not stated. As above. 	1. Land at Lee Wick Lane, St. Osyth, Essex. 2. Definitive Map Sheet: TM11SW. Grid references:- 610571, 214696; 610817, 214829; 610972, 214842; 610957, 214450.	To confirm the deposit of a statement and plan on 14/06/06; to admit to no additional public rights of way since.	St. Osyth.	00/00/00		link
C/PW 359	510	09/08/06	 Patricia Mary Keane Bunting. Highams Chase, Goldhhanger, Maldon, Essex. CM9 8AL. Nigel Patrick Bunting. 	 Seafield, Goldhanger, Maldon, Essex. Definitive Map Sheet: TL90NW. Grid reference:- 590620, 208669. 	To admit to public footpaths only.	Goldhanger.	00/00/00	The document is undated. Title Number EX666423. Deposited simultaneously with the Statutory Declaration	link

Statement da 14/08/06 and plan.	ted
Statutory Declaration d 14/08/06. No plan deposited.	ated
Statement da 14/08/06 and plan.	ted
Statutory Declaration d 14/08/06. No plan deposited.	ated
Statement (undated) and plan.	ł

Page 160 of 308

			Longwick Farm, Joyce`s chase (<i>sic</i>), Goldhanger, Maldon, Essex, CM9 8AQ. 2. As above.					dated 27/07/06.	
C/PW 359	509	09/08/06	1. Patricia Mary Kane (<i>sic</i>) Bunting. 1 Highams Chase, Goldhhanger, Maldon, Essex. CM9 8AL. Nigel Patrick Bunting. Longwick Farm, Joyce's Chase, Goldhanger, Maldon, Essex, CM9 8AQ. 2. As above.	 Seafield, Goldhanger, Maldon, Essex. Definitive Map Sheet: TL90NW. Grid reference:- 590620, 208669. 	To confirm the simultaneous deposit of a statement and plan herewith; to admit to no additional public rights of way since.	Goldhanger.	00/00/00	Title Number EX666423. Deposited simultaneously with the undated Statement, discrete number 510.	link
C/PW 360	511	23/10/06	1. David Lumsden Colthorpe. 2A The Mount, Tollesbury, Maldon, Essex, CM9 8QP. Simon Henry Cooke. Deers, Clavering, Saffron Walden, Essex, CB11 4PX. David Drummond Alexander. 81 Coleraine Road, Blackheath, London, SE3 7EF. 2. As above.	1. The Martlets Estate Trust. 2. Definitive Map Sheets: TL73SE, TL82NW, TL83SW, Grid references:- 579949, 230647; 580724, 230197; 580466, 229263; 583177, 232355.	To admit to public footpaths, public bridleways and public byways only.	Greenstead Green and Halstead Rural; Halstead.	00/00/00	Appropriate parishes not stated. The landholding comprises four parcels.	link

Statutory Declaration da 27/07/06 and plan.	
Statement da 03/09/06 and plans, one title "Martlets Esta Trust Footpat and one titled "Martlets Esta Trust - Stoneylands Farm Footpat Plan" .	two ed ite hs" ite

Page 161 of 308

C/PW 360	512	01/05/08	 David Lumsden Colthorpe, Simon Henry Cooke, David Drummond Alexander, The Trustees of The Martlets Estate. Address not stated. As above. 	1. The Martlets Estate. 2. Definitive Map Sheets: TL73SE, TL82NW, TL83SW, Grid references:- 579949, 230647; 580724, 230197; 580466, 229263.	To confirm the deposit of a statement and plan on 23/10/06; to admit to no additional public rights of way since.	Greenstead Green and Halstead Rural; Halstead.	00/00/00	Appropriate parishes not stated. The landholding comprises three parcels.	link
C/PW 361	513	Unknown.	 Dennis Charles Warren. Bentalls Farm, Sudbury Road, Halstead, Essex, CO9 2RR. Molly Byford Warren. Address as above. Richard Dennis Warren. 26 Bois Hall Gardens, Halstead, Essex, CO9 2HY. Charles William Warren. 21 Sunmead Road, Sunbury on Thames, Middlesex, TW16 6PF. 2. As above. 	1. Bentalls Farm. 2. Definitive Map Sheets: TL82NW, TL83SW. Grid references:- 582911, 230663; 582788, 229921; 582588, 234350.	To admit to public footpaths only.	Greenstead Green and Halstead Rural; Halstead; Little Maplestead.	00/00/00	Appropriate parishes not stated. The landholding comprises three parcels.	link
C/PW 361	514	23/11/09	1. Dennis Charles Warren. Bentalls Farm, Sudbury Road, Halstead, Essex, CO9 2RR. Molly Byford Warren. Address as above. Richard Dennis Warren. 26 Bois Hall Gardens, Halstead, Essex, CO9 2HY. 2. As above.	1. Bentalls Farm. 2. Definitive Map Sheet: TL83SW. Grid references:- 582396, 232985; 582382, 232662; 581989, 232143.	To admit to public footpaths only.	Greenstead Green and Halstead Rural; Halstead; Little Maplestead.	00/00/00	Appropriate parishes not stated. The landholding comprises three parcels.	link

Statutory Declaration da 10/04/08 and plan titled "Martlets Esta Trust Footpat	ate
Statement da 16/07/06 and plans.	
Statement da 17/11/09 and plan.	ted

Page 162 of 308

C/PW 361	515	23/11/09	 1.Richard Warren. Address not stated. 2. As above. 	1. Bentalls Farm. 2. Definitive Map Sheet: TL83SW. Grid references:- 582396, 232985; 582382, 232662; 581989, 232143.	To confirm the deposit of a statement and plans on 16/07/06 along with a second Statement dated 17/11/09; to admit to no additional public rights of way since.	Greenstead Green and Halstead Rural; Halstead; Little Maplestead.	00/00/00	Appropriate parishes not stated. The accompanying plans serve both Statement and Statutory Declaration. Accompanied by an unattached plan with the legend "D.C Warren Farm Partnership - Footpaths".	link
C/PW 362	516	Unknown.	 S. D. Walker for Gestingthorpe Farming Co. Ltd. Full name not stated. The Old Post Office, Radwinter, Essex, CB10 2SW. As above. 	 Part Jenkinghogs Farm. Definitive Map Sheet: TL63NW. Grid references:- 560751, 236149 561815, 235988. 	To admit to public footpaths only.	Hempstead; Radwinter.	00/00/00	One appropriate parish - Hempstead - not stated. The landholding comprises two parcels. The accompanying plan serves both Statement and Statutory Declaration.	link
C/PW 362	517	Unknown.	 S. D. Walker for Gestingthorpe Farming Co. Ltd. Full name not stated. Address not stated. As above. 	1. Land at Radwinter. 2. Definitive Map Sheet: TL63NW. Grid references:- 560751, 236149 561815, 235988.	To confirm the deposit of a statement and plan on 16/09/06; to admit to no additional public rights of way since, other than those marked on the plan accompanying this declaration.	Hempstead; Radwinter.	00/00/00	One appropriate parish - Hempstead - not stated. The landholding comprises two parcels. The accompanying plan serves both Statement and Statutory Declaration.	link

Statutory Declaration d 18/11/09 and plans.	
Statement da 16/09/06 and plan.	ted
Statutory Declaration d 16/09/06 and plan.	

Page 163 of 308

C/PW 363	518	Unknown.	1. David Lumsden Colthorpe. 2A The Mount, Tollesbury, Maldon, Essex, CM9 8QP. Simon Henry Cooke. Deers, Clavering, Saffron Walden, Essex, CB11 4PX. David Drummond Alexander. 81 Coleraine Road, Blackheath, London, SE3 7EF. 2. As above.	1. Vaizey Northern Estate Trust. 2. Definitive Map Sheet: TL83SW. Grid references:- 582623, 232075; 583316, 232432; 582943, 231893; 582107, 231890; 582820, 231291; 581929, 231497; 581678, 231175.	To admit to public footpaths, public bridleways and public byways only.	Halstead; Little Maplestead; Pebmarsh.	00/00/00	Appropriate parishes not stated. No byways or bridleways are shown within the landholding on the accompanying plan although referred to in the document. The landholding comprises seven parcels.	link
C/PW 363	519	01/05/08	1. David Lumsden Colthorpe, 2A The Mount, Tollesbury, Maldon, Essex, CM9 8QP, Simon Henry Cooke, Deers, Clavering, Saffron Walden, Essex, CB11 4PX, David Drummond Alexander, 81 Coleraine Road, Blackheath, London, SE3 7EF, the Trustees of The Vaizey Northern Estate. 2. As above.	1. The Vaizey Northern Estate. 2. Definitive Map Sheet: TL83SW. Grid references:- 582623, 232075; 583316, 232432; 582943, 231893; 582107, 231890; 582820, 231291; 581929, 231497; 581678, 231175.	To confirm the deposit of a statement and plan on 23/10/06; to admit to no additional public rights of way since.	Halstead; Little Maplestead; Pebmarsh.	00/00/00	Appropriate parishes not stated. No bridleways are shown within the landholding on the accompanying plan although referred to in the document. The Statutory Declaration omits to mention byways and is therefore at variance with the corresponding Statement which does. The landholding comprises seven parcels.	link

Statement da 03/09/06 and plan titled "Vaizey North Estate Trust Footpaths".	
Statutory Declaration d 10/04/08 and plan titled "Vaizey North Estate Trust Footpaths".	

Page 164 of 308

C/PW 364	520	Unknown.	 D. M.G. Lewis. Full name not stated. Old Hall Farm, Lt. Horkesley, Colchester, CO6 4DL. As above. 	1. Hall Farm. 2. Definitive Map Sheet: TL93SE. Grid references:- 595771, 232695; 595786, 231374; 596107, 230923.	To admit to public footpaths only.	Great Horkesley; Little Horkesley.	00/00/00	Appropriate parishes not stated. The landholding comprises three parcels.	link
C/PW 365	521	Unknown.	1. Graham Neville Leeks, 37 Pilcox Lane, Tendring, Clacton, Essex and William Edward Offord, 21 Frinton Road, Kirby Cross, Frinton, Essex, the Trustees of the Tendring Hundred and District Wildfowlers Association. 2. As above.	1. Land at Beaumont- Cum-Moze. 2. Definitive Map Sheets: TM12SE, TM22SW. Grid reference:- 619962, 224520.	To admit to no public rights of way over the land.	Beaumont-cum- Moze.	00/00/00	Referred to as "Land near coastal marshes" in the Register maintained by Essex Legal Services.	link
C/PW 365	522	Unknown.	 Graham Neville Leeks, 37 Pilcox Lane, Tendring, Clacton, Essex and William Edward Offord, 21 Frinton Road, Kirby Cross, Frinton, Essex, the Trustees of the Tendring Hundred and District Wildfowlers Association. As above. 	1. Land at Hamford Water, Landemeer Creek. 2. Definitive Map Sheets: TM12SE, TM22NW, SW. Grid references:- 620409, 225117; 620476, 225011; 620495, 224965; 620912, 224810; 620975, 224816; 620928,224778; 620355, 224733; 620459, 224703; 620542, 224622; 620774, 224796; 620789, 224767; 620829, 224781; 620792, 224753; 620798, 224743; 620269, 224488; 620269, 224488; 620569, 224095; 619600, 223962; 620413, 223724; 620409, 223572; 620546,223778.	To admit to no public rights of way over the land.	Beaumont-cum- Moze; Thorpe-le-Soken.	00/00/00	Appropriate parish not stated. Title Number EX569383. The landholding comprises twenty one parcels.	link

Statement da 11/10/06 and plan.	ted
Statement da 12/11/06 and plan.	
Statement da 12/11/06 and plan.	ted

Page 165 of 308

C/PW 365	523	Unknown.	1.Graham Neville Leeks, 37 Pilcox Lane, Clacton-on-Sea, Essex, CO16 0DP and William Edward Offord, 21 Frinton Road, Kirby Cross, Frinton-on-Sea, Essex CO13 0LD, the Trustees of the Tendring Hundred and District Wildfowlers Association. 2. As above.	 The Land at Moze Farm. Definitive Map Sheets: TM22NW, SW. Grid reference:- 620481, 224843. 	To admit to no public rights of way over the land.	Beaumont-cum- Moze.	00/00/00	Title Number EX740212. Appropriate parish not stated.	link
C/PW 365	524	Unknown.	 Graham Neville Leeks, 37 Pilcox Lane, Tendring, Clacton, Essex and William Edward Offord, 21 Frinton Road, Kirby Cross, Frinton, Essex, the Trustees of the Tendring Hundred and District Wildfowlers Association. As above. 	 The Island, Beaumont, Moze Creek, Clacton -on- Sea. Definitive Map Sheet: TM22SW. Grid reference:- 620950, 224628. 	To admit to no public rights of way over the land.	Beaumont-cum- Moze.	00/00/00	Appropriate parish not stated. None of the landholding lies in Clacton-on- Sea.	link
C/PW 365	525	Unknown.	1. Graham Neville Leeks and William Edward Offord, the Trustees of the Tendring Hundred and District Wildfowlers Association. Addresses not stated. 2. As above.	 Land at Beaumont- cum-Moze. Definitive Map Sheets: TM12SE, TM22SW. Grid reference:- 619962, 224520. 	To confirm the deposit of a statement and plan on 13/11/06; to admit to no additional public rights of way since.	Beaumont-cum- Moze.	00/00/00	Referred to as "Land near coastal marshes" in the Register maintained by Essex Legal Services.	link
C/PW 365	526	Unknown.	1. Graham Neville Leeks and William Edward Offord, the Trustees of the Tendring Hundred and District Wildfowlers Association. Addresses not stated. 2. As above.	1. Land at Hamford Water, Landemeer Creek. 2. Definitive Map Sheets: TM12SE, TM22NW, SW. Grid references:- 620409, 225117; 620476, 225011; 620495, 224965; 620912, 224810;	To confirm the deposit of a statement and plan on 13/11/06; to admit to no additional public rights of way since.	Beaumont-cum- Moze; Thorpe-le-Soken.	00/00/00	Appropriate parishes not stated. Title Number EX569383. The landholding comprises twenty one parcels.	link

Statement da 12/11/06 and plan.	ted
Statement da 12/11/06 and plan.	ted
Statutory Declaration d 14/11/06 and plan.	ated
Statutory Declaration d 14/11/06 and plan.	ated

Page 166 of 308

				620975, 224816; 620928,224778; 620355, 224733; 620459, 224703; 620542, 224622; 620774, 224796; 620789, 224767; 620829, 224781; 620792, 224753; 620798, 224743; 620880, 224738; 620269, 224488; 620569, 224095; 619600, 223962; 620413, 223724; 620409, 223572; 620546,223778.					
C/PW 365	527	Unknown.	 Graham Neville Leeks and William Edward Offord, the Trustees of the Tendring Hundred and District Wildfowlers Association. Addresses not stated. As above. 	 The Island, Beaumont, Moze Creek, Clacton -on- Sea. Definitive Map Sheet: TM22SW. Grid reference:- 620950, 224628. 	To confirm the deposit of a statement and plan on 13/11/06; to admit to no additional public rights of way since.	Beaumont-cum- Moze.	00/00/00	Appropriate parish not stated. None of the landholding lies in Clacton-on- Sea. Title Number EX739547.	link
C/PW 365	528	Unknown.	 Graham Neville Leeks and William Edward Offord, the Trustees of the Tendring Hundred and District Wildfowlers Association. Addresses not stated. As above. 	 The Land at Moze Farm. Definitive Map Sheets: TM22NW, SW. Grid reference:- 620481, 224843. 	To confirm the deposit of a statement and plan on 13/11/06; to admit to no additional public rights of way since.	Beaumont-cum- Moze.	00/00/00	Appropriate parish not stated. Title Number EX740212.	link
C/PW 366	529	03/11/06	1. Nigel de Horne Vaizey. Abels, Norwich Road, Bungay, Suffolk, NR35 2JZ. Georgina Cynthia Alexander. 81 Coleraine Road, Blackheath, London, SE3 7EF. Anne Gillian de Horne Cooke. Deers,	 Nigel Vaizey and Co Owners Estate Trust. Definitive Map Sheet: TL83SW. Grid reference:- 582274, 231327. 	To admit to public footpaths, public bridleways and public byways only.	Halstead.	00/00/00	Appropriate parish not stated. No byways or bridleways are shown within the landholding on the accompanying plan although referred to in the document. Referred to as "Land north and east of Churchill Avenue" in the	Link

Statutory Declaration d 14/11/06 and plan.	ated
Statutory Declaration d 14/11/06 and plan.	ated
Statement da 02/11/06 and plan titled "Ni Vaizey & Co Owners Estat Trust - Footpa Plan".	gel :e

Page 167 of 308

			Clavering, Saffron Walden, Essex, CB11 4PX. Carola Baring Waller, 34 Queens Road, Ashley Down, Bristol, BS7 9JY. 2. Nigel Vaizey and Co Owners Estate Trust. Address not stated.					Register maintained by Essex Legal Services.	
C/PW 366	530	27/06/08	 Georgina Cynthia Alexander. Anne Gillian de Horne Cooke. Carola Baring Waller. Addresses not stated. The Nigel Vaizey & Co Owners Estate. Address not stated. 	1. Nigel Vaizey & Co Owners (<i>sic</i>). 2. Definitive Map Sheet: TL83SW. Grid reference:- 582274, 231327.	To confirm the deposit of a statement and plan on 23/10/06; to admit to no additional public rights of way since the statement dated 23/10/06.	Halstead.	00/00/00	Appropriate parish not stated. The Statutory Declaration does not mention byways. The corresponding Statement is dated 02/11/06. Referred to as "Land north and east of Churchill Avenue" in the Register maintained by Essex Legal Services.	link
C/PW 367	531	Unknown.	 Philip Hawkes, Hawkes and Co. Cowlands Farm, Stebbing, Dunmow, CM6 3TA. Hawkes and Co. Address as above. 	1. Cowlands Farm. 2. Definitive Map Sheet: TL62SE. Grid references:- 567088, 223905; 566775, 223063; 567488, 223456; 568045, 223131; 568558, 222942; 566694, 222444; 567502, 222590; 567802, 222670; 567802, 222670; 567200, 221962; 568375, 222292; 566235, 221364; 566913, 221236; 568166, 221509.	To admit that the ways shown by thick black peck and numbered lines on the associated map have been dedicated as highways over the said land.	Felsted; Little Dunmow; Stebbing.	00/00/00	Two appropriate parishes - Felsted and Little Dunmow - not stated. The document states that the land lies in the District of Dunmow. The accompanying plan serves both Statement and Statutory Declaration. The landholding comprises fourteen parcels.	link

Statutory Declaration d 13/06/08 and plan titled "Nig Vaizey & Co Owners Estat Trust - Footpa Plan".	gel œ
Statement da 30/01/07 and plan.	ted

Page 168 of 308

				[1	
C/PW 367	532	Unknown.	1. Philip Hawkes, Hawkes and Co. Cowlands Farm, Stebbing, Dunmow, Essex, CM6 3TA. 2. Hawkes and Co. Address as above.	1. Cowlands Farm. 2. Definitive Map Sheet: TL62SE. Grid references:- 567088, 223905; 566775, 223063; 567488, 223456; 568045, 223131; 568558, 222942; 566694, 222444; 567502, 222590; 567802, 222590; 567802, 222670; 567995, 222717; 567200, 221962; 568375, 222292; 566235, 221364; 566913, 221236; 568166, 221509.	To confirm the deposit of a statement and plan on 30/01/07; to admit to no additional public rights of way since the statement dated 30/01/07.	Felsted; Little Dunmow; Stebbing.	00/00/00	Two appropriate parishes - Felsted and Little Dunmow - not stated. The accompanying plan serves both Statement and Statutory Declaration. The landholding comprises fourteen parcels.	link
<mark>C/PW 367</mark>	<mark>533</mark>							Now catalogued under C/PW 393.	
C/PW 367	800	09/03/12	1. Philip Hawkes, Hawkes & Co. Greenfields, Felsted, Dunmow, Essex, CM6 3TW. 2. Hawkes & Co. Address as above.	1. Cowlands Farm. 2. Definitive Map Sheet: TL62SE. Grid references:- 567088, 223905; 566775, 223063; 567488, 223456; 568045, 223131; 568558, 222942; 566694, 222444; 567502, 222590; 567802, 222670; 567802, 222670; 567995, 222717; 567200, 221962; 568375, 222292; 566235, 221364; 566913, 221236; 568166, 221509.	To admit that the ways shown by thick black peck and numbered lines on the associated map have been dedicated as highways over the said land.	Felsted; Little Dunmow; Stebbing.	00/00/00	Appropriate parishes not stated. The document states that the land lies in the District of Dunmow. The accompanying plan serves both Statement and Statutory Declaration. The landholding comprises fourteen parcels.	link

Statutory Declaration d 30/01/07.	ated
Statement da 09/03/12 and plan marked "MAP A".	ted

Page 169 of 308

C/PW 367	801	09/03/12	 Philip Hawkes, Hawkes & Co. Greenfields, Felsted, Dunmow, Essex, CM6 3TW. Hawkes & Co. Address as above. 	1. Cowlands Farm. 2. Definitive Map Sheet: TL62SE. Grid references:- 567088, 223905; 566775, 223063; 567488, 223456; 568045, 223131; 568558, 222942; 566694, 222444; 567502, 222590; 567802, 222590; 567802, 222670; 567995, 222717; 567200, 221962; 568375, 222292; 566235, 221364; 566913, 221236; 568166, 221509.	To confirm the deposit of a statement and plan on 09/03/12; to admit to no additional public rights of way since the statement dated 09/03/12.	Felsted; Little Dunmow; Stebbing.	00/00/00	Appropriate parishes not stated. The accompanying plan serves both Statement and Statutory Declaration. The landholding comprises fourteen parcels.	link
C/PW 368	534	Unknown.	1. Edward Alister Childs. Dunmow House, 9 The Downs, Great Dunmow, Essex, CM6 1DT; Paul Richard Short. 3 Warners Mill, Silks Way, Braintree, Essex, CM7 3GB. 2. J. E. Tabor Will Trust. Address not stated.	1. Parkhall Wood and Bovingdon Hall Farm. 2. Definitive Map Sheets: TL72NW, NE. Grid references:- 575914, 228904; 575015, 227637; 574452, 226676; 576191, 226574.	To admit to public footpaths only.	Braintree and Bocking; Gosfield.	00/00/00	The document states that the land lies in the parish of Bocking. The landholding comprises four parcels.	link

Statutory Declaration dated 09/03/12.
Statement dated
16/01/07 and 3 plans, marked Plan 4 Parkhall Wood, Plan 1(a)
Bovingdon Hall Farm, and Plan 1(b) Bovingdon
Hall Farm respectively.

Page 170 of 308

C/PW 368	535	Unknown.	 Edward Alister Childs. Paul Richard Short. Addresses not stated. J. E. Tabor Will Trust. Address not stated. 	1. Parkhall Wood and Bovingdon Hall Farm. 2. Definitive Map Sheets: TL72NW, NE. Grid references:- 575914, 228904; 575015, 227637; 574452, 226676; 576191, 226574.	To confirm the deposit of a statement and plans admitting to no public rights of way over the land; to admit to no additional public rights of way since.	Braintree and Bocking; Gosfield.	00/00/00	The document states that the land lies in Bocking. Plans 1(a) and 1(b) show public rights of way over the land. The landholding comprises four parcels.	link
C/PW 369	536	23/05/07	1. Alice Poole. 6 Woodstock Road, Bedford Park, London, W4 1UE. Anneila Goodley. The Limes, Crow Hall Lane, Eastgate, Cawston, Norwich, NR10 4TA. Ranulph Poole. 8f St Aubyns Road, Upper Norwood, London, SE19 3AD. Eleanor Clarke. 33 Redgrave Road, Putney, London, SW15 1PX. 2. As above.	1. Dale Hall, Lawford, Manningtree, Essex. 2. Definitive Map Sheet: TM03SE. Grid reference:- 609684, 231389.	To admit to public footpaths only.	Lawford.	00/00/00	The document states that the land lies in the parishes of Lawford and Manningtree. None of the landholding lies in Manningtree.	link
C/PW 369	537	28/03/08	1. Alice Poole. 6 Woodstock Road, Bedford Park, London, W4 1UE. Anneila Goodley. The Limes, Crow Hall Lane, Eastgate, Cawston, Norwich, NR10 4T. Ranulph Poole.	 Dale Hall, Lawford, Manningtree. Definitive Map Sheet: TM03SE. Grid reference:- 609684, 231389. 	To confirm the deposit of a statement and plan on 08/06/07;	Lawford.	00/00/00		link

	Statutory Declaration da 16/01/07 and plans, marked Plan 4 Parkha Wood, Plan 1 Bovingdon Ha Farm, and Pla 1(b) Bovingdo Hall Farm respectively.	3 all (a) all on
	Statement da 17/05/07 and plan.	ted
1	Statutory Declaration d 17/03/08 and plan.	ated

Page 171 of 308

			8f St Aubyns Road, Upper Norwood, London, SE19 3AD. Eleanor Clarke. 33 Redgrave Road, Putney, London, SW15 1PX. 2. As above.						
C/PW 370	538	Unknown.	 Clare Harrison. Weyside Cottage, Red Lion Lane, Farnham, Surrey, GU9 7QR. Matthew Garwood. Club Cottages, Passfield Rd, Passfield, Liphook, Hants, GU30 7RU. Kate Frost. Woodruff Cottage, Crondall Lane, Dippenhall, Farnham, Surrey, GU10 5DL. As above. 	 Newbridge Road Tiptree. Definitive Map Sheet: TL91NW. Grid reference:- 591236, 216347. 	To admit to no public rights of way over the land.	Tiptree.	00/00/00	One plan serves both Statement and Statutory Declaration.	link
C/PW 370	539	Unknown.	 Clare Harrison. Kate Frost. Matthew Garwood. Addresses not stated. As above. 	 Newbridge Road Tiptree. Definitive Map Sheet: TL91NW. Grid reference:- 591236, 216347. 	To confirm the deposit of a statement and plan on 23/02/07; to admit to no additional public rights of way since.	Tiptree.	00/00/00	One plan serves both Statement and Statutory Declaration.	link

Statement da 23/02/07 and plan.	ted
Statutory Declaration d 23/02/07 and plan.	ated

Page 172 of 308

C/PW 371	540	02/08/07	 Hans Peter Egeskov. Else Marie Egeskov. Brook Hall, Foxearth, Sudbury, Suffolk, CO10 7HP. As above. 	Land at the Brook Hall Estate, Foxearth, Sudbury, Suffolk. 2. Definitive Map Sheets: TL84NW, SW, SE. Grid references:- 582851, 244899; 582663, 244211; 582994, 244245, 583428, 244205; 584573, 243768; 585467, 243819; 585608, 243384; 585720, 243253; 583701, 242754; 584341, 242600, 585141, 242680; 586079, 242677.	To admit to public footpaths and public bridleways only.	Belchamp Walter; Borley; Foxearth; Pentlow. Part also lies in Suffolk.	00/00/00	Three appropriate parishes - Belchamp Walter, Borley and Pentlow - not stated. The landholding comprises twelve parcels.	link
C/PW 371	541	05/09/07	 Hans Peter Egeskov. Else Marie Egeskov. Brook Hall, Foxearth, Sudbury, Suffolk, CO10 7HP. As above. 	1. Land at the Brook Hall Estate, Foxearth, Sudbury, Suffolk. 2. Definitive Map Sheets: TL84NW, SW, SE. Grid references:- 582851, 244899; 582663, 244211; 582994, 244245, 583428, 244205; 583428, 244205; 583428, 244205; 584573, 243768; 585467, 243819; 585608, 243384; 585720, 243253; 583701, 242754; 584341, 242680; 586079, 242677.	To confirm the deposit of a statement and three plans on 26/07/07; to admit to no additional highways since.	Belchamp Walter; Borley; Foxearth; Pentlow. Part also lies in Suffolk.	00/00/00	Three appropriate parishes - Belchamp Walter, Borley and Pentlow - not stated. The landholding comprises twelve parcels.	link

Statement da 26/07/07 and three plans.	ted	
Statutory Declaration d 28/08/07 and three plans.	ated	

Page 173 of 308

C/PW 372	543	Unknown.	1. C. R. Heath. Full name not stated. Viners Farm, Newbridge Road, Tiptree, Essex, CO5 0HZ. 2. As above.	 Viners Farm, Tiptree, Essex. Definitive Map Sheet: TL91NW. Grid reference:- 590867, 216953. 	To admit to public footpaths only.	Layer Marney; Tiptree.	00/00/00	One appropriate parish - Layer Marney - not stated.	link	
C/PW 372	542	19/07/07.	1. Christopher Robin Heath. Viners Farm, Newbridge Road, Tiptree, Essex, CO5 0HZ. 2. As above.	1. Viners Farm, Tiptree, Essex. 2. Definitive Map Sheet: TL91NW. Grid reference:- 590867, 216953.	To confirm the deposit of a statement and plan on 06/06/07; to admit to no additional public rights of way since.	Layer Marney; Tiptree.	00/00/00	One appropriate parish - Layer Marney - not stated.	link	
C/PW 373	544	Unknown.	1. John Howard William Theobold. Tabrums Farm, Battlesbridge, Essex, SS11 7QX. 2. As above.	 Field Number 6446, OS Map Sheet TQ7997, Tabrums Farm, Battlesbridge, SS11 7QX. Definitive Map Sheet: TQ79NE. Grid reference:- 579610, 197400. 	To admit to public footpaths only.	Rettendon.	00/00/00		link	i C F
C/PW 373	545	22/04/08	1. John Howard William Theobold. Tabrums Farm, Battlesbridge, Essex, SS11 7QX. 2. As above.	1. Field Number 6446, OS Map Sheet TQ7997, Tabrums Farm, Battlesbridge, SS11 7QX. 2. Definitive Map Sheet: TQ79NE. Grid reference:- 579610, 197400.	To confirm the deposit of a statement and plans on 04/07/07; to admit to no additional public rights of way since.	Rettendon.	00/00/00	Appropriate parish not stated. <u>Although dated</u> <u>24/08/07, not</u> <u>sent to ECC at</u> that time. Prettys certified this to be a true copy of the original on 21/04/08. <u>Not deposited</u> with sent to ECC at the time of declaration. Although dated 24/08/07, not sent to ECC at	link You are advised to record each duly made application in the relevant register (paper and website versions) as soon as practicable after receipt of it.	

Statement dated 24/05/07 and plan.
Statutory Declaration dated 12/07/07 and plan.
Statement dated 04/07/07 and two plans.
Statutory Declaration dated 24/08/07 and two plans marked "JHWT1".

Page 174 of 308

								that /the time;		
C/PW 374	546	Unknown.	 S. W. Grantham. T. H. Grantham. Full names not stated. St Clere`s Hall Farm. St Clere`s Hall Lane. St. Osyth. Essex, CO16 8RX. As above. 	 St Clere`s Hall Farm. Definitive Map Sheets: TM11NW, SW. Grid reference:- 612752, 214968. 	To admit to no public rights of way over the land.	St. Osyth.	00/00/00			Si 18 pl
C/PW 374	547	25/07/07	 Mr T. H. Grantham. Mrs S. W. Grantham. Full names not stated. Address not stated. As above. 	 St. Clere`s Hall Farm St. Clere`s Hall Lane St. Osyth Essex CO16 8RX. Definitive Map Sheets: TM11NW, SW. Grid reference:- 612752, 214968. 	To confirm the deposit of a statement and plan on 18/07/07; to admit to no additional public rights of way since, other than those marked on the plan accompanying this declaration.	St. Osyth.`	00/00/00		link	Si D 20 pl
C/PW 375	548	15/08/07	 Anil Bungar, Director for and on behalf of Countryside Properties (UK) Ltd. Address not stated. Countryside Properties (UK) Ltd. Address not stated. 	 The land edged brown on the attached plan. Definitive Map Sheets: TL70NW, TL71SW, SE. Grid references:- 574030, 210420; 573140, 209940. 	To admit to public footpaths, public bridleways and public byways only.	Boreham; Broomfield; Springfield.	00/00/00	Appropriate parishes not stated. The landholding comprises two parcels.	link	S 0) pl

Statement da 18/07/07 and plan.	ted
Statutory Declaration d 20/07/07 and plan.	ated
Statement da 02/08/07 and plan.	ted

Page 175 of 308

C/PW 375	549	Unknown.	1. Anil Bungar, Director of Countryside Properties (UK) Ltd. Countryside House, The Drive, Brentwood, Essex, CM13 3AT. 2. Countryside Properties (UK) Ltd.	1. Land at Boreham. 2. Definitive Map Sheets: TL70NW, TL71SW, SE. Grid references:- 574030, 210420; 573140, 209940.	To confirm the deposit of a statement and plan on 02/08/07; to admit to no additional public rights of way since 02/08/07.	Boreham; Broomfield; Springfield.	00/00/00	Appropriate parishes not stated. The landholding comprises two parcels.	link
C/PW 376	550	<u>Unknown.</u>	1. <u>Geoffrey Robins.</u> <u>East Lodge,</u> <u>The Green,</u> <u>Mistley,</u> <u>Manningtree,</u> <u>Essex,</u> <u>CO11 1EU.</u> <u>2. As above.</u>	1. <u>East Lodge, The</u> <u>Green, Mistley,</u> <u>Manningtree, Essex,</u> <u>CO11 1EU.</u> <u>2. Definitive Map</u> <u>Sheet: TL13SW.</u> <u>Grid reference:-</u> <u>611610, 231770.</u>	To admit to public footpaths only.	Mistley.	00/00/00		link
C/PW 376	551	Unknown.	<u>1. Geoffrey Robins.</u> <u>East Lodge,</u> <u>The Green,</u> <u>Mistley,</u> <u>Manningtree,</u> <u>Essex,</u> <u>CO11 1EU.</u> <u>2. As above.</u> 1.	1. <u>East Lodge, The</u> <u>Green, Mistley,</u> <u>Manningtree, Essex,</u> <u>CO11 1EU.</u> <u>2. Definitive Map</u> <u>Sheet: TL13SW.</u> <u>Grid reference:-</u> <u>611610, 231770.</u>	To confirm the deposit of a statement and plan on 03/09/07; to admit to no additional public rights of way since, other than those marked on the plan accompanying this declaration.	Mistley.	00/00/00		link
C/PW 377	<u>552</u>	<u>17/10/07</u>	1. An unidentified person, Secretary, Chelmsford Diocesan Glebe Committee. Name not stated. Address not stated. 2. Chelmsford Diocesan Glebe Committee. Address not stated.	1. <u>A right of way</u> <u>beginning at the point</u> <u>marked X and ending</u> <u>at point Y for the use</u> <u>of members of</u> <u>Springfield Allotment</u> <u>Association.</u> <u>2. Definitive Map</u> <u>Sheet: TL70NW.</u> <u>Grid references:- `X` 571948, 207483;</u>	To deny that the right of way described in the statement and shown on the attached plan has been dedicated as highway.	<u>Springfield.</u>	00/00/00	Appropriate parish not stated. The person making the declaration has not stated their name and their signature is find the stated the name and the stated the stated the states not states the states the states the states the states not states the states	link

Statutory Declaration da 19/10/07 and plan.	
Statement dat <u>22</u> 13/08 and plan.	ed
Statutory Declaration da 2 <u>05/1</u> 07/07 ar plan.	ated nd
Statement dat 11/10/07 and plan.	<u>ed</u>

Page 176 of 308

				<u>`Y` 571877, 207713.</u>				<u>plan is titled</u> <u>"Springfield</u> <u>Glebe".</u>		
C/PW 378	553	23/10/07	1. William Henry Wheaton. Anne Margaret Wheaton. Great Slamseys Farm, Blackley Lane, Great Notley, Braintree, Essex, CM77 7QW. 2. As above.	1. Frenches Farm, Frenches Green, Felsted, Essex. 2. Definitive Map <u>Sheet: TL7</u> 2SW. <u>Grid referenc</u> e:- 570750, 221337.	To admit to public footpaths and public bridleways only.	Felsted; Rayne.	00/00/00	One appropriate parish - Rayne - not stated.	<u>link</u>	
C/PW 378	554	23/10/07	1. William Henry Wheaton. Anne Margaret Wheaton. Great Slamseys Farm, Blackley Lane, Great Notley, Braintree, Essex, CM77 7QW. 2. As above.	1. Frenches Farm, Frenches Green, Felsted, Essex. <u>2. Definitive Map</u> <u>Sheet: TL7</u> 2S <u>W.</u> <u>Grid referenc</u> e:- 570750, 221337.	To confirm the deposit of a statement and plan on 23/10/07; to admit to no additional public rights of way since the statement dated 08/07/07.	Felsted; Rayne.	00/00/00	One appropriate parish - Rayne - not stated.	<u>link</u>	[[2 [2 [2 [2 [2] 2 [2] 2 [2] 2]
C/PW 379	555	23/10/07	1. William Henry Wheaton. Anne Margaret Wheaton. Great Slamseys Farm, Blackley Lane, Great Notley, Braintree, Essex, CM77 7QW. 2. As above.	1. Land fronting Clay Lane, Little Dunmow, Essex. 2. Definitive Map <u>Sheet: TL</u> 62SE. <u>Grid reference:-</u> 566151, 222345; 566190, 221902.	To admit to public bridleways only.	Little Dunmow.	00/00/00	The landholding comprises two parcels.	<u>Link</u>	۲ ((۲ (۲ (۲ (۲) (۲) (۲) (7) (7) (7) (7) (7) (7) (7) (7

Statement dat 08/07/07 and plan labelled STATEMENT and "WHW6".	.11
Statutory Declaration da 26/10/07 and plan marked "WHW6" and labelled "DECLARATI and "WHW6".	
Statement dat 08/07/07 and plans, one title "BLATCHES FARM LITTLE DUNMOW, ESSEX" and o labelled "STATEMEN" and "WHW5".	two ed E one F"

Page 177 of 308

C/PW 379	556	Unknown.	1. William Henry Wheaton. Anne Margaret Wheaton. Great Slamseys Farm, Blackley Lane, Great Notley, Braintree, Essex, CM77 7QW. <u>2. As above.</u>	1. Land fronting Clay Lane, Little Dunmow, Essex. 2. Definitive Map Sheet: TL62SE. Grid reference:- 566151, 222345; 566190, 221902.	To confirm the deposit of a statement and plans on 23/10/07; to admit to no additional public rights of way since the statement dated 08/07/07.	Little Dunmow.	00/00/00	The landholding comprises two parcels.	<u>link</u>	5 [2 [2 [2 [2 [2 [2 [2] 2 [2] 2 [2] 2 [2] 2 [2] 2 [2] 2]
C/PW 380	557	23/10/07	1. William Henry Wheaton, Director of P. H. Wheaton & Co (Farms) Limited. Great Slamseys Farm, Blackley Lane, Great Notley, Braintree, Essex, CM77 7QW. 2. P. H. Wheaton & Co (Farms) Limited. 2.Address as above.	1. Land fronting the B1256 at Little Dunmow Essex. 2. Definitive Map <u>Sheets: TL</u> 62SW, SE. <u>Grid reference:-</u> 565029, 222025.	To admit to public footpaths only.	Great Dunmow; Little Dunmow.	00/00/00	One appropriate parish - Great Dunmow - not stated.	<u>link</u>	
C/PW 380	558	Unknown.	1. William Henry Wheaton, as Director of P. H. Wheaton & Co (Farms) Limited. Great Slamseys Farm, Blackley Lane, Great Notley, Braintree, Essex, CM77 7QW. <u>2.</u> P. H. Wheaton & Co (Farms) Limited. Address as above.	1. Land fronting the B1256 at Little Dunmow. <u>2. Definitive Map</u> <u>Sheets: TL</u> 62SW, SE <u>.</u> <u>Grid referenc</u> e:- 565029, 222025.	To confirm the deposit of a statement and plan on 23/10/07; to admit to no additional public rights of way since the statement dated 08/07/07.	Great Dunmow; Little Dunmow.	00/00/00	One appropriate parish - Great Dunmow - not stated.	<u>link</u>	

Statutory Declaration d 26/10/07 and plans, one titl "BLATCHES FARM LITTLI DUNMOW, ESSEX" and marked "WHV and labelled "DECLARATI and "WHW5"	two ed E one V5" ON"
Statement da 08/07/07 and plan labelled "STATEMEN" and "WHW4"	Τ"
Statutory Declaration d 26/10/07 and plan marked "WHW4" and labelled "DECLARATI and "WHW4"	

Page 178 of 308

C/PW 381	560	23/10/07	1. William Henry Wheaton, Director of P. H. Wheaton & Co (Farms) Limited. Great Slamseys Farm, Blackley Lane, Great Notley, Braintree, Essex, CM77 7QW. <u>2.</u> P. H. Wheaton & Co (Farms) Limited. Address as above.	1. Land at Slamseys Farm Great Notley Braintree, Essex. 2. Definitive Map Sheet: TL72SW. Grid reference:- 572929, 220246.	To admit to public footpaths only.	Felsted.	00/00/00		link	
C/PW 381	563	Unknown.	1. William Henry Wheaton, as Director of P. H. Wheaton & Co (Farms) Limited. Great Slamseys Farm, Blackley Lane, Great Notley, Braintree, Essex, CM77 7QW. <u>2.</u> P. H. Wheaton & Co (Farms) Limited. Address as above.	1. Land at Slamseys Farm Great Notley Braintree, Essex. 2. Definitive Map Sheet: TL72SW. Grid reference:- 572929, 220246.	To confirm the deposit of a statement and plan on 23/10/07; to admit to no additional public rights of way since the statement dated 08/07/07.	Felsted.	00/00/00	Appropriate parish not stated.	link	
C/PW 381	561	23/10/07	1. William Henry Wheaton. Great Slamseys Farm, Blackley Lane, Great Notley, Braintree, Essex, CM77 7QW. <u>2. As above.</u>	1. Slamseys Farm Great Notley Braintree Essex. 2. Definitive Map Sheets: TL71NW, TL72SW. Grid references:- 573425, 220283; 573724, 219714.	To admit to public footpaths and public bridleways only.	Felsted; Great and Little Leighs; Great Notley.	00/00/00	One appropriate parish - Great and Little Leighs - not stated. The document states that the land lies in the parishes of Felsted, Great Leighs and Great Notley. The landholding comprises two parcels.	Link	

Statement dated 08/07/07 and plan labelled "STATEMENT" and "WHW1".
Statutory Declaration dated 26/10/07 and plan marked "WHW1" and labelled "DECLARATION" and "WHW1".
Statement dated 08/07/07 and plan labelled "STATEMENT" and "WHW7".

Page 179 of 308

C/PW 381	564	Unknown.	1. William Henry Wheaton. Great Slamseys Farm, Blackley Lane, Great Notley, Braintree, Essex, CM77 7QW. 2. As above.	1. Slamseys Farm Great Notley Braintree Essex. 2. Definitive Map Sheets: TL71NW, TL72SW. Grid references:- 573425, 220283; 573724, 219714.	To confirm the deposit of a statement and plan on 23/10/07; to admit to no additional public rights of way since the statement dated 08/07/07.	Felsted; Great and Little Leighs; Great Notley.	00/00/00	Two appropriate parishes - Felsted and Great and Little Leighs - not stated. The landholding comprises two parcels.	link
C/PW 381	559	23/10/07	1. William Henry Wheaton. Anne Margaret Wheaton. Great Slamseys Farm, Blackley Lane, Great Notley, Braintree, Essex, CM77 7QW. <u>2. As above.</u>	1. Land at Slamseys Farm Great Notley Braintree Essex. 2. Definitive Map Sheet: TL72SW. <u>Grid referenc</u> e <u>:-</u> 573493, 220655.	To admit to no public rights of way over the land.	Great Notley.	00/00/00		link
C/PW 381	562	Unknown.	1. William Henry Wheaton. Anne Margaret Wheaton. Great Slamseys Farm, Blackley Lane, Great Notley, Braintree, Essex, CM77 7QW. <u>2. As above.</u>	1. Land at Slamseys Farm Great Notley Braintree Essex. 2. Definitive Map Sheet: TL72SW. <u>Grid referenc</u> e <u>:-</u> 573493, 220655.	To confirm the deposit of a statement and plan on 23/10/07; to admit to no additional public rights of way since the statement dated 08/07/07.	Great Notley.	00/00/00		link
C/PW 382	565	23/10/07	1. William Henry Wheaton. Anne Margaret Wheaton. Great Slamseys Farm, Blackley Lane, Great Notley, Braintree, Essex, CM77 7QW. <u>2. As above.</u>	 Land fronting the A12 the River Brain and River Blackwater near Essex. Definitive Map Sheet: TL81SW. <u>Grid referenc</u>e:- 583065, 213559. 	To admit to public footpaths only.	Witham.	00/00/00		link

Statutory Declaration di 26/10/07 and plan marked "WHW7" and labelled "DECLARATI and "WHW7".	ON"
Statement da 08/07/07 and plan labelled "STATEMEN" and "WHW3".	Γ"
Statutory Declaration da 26/10/07 and plan marked "WHW3" and labelled "DECLARATI and "WHW3".	ON"
Statement da 08/07/07 and plan labelled "STATEMEN" and "WHW2".	Γ"

Page 180 of 308

C/PW 382	566	Unknown.	1. William Henry Wheaton. Anne Margaret Wheaton. Great Slamseys Farm, Blackley Lane, Great Notley, Braintree, Essex, CM77 7QW. <u>2. As above.</u>	 Land fronting the A12 the River Brain and the River Blackwater near Essex. Definitive Map Sheet: TL81SW. <u>Grid referenc</u>e:- 583065, 213559. 	To confirm the deposit of a statement and plan on 23/10/07; to admit to no additional public rights of way since the statement dated 08/07/07.	Witham.	00/00/00	Appropriate parish not stated.	link
C/PW 383	<mark>567</mark>							Now catalogued under C/PW 266.	
C/PW 384	568	Unknown.	 Andrew William Fairs. Checkleys Farm, Tey Road, Aldham, Colchester, CO6 3RZ. As above. 	1. Checkleys & Moor Farm. 2. Definitive Map Sheets: TL82NE, TL92NW. <u>Grid references:-</u> 590042, 226493; 590072, 225997; 589513, 226021; 589747, 225722.	To admit to public footpaths only.	Aldham; Chappel; Great Tey.	00/00/00	The landholding comprises four parcels. The accompanying plan serves both Statement and Statutory Declaration.	link
C/PW 384	569	Unknown.	 Andrew William Fairs. Address not stated. As above. 	1. Checkleys & Moor Farm. 2. Definitive Map Sheets: TL82NE, TL92NW. <u>Grid referenc</u> es:- 590042, 226493; 590072, 225997; 589513, 226021; 589747, 225722.	To confirm the deposit of a statement and plan on 01/10/07; to admit to no additional public rights of way since, other than those marked on the plan accompanying this declaration.	Aldham; Chappel; Great Tey.	00/00/00	The landholding comprises four parcels. The accompanying plan serves both Statement and Statutory Declaration.	link
C/PW 385	570	07/12/07	1. Timothy Stuart Redvers Young, Helen Louise Young. Bromwell House, 4 The Estate Yard, The Street, Terling, Chelmsford, Essex, CM3 2RH. 2. As above.	1. Land on the east side of Maypole Road and land on the north east south and west of Mountshell Bungalow, Langford Road, Wickham Bishops Essex. 2. Definitive Map Sheet: TL81SW. <u>Grid referenc</u> es <u>:-</u>	To admit to no public rights of way over the land.	Great Totham; Langford; Wickham Bishops.	00/00/00	Two appropriate parishes - Great Totham and Langford - not stated. The land described as Land on the east side of Maypole Road lies on the west side of	link

Statutory Declaration d 26/10/07 and plan marked "WHW2" and labelled "DECLARATI and "WHW2".	ON"
Statement da 01/10/07 and	ted
plan.	
Statutory Declaration d 01/10/07 and plan.	ated
Statement da 03/12/07 and plan.	ted

Page 181 of 308

				584706, 211252; 584086, 210563.				Maypole Road. The landholding comprises two parcels.	
C/PW 386	571	25/01/08	1. Roger Wallace Tinney. Mitchells Farm, Little Walden, Saffron Walden, Essex, CB10 1XB. 2. As above.	1. Mitchells Farm Little Walden Saffron Walden Essex CB10 1XB. 2. Definitive Map Sheet: TL54SE. <u>Grid references:-</u> 555425, 243794; 556784, 242613; 555512, 242498.	To deny that any routes apart from those shown on OS 209 (<i>sic</i>) and forming part of the property shown edged red on the accompanying plan have been dedicated as a public highway.	Ashdon; Hadstock; Saffron Walden.	00/00/00	Two appropriate parishes - Ashdon and Hadstock - not stated. Accompanied by a covering letter dated 06/03/07 from Stanley Tee, Solicitors, Bishops Stortford. The landholding comprises three parcels.	link
C/PW 386	572	25/01/08	1. Roger Wallace Tinney. Mitchells Farm, Little Walden, Saffron Walden, Essex, CB10 1XB. 2. As above.	1. Mitchells Farm Little Walden Saffron Walden Essex CB10 1XB. 2. Definitive Map Sheet: TL54SE. <u>Grid referenc</u> es:- 555425, 243794; 556784, 242613; 555512, 242498.	To confirm the deposit of a statement and plan on 28/02/07; to admit to no additional public rights of way since other than those public footpaths shown on Ordnance Survey Map 209 (<i>sic</i>).	Ashdon; Hadstock; Saffron Walden.	00/00/00	Two appropriate parishes - Ashdon and Hadstock - not stated. The landholding comprises three parcels.	link
C/PW 387	574	11/02/08	 Malcolm Parrett, Director of Property at Park Holidays UK Limited. Coghurst Hall, Ivyhouse Lane, Hastings, East Sussex. Park Holidays UK Limited. Address as above. 	1. St Osyth Holiday Park, Beach Road, St Osyth. 2. Definitive Map Sheet: TM11SW. <u>Grid referenc</u> e:- 613477, 213108.	To admit to public footpaths only.	St Osyth.	00/00/00	The document is undated.	link

Statement da 28/02/07 and plan.	ted
Statutory Declaration d 28/02/07.	ated
Statement (undated) and plan numbere PHUL9.	ł d

Page 182 of 308

C/PW 387	578	01/09/08	 Malcolm Parrett, Director of Property at Park Holidays UK Limited. Address not stated. Park Holidays UK Limited. Address not stated. 	 St Osyth Holiday Park, Beach Road, St Osyth. Definitive Map Sheet: TM11SW. <u>Grid reference:-</u> 613477, 213108. 	To confirm the deposit of a statement and plan on 06/02/08; to admit to no additional public rights of way since.	St Osyth.	00/00/00	link
C/PW 387	575	11/02/08	 Malcolm Parrett, Director of Property at Park Holidays UK Limited. Coghurst Hall, Ivyhouse Lane, Hastings, East Sussex. Park Holidays UK Limited. Address as above. 	1. Seawick Holiday Park, St Osyth, Clacton on Sea. 2. Definitive Map Sheet: TM11SW. <u>Grid reference:-</u> 612766, 213171.	To admit to no public rights of way over the land.	St Osyth.	00/00/00 The document is undated.	link
C/PW 387	577	01/09/08	 Malcolm Parrett, Director of Property at Park Holidays UK Limited. Address not stated. Park Holidays UK Limited. Address not stated. 	1. Seawick Holiday Park, St Osyth, Clacton on Sea. 2. Definitive Map Sheet: TM11SW. <u>Grid reference:-</u> 612766, 213171.	To confirm the deposit of a statement and plan on 06/02/08; to admit to no additional public rights of way since.	St Osyth.	00/00/00	link
C/PW 387	573	11/02/08	 Malcolm Parrett, Director of Property at Park Holidays UK Limited. Coghurst Hall, Ivyhouse Lane, Hastings, East Sussex. Park Holidays UK Limited. Address as above. 	1. Oaklands Holiday Park, Colchester Road, St Osyth, Clacton on Sea. 2. Definitive Map Sheet: TM11NW. <u>Grid referenc</u> e <u>:-</u> 612158, 217258.	To admit to no public rights of way over the land.	St Osyth.	00/00/00 The document is undated.	link
C/PW 387	576	01/09/08	 Malcolm Parrett, Director of Property at Park Holidays UK Limited. Address not stated. Park Holidays UK Limited. Address not stated. 	1. Oaklands Holiday Park, Colchester Road, St Osyth, Clacton on Sea. 2. Definitive Map Sheet: TM11NW. <u>Grid referenc</u> e:- 612158, 217258.	To confirm the deposit of a statement and plan on 06/02/08; to admit to no additional public rights of way since.	St Osyth.	00/00/00	link

Statutory Declaration d 24/07/08 and plan numbere PHUL9.	
Statement (undated) and plan numbere PHUL7.	
Statutory Declaration d 24/07/08 and plan numbere PHUL7.	
Statement (undated) and plan numbere PHUL6.	
Statutory Declaration d 24/07/08 and plan numbere PHUL6.	

Page 183 of 308

								<u> </u>	
C/PW 388	579	11/02/08	 Malcolm Parrett, Director of Property at Park Holidays UK Limited. Coghurst Hall, Ivyhouse Lane, Hastings, East Sussex. Park Holidays UK Limited. Address as above. 	 Steeple Bay Holiday Park, Steeple, Southminster. Definitive Map Sheet: TL90SW. Grid references:- 592033,204138; 592689, 204395. 	To admit to public footpaths only.	Steeple.	00/00/00	The document is undated. The landholding comprises two parcels.	link
C/PW 388	580	01/09/08	 Malcolm Parrett, Director of Property at Park Holidays UK Limited. Address not stated. Park Holidays UK Limited. Address not stated. 	 Steeple Bay Holiday Park, Steeple, Southminster. Definitive Map Sheet: TL90SW. Grid references:- 592033,204138; 592689, 204395. 	To confirm the deposit of a statement and plan on 06/02/08; to admit to no additional public rights of way since.	Steeple.	00/00/00	The landholding comprises two parcels.	link
C/PW 389	581	01/02/08	 Alan Fynes Welch. Alison Lesley Welch. Clees Hall, Alphamstone, Bures, Suffolk, CO8 5DZ. As above. 	1. Land at the Clees Hall Estate, Alphamstone, Bures, Suffolk, 2. Definitive Map Sheets: TL83NE, SE. <u>Grid referenc</u> es:- 588204, 234391; 587572, 233620.	To admit to public footpaths and public bridleways only.	Alphamstone.	00/00/00	The landholding comprises two parcels.	link
C/PW 390	582	21/02/08	1. James DavidWebber.Bovinger Hall,Stony Lane,Ongar,Essex,CM5 0DQ.Robert Charles Webber.Skreens Park Farm,Skreens Park Road,Roxwell,Chelmsford,Essex,CM1 4NN.Elizabeth AgnesBellefontaine.Colston Hall,Badingham,Woodbridge,	1. Land lying to the east of Bansons Lane Ongar with title number EX794705. 2. Definitive Map Sheets: TL50SW, SE. <u>Grid referenc</u> e <u>:-</u> 554691,203275.	To admit to public footpaths only.	Ongar.	00/00/00	Appropriate parish not stated. Title number EX794705. Year not stated on document but recorded in ELS List as 2008.	link

Statement (undated) and plan numbere PHUL8.	
Statutory Declaration d 24/07/08 and plan numbere PHUL8.	ed
Statement da 16/01/08 and plans.	
Statement da 18/02/08 and plans, one marked "Plan and one mark "Plan 2".	two 1"

Page 184 of 308

			Suffolk, IP13 8LB. 2. As above.						
C/PW 390	586	21/04/08	 E. A. Bellefontaine. Full name not stated. Address not stated. As above. 	 Land as shown edged red on the plan attached to this declaration and marked "Exhibit 1". Definitive Map Sheets: TL50SW, SE. Grid reference:- 554629, 203296. 	To confirm the deposit of a statement and plan on 20/02/08.	Ongar.	00/00/00	Appropriate parish not stated. Previously catalogued under C/PW 394.	link
C/PW 390	587	21/04/08	 James David Webber. Address not stated. As above. 	 Land as shown edged red on the plan attached to this declaration and marked "Exhibit 1". Definitive Map Sheets: TL50SW, SE. Grid reference:- 554629, 203296. 	To confirm the deposit of a statement and plan on 20/02/08.	Ongar.	00/00/00	Appropriate parish not stated. Previously catalogued under C/PW 394.	link
C/PW 390	588	27/06/08	 Robert Charles Webber. Address not stated. As above. 	 Land as shown edged red on the plan attached to this declaration and marked "Exhibit 1". Definitive Map Sheets: TL50SW, SE. Grid reference:- 554629, 203296. 	To confirm the deposit of a statement and plan on 20/02/08.	Ongar.	00/00/00	Appropriate parish not stated. Previously catalogued under C/PW 394.	link
C/PW 391	583	14/03/08	 Philip Edwin Giles. Edna Beatrice Giles. David Maurice Giles. Marie Louise Giles. Andrew David Giles. Edwin Peter Giles. Robert Giles. Sladbury`s Farm, Sladbury`s Lane, Clacton-on-Sea, Essex, CO15 4SS. As above. 	1. Sladbury's Farm. 2. Definitive Map <u>Sheets: TM11NE,</u> 21NW. <u>Grid references:-</u> 619171, 219073; 619536, 219133; 619218, 218663; 619417, 218590; 620055, 217538; 619179, 218059; 619530, 217870; 619000, 217000.	To admit to public footpaths only.	Clacton; Little Clacton.	00/00/00	The document is undated. The landholding comprises eight parcels.	link

Statutory Declaration d 04/03/08 and plan marked "Exhibit 1".	ated
Statutory Declaration d 05/03/08 and plan marked "Exhibit 1".	ated
Statutory Declaration d 26/06/08 and plan marked "Exhibit 1".	ated
Statement (undated) and plan.	3

Page 185 of 308

	1	1				1			
C/PW 391	584	11/07/08	 Philip Edwin Giles. Edna Beatrice Giles. David Maurice Giles. Marie Louise Giles. Andrew David Giles. Edwin Peter Giles. Robert Giles. Addresses not stated. As above. 	1. Land at Sladbury's Farm, Sladbury's Lane, Clacton-on-Sea, Essex, CO15 4SS. 2. Definitive Map Sheets: TM11NE, 21NW. Grid references:- 619171, 219073; 619536, 219133; 619218, 218663; 619417, 218590; 620055, 217538; 619179, 218059; 619530, 217870; 619000, 217000.	To confirm the deposit of a statement and plan on 14/03/08; to admit to no additional public rights of way since, other than those coloured green on the plan accompanying this declaration.	Clacton; Little Clacton.	00/00/00	The landholding comprises eight parcels.	link
C/PW 392	585	13/05/08	 Jason Richard Lindsey. Address not stated. As above. 	 The Hedingham Castle Settlement 1997. Definitive Map Sheet: TL73NE. <u>Grid references:</u>- 578762, 235887; 578203, 235490; 578770, 235539. 	To confirm the deposit of a statement and plan on 07/05/08; to admit to no additional public rights of way since the statement dated 07/05/08.	Castle Hedingham.	00/00/00	The landholding comprises three parcels. There appears to be no record of the statement dated 07/05/08 having been received.	link
C/PW 393	533	15/12/06	 Roger Allen Hughes. Julia Verity Hughes. Addresses not stated. As above. 	 Vernons Farm, Chappel, Essex. Definitive Map Sheet: TL92NW. Grid reference:- 590688, 227989. 	To admit to public footpaths only.	Chappel Wakes Colne.	00/00/00	One appropriate parish - Wakes Colne - not stated. Previously catalogued in ELS List under C/PW 367.	link
C/PW 394	<mark>586</mark>							Now catalogued under C/PW 390.	
C/PW 394	<mark>587</mark>							Now catalogued under C/PW 390.	
<mark>C/PW 394</mark>	<mark>588</mark>							Now catalogued under C/PW 390.	

Statutory Declaration d 26/06/08 and plan.	ated	
Statutory Declaration d 07/05/08 and plan.	ated	
Statement da 12/12/06 and plan.	ted	

Page 186 of 308

C/PW 395	589	27/05/08	1. Stephen Willliam Taylor. Philip John Taylor. Lathcotes Farm, Beehive Lane, Galleywood, Chelmsford, Essex, CM2 8LX. 2. As above.	 Land at Pipers Tye. Definitive Map Sheet: TL70SW. Grid reference:- 571965, 203228. 	To admit to no public rights of way over the land.	Galleywood.	00/00/00	The document is undated.	link
C/PW 395	590	18/02/09	 Stephen Willliam Taylor. Philip John Taylor. As above. 	 Land at Pipers Tye. Definitive Map Sheet: TL70SW. Grid reference:- 571965, 203228. 	To confirm the deposit of a statement and plan on 19/05/08; to admit to no additional public rights of way since the statement dated 19/05/08.	Galleywood.	00/00/00	Appropriate parish not stated.	link
C/PW 396	591	28/05/08	1. Michael John Hockley. Friars Farm, Hatfield Heath, Bishops Stortford, Herts, CM22 7AP. 2. As above.	1. Friars Farm, Hatfield Heath. 2. Definitive Map Sheets: TL51NW, SW. Grid references:- 551814, 214811; 552143, 241277; 552950, 214501; 553572, 214367.	To admit to public footpaths only; to admit to certain permissive paths.	Hatfield Heath.	00/00/00	The landholding comprises four parcels.	link
C/PW 396	592	27/01/09	 Michael John Hockley. Address not stated. As above. 	1. Friars Farm, Hatfield Heath. 2. Definitive Map Sheets: TL51NW, SW. Grid references:- 551814, 214811; 552143, 241277; 552950, 214501; 553572, 214367.	To confirm the deposit of a statement and plan on 28/05/08; to admit to no additional public rights of way since.	Hatfield Heath.	00/00/00	The landholding comprises four parcels.	link

Statement (undated) and plan.	ł
Statutory Declaration d 16/01/09 and plan.	ated
Statement da 25/05/08 and plan.	ted
Statutory Declaration d 23/01/09 and plan.	ated

Page 187 of 308

C/PW 397	593	27/05/08	1. Stephen William Taylor. Philip John Taylor. Lathcoats Farm, Beehive Lane, Galleywood, Chelmsford, Essex, CM2 8LX. 2. As above.	1. Lathcoats Farm. 2. Definitive Map Sheet: TL70SW. Grid references:- 571038, 204152; 571495, 204003.	To admit to no public rights of way over the land.	Great Baddow.	00/00/00	Appropriate parish not stated. The document states that the land lies in the parish of Galleywood. The document is undated. The landholding comprises two parcels.	link
C/PW 397	594	18/02/09	 Stephen William Taylor. Philip John Taylor. Addresses not stated. As above. 	1. Lathcoats Farm. 2. Definitive Map Sheet: TL70SW. Grid references:- 571038, 204152; 571495, 204003.	To confirm the deposit of a statement and plan on 19/05/08; to admit to no additional public rights of way since the statement dated 19/05/08.	Great Baddow.	00/00/00	The corresponding Statement is undated. The landholding comprises two parcels.	link
C/PW 398	595	20/06/08	 Thomas Seymour. 111 Petherton Road, London, N5 2RS. Sir Lyonel Tollemache Bt. The Old Vicarage, Buckminster Park, Grantham, NG33 5RT. The Trustees of the Braybrooke Settled Estate. Addresses as above. 	1. Braybrooke Settled Estate. 2. Definitive Map Sheets: TL43NE, TL53NW. Grid references:- 549567, 237163; 550664, 237167; 549746, 235955; 551206, 236933; 551424, 236253; 551808, 236452; 551732, 236206.	To admit to public footpaths only.	Littlebury; Wendens Ambo.	00/00/00	One appropriate parish - Littlebury - not stated. The landholding comprises seven parcels.	link
C/PW 398	596	29/07/09	 Thomas Oliver Seymour, Louise Dorothy Catherine Newman, Andrew James Pack, the current Trustees of the Braybrooke Settled Estates. Addresses not stated. As above. 	1. The Braybrooke Settled Estate General Fund. 2. Definitive Map Sheets: TL43NE, TL53NW. Grid references:- 549567, 237163; 550664, 237167; 549746, 235955; 551206, 236933; 551424, 236253;	To confirm the deposit of a statement and plan on 20/06/08; to admit to no additional public rights of way since the statement dated 20/06/08.	Littlebury; Wendens Ambo.	00/00/00	Appropriate parishes not stated. The landholding comprises seven parcels.	link

Statement (undated) and two plans.	3
Statutory Declaration d 16/01/09 and plans.	two
Statement da 11/06/08 and plan.	ted
Statutory Declaration d 14/07/09 and plan.	ated

Page 188 of 308

				551808, 236452; 551732, 236206.						
C/PW 399	684	07/10/08	1. Susan Willoughby, Land and Property Administrator, authorised to sign on behalf of The Woodland Trust. Autumn Park, Dysart Road, Grantham, Lincs, NG31 6LL. 2. The Woodland Trust. Address as above.	1. Tofts Wood, Weeley Heath, Colchester, Esssex. 2. Definitive Map Sheet: TM12SW. Grid reference:- 614080, 220603.	To admit to no public rights of way over the land.	St Osyth.	00/00/00	Appropriate parish not stated.	link	
C/PW 400	681	07/10/08	1. Susan Willloughby, Land and Property Administrator authorised to sign on behalf of The Woodland Trust. Autumn Park, Dysart Road, Grantham, Lincs, NG31 6LL. 2. The Woodland Trust. Address as above.	1. Havering Park Farm (land at) Romford Essex. 2. Definitive Map Sheet: TQ49SE. Grid references:- 549576, 194326; 547934, 194097	To admit to public footpaths only.	Chigwell; Lambourne; Stapleford Abbotts. Part also lies in the London Borough of Havering.	00/00/00	Appropriate parishes not stated. The landholding comprises two parcels. Replaced by the statement dated 02/04/09 due to incorrect details.	link	
C/PW 400	597	06/04/09	1. Sarah McKay, Land Agent authorised to sign on behalf of the Woodland Trust. Autumn Park, Dysart Road, Grantham, Lincs, NG31 6LL. 2. The Woodland Trust. Address as above.	1. Havering Park Farm (land at), Romford, Essex. 2. Definitive Map Sheet: TQ49SE. Grid references:- 549576, 194326; 549030, 193954.	To admit to no public rights of way over the land.	Lambourne; Stapleford Abbotts. Part also lies in the London Borough of Havering.	00/00/00	Appropriate parishes not stated. Accompanied by a copy of a covering letter dated 02/04/09 from The Woodland Trust to Essex County Council together with enclosures. Replaced the statement dated 08/09/08. The landholding comprises two parcels.	Link	

Statement da 08/09/08 and plan.	
Statement da 08/09/08 and plan.	ted
Statement da 02/04/09 and plan.	

Page 189 of 308

C/PW 401	680	02/11/08	 An unidentified person for and on behalf of Saker Estates Limited. C/o Strutt & Parker LLP, Coval Hall, Chelmsford, Essex, CM1 2QF. Saker Estates Limited. Address as above. 	1. The Essex Farms Estate. 2. Definitive Map Sheets: TL50NE, SE, TL51SE, TL60NW, SW, TL61SW, TL62NE, SE. Grid references:- Paslow Hall Farm 557601, 202720; 559161, 202878; 560082, 203234. Berners Hall Farm 557881, 211207; 557669, 210641; 558357, 210589; 560568, 209420. Stebbing Farms 568447, 227400; 569276, 227522; 569100, 226743; 566738, 226034; 568245, 225811; 569243, 225606.	To admit to public footpaths, public bridleways and public byways only.	Abbess Beauchamp and Berners Roding; Bardfield Saling; Blackmore; Great Bardfield; High Ongar; Stebbing; Willingale.	00/00/00	Appropriate parishes not stated. The depositor has not stated their name and their signature is indecipherable. The landholding comprises thirteen parcels.	Link
C/PW 402	682	07/10/08	1. Susan Willoughby, Land and Property Administrator, authorised to sign on behalf of The Woodland Trust. Autumn Park, Dysart Road, Grantham, Lincs, NG31 6LL. 2. The Woodland Trust. Address as above.	 Theydon Bois (land at) Lot 3 Abridge Lane Abridge, Romford Essex. Definitive Map Sheet: TQ49NE. Grid reference:- 545682, 197415. 	To admit to no public rights of way over the land.	Theydon Bois.	00/00/00	Referred to as "Land west of M11" in the Register maintained by Essex Legal Services.	link
C/PW 403	683	07/10/08	 Susan Willoughby, Land and Property Administrator, authorised to sign on behalf of The Woodland Trust. Autumn Park, Dysart Road, Grantham, Lincs, NG31 6LL. The Woodland Trust. 	 Theydon Bois (land at) Lots 1 & 2 Abridge Lane, Abridge, Romford, Essex. Definitive Map Sheet: TQ49NE. Grid reference:- 545821, 197902. 	To admit to public footpaths only.	Theydon Bois.	00/00/00	Referred to as "Land west of M11 south of Abridge Road" in the Register maintained by Essex Legal Services.	link

Statement da 23/09/08 and three plans, ti "PASLOW HA FARM ESSE2" "BERNERS HALL FARM ESSEX" and "STEBBING FARMS ESSI respectively. CHECK MAP TITLES	tled ALL X", EX" S	
Statement da 08/09/08 and plan.	ted	
Statement da 08/09/08 and plan.	ted	

Page 190 of 308

			Address as above.						
C/PW 404	685	10/10/08	 John H. G. Allsop. Full name not stated. 17 Hambro Hill, Rayleigh, Essex, SS6 8BN. As above. 	 Land identified on the Land Registry as EX136732. Definitive Map Sheet: TQ99NW. Grid reference:- 590741, 199673. 	To admit to no public rights of way over the land.	Althorne.	00/00/00	The land lies north of Lower Chase. Title Number EX136732. The document states incorrectly that Althorne is in the Borough of Chelmsford.	link
C/PW 405	679	12/09/08	 An unidentified person, a Director of Hassobury Assets Ltd, on behalf of Hassobury Assets Ltd. Name not stated. C/o Savills, Chequers, 19 North Street, Bishops Stortford, Herts, CM23 2LD. Hassobury Assets Ltd, Address as above. 	1. The Hassobury Estate. 2. Definitive Map Sheets: TL42NE, SE. Grid references:- 546202, 227629; 547258, 226888; 547081, 226469; 547929, 225785; 546912, 224417; 547728, 224417; 547728, 224714; 547728, 224400; 547121, 223839; 548295, 223657.	To admit to public footpaths and public bridleways only.	Farnham; Manuden.	00/00/00	The depositor has not stated their name and their signature is indecipherable. The landholding comprises nine parcels.	link
C/PW 406	598	03/09/90	1. Roger Frederick Jiggins. Sylvia Nicolette Jiggins. Goulds Farm, Rayne, Braintree, Essex, CM7 5DF. 2. As above.	 Part of Gate Farm, Willows Green, Essex. Definitive Map Sheet: TL71 NW. Grid reference:- 571729, 219386. 	To admit to part of Public Footpath Number 99 Felstead (<i>sic</i>) only.	Felsted.	00/00/00	Previously catalogued under C/PW 414.	link
C/PW 406	600	03/09/90	1. Roger Frederick Jiggins, Director, on behalf of F. A. Jiggins & Son Limited. Goulds Farm,	 Part of Gate Farm, Willows Green, Essex. Definitive Map Sheet: TL71 NW. 	To admit to part of Public Footpath Number 99 Felstead (<i>sic</i>) only.	Great and Little Leighs.	00/00/00	Appropriate parish not stated. The public right of way that crosses the	link

Statement da 10/10/08 and plans.	
Statement da 04/09/08 and three plans.	ted
Statement da 30/08/90 and plan.	ted
Statement da 30/08/90 and plan.	ted

Page 191 of 308

					•				
			Rayne, Braintree, Essex, CM7 5DF. 2. F. A. Jiggins & Son Limited. Address as above.	Grid reference:- 571912, 218975.				landholding is Footpath 1, Great and Little Leighs.	
C/PW 406	601	03/09/90	1. Roger Frederick Jiggins, Director, on behalf of F. A. Jiggins & Son Limited. Goulds Farm, Rayne, Braintree, Essex, CM7 5DF. 2. F. A. Jiggins & Son Limited. Address as above.	 Part of Gate Farm, Willows Green, Essex. Definitive Map Sheet: TL71 NW. Grid references:- 572613, 219474; 572224, 219063. 	To admit to part of Public Footpath Number 123 Felstead (<i>sic</i>) only.	Felsted; Great and Little Leighs.	00/00/00	One appropriate parish - Great and Little Leighs - not stated. The landholding comprises two parcels.	link
C/PW 406	602	01/11/90	 Roger Frederick Jiggins, Director, F. A. Jiggins & Son Limited. Goulds Farm, Rayne, Essex. F. A. Jiggins & Son Limited. Address as above. 	 Not stated. Assumed to be part of Gate Farm, Willows Green, Essex. Definitive Map Sheet: TL71 NW. Grid references:- 571912, 218975. 572613, 219474; 572224, 219063. 	To confirm the deposit of two statements and two plans marked respectively "RFJ1" and "RFJ2" on 30/08/90; to admit to no additional public rights of way since.	Felsted; Great and Little Leighs.	00/00/00	Appropriate parishes not stated. The landholding comprises three parcels.	link
C/PW 406	599	01/11/90	 Roger Frederick Jiggins. Goulds Farm, Rayne, Essex. Roger Frederick Jiggins. Sylvia Nicolette Jiggins. Address as above. 	 Not stated. Assumed to be part of Gate Farm, Willows Green, Essex. Definitive Map Sheet: TL71 NW. Grid reference:- 571729, 219386. 	To confirm the deposit of a statement and plan marked "RFJ1" on 30/08/90; to admit to no additional public rights of way since.	Felsted.	00/00/00	Appropriate parish not stated. Previously catalogued under C/PW 414.	link

Statement da 30/08/90 and plan.	ted
Statutory Declaration de 25/10/90 and plans, one marked "RFJ and one mark "RFJ2".	two 1"
Statutory Declaration da 25/10/90 and plan marked "RFJ1".	ated

Page 192 of 308

			1	1	1	1			1
C/PW 407	603	30/09/08	 An unidentified person, Group Company Secretary, for and on behalf of Wilson Connolly Limited. Name not stated. C/o Taylor Wimpey UK Limited, Princes Way, Solihull, West Midlands, B91 3ES. Wilson Connolly Limited. Address not stated. 	1. Land at Rettendon Place Farm, Battlesbridge, Chelmsford, Essex. 2. Definitive Map Sheets: TQ79NE, SE. Grid references:- 576965, 194805; 577369, 195018; 577815, 195179; 577073, 194220; 577393, 194218; 577658, 196015; 577387, 195655.	To admit to public footpaths only.	Rettendon; Runwell.	00/00/00	The depositor has not stated their name and their signature is indecipherable. The landholding comprises seven parcels.	link
C/PW 408	604	03/11/08	 Graeme David Ross, Director, on behalf of Ordnance Land Holdings Limited. Ordnance House, 31 Pier Road, St Helier, Jersey, JE4 8PW. Ordnance Land Holdings Limited. Address as above. 	 Gardeners, Ongar Road, Kelvedon Hatch, Brentwood, CM15 0JX. Definitive Map Sheet: TQ59NE. Grid reference:- 557136, 197885. 	To admit to no public rights of way over the land.	Kelvedon Hatch.	00/00/00		link
C/PW 408	605	17/02/09	 Graeme David Ross, Director, Ordnance Land Holdings Limited. Address not stated. Ordnance Land Holdings Limited. Address not stated. 	 Gardeners, Ongar Road, Kelvedon Hatch, Brentwood, CM15 0JX. Definitive Map Sheet: TQ59NE. Grid reference:- 557136, 197885. 	To confirm the deposit of a statement and plan on 03/11/08; to admit to no additional public rights of way since.	Kelvedon Hatch.	00/00/00		link
C/PW 409	606	10/09/2008	 Christopher James Harold Philpot, Director of CJH Holdings Ltd. Boyton Hall Farmhouse, Boyton Cross, Chelmsford, Essex, CM1 4LN. CJH Holdings Ltd. Boyton Hall Farm, Boyton Hall Lane, Boyton Cross, Chelmsford, 	1. Land and buildings in the parishes of Chignal (<i>sic</i>) and Roxwell. 2. Definitive Map Sheets: TL60NE, TL61SE. Grid references:- 566018, 211066; 567176, 210284; 566100, 210529; 566123, 210243; 567408, 209934;	To admit to public footpaths only; to admit to one permissive footpath only over the land.	Chignall; Mashbury; Roxwell; Writtle.	00/00/00	Title Numbers EX392993, EX803412, EX615825, EX392973, EX511191, EX417747, EX419261. The document is headed "STATUTORY DECLARATION OF" but is in	link

Statement da 18/09/08 and plans.	two	
Statement da 21/10/08 and plan.	ted	
Statutory Declaration d 28/01/09 and plan.		
Statement da 29/08/08 and plans, marked "CJP1" and "CJP2" respectively, together with location plan six photograp relating to the permissive pa and signage.	2 d a and hs	

Page 193 of 308

			Essex, CM1 4LN.	565593, 209172; 567332, 209371.				the form of a statement and has been treated as such. The landholding comprises seven parcels.	
C/PW 409	864	10/10/12	 Christopher James Harold Philpot, Director of CJH Holdings Limited. Boyton Hall Farmhouse, Roxwell, Chelmsford, Essex, CM1 4LN. CJH Holdings Limited. Address as above. 	1. Land and buildings in the parishes of Chignall and Roxwell. 2. Definitive Map Sheets: TL60NE, TL61SE. Grid references:- 566018, 211066; 567176, 210284; 566100, 210529; 566123, 210243; 567408, 209934; 565593, 209172; 567332, 209371.	To admit to public footpaths only; to admit to no permissive footpaths over the land.	Chignall; Mashbury; Roxwell; Writtle.	00/00/00	Two appropriate parishes - Mashbury and Writtle - not stated. The landholding comprises seven parcels.	link
C/PW 409	871	18/10/12	1. Christopher James Harold Philpot, Director of CJH Holdings Limited. Boyton Hall Farmhouse, Boyton Cross, Chelmsford, Essex, CM1 4LN. 2. CJH Holdings Limited. Boyton Hall Farmhouse, Roxwell, Chelmsford, Essex, CM1 4LN.	1. Land and buildings in the parishes of Chignall and Roxwell. 2. Definitive Map Sheets: TL60NE, TL61SE. Grid references:- 566018, 211066; 567176, 210284; 566100, 210529; 566123, 210243; 567408, 209934; 565593, 209172; 567332, 209371.	To confirm the deposit of a statement and plan on 08/10/12; to admit to no additional public rights of way since; to admit to no permissive footpaths over the land.	Chignall; Mashbury; Roxwell; Writtle.	00/00/00	Two appropriate parishes - Mashbury and Writtle - not stated. The landholding comprises seven parcels.	qalink

Statement da 26/09/12 and plan.	ted
Statutory Declaration d 08/10/12 and plan.	ated

Page 194 of 308

C/PW 410	607	02/02/09	1. Christopher James Harold Philpot, Director of CJH Farming Limited. Boyton Hall Farmhouse, Boyton Cross, Chelmsford, Essex, CM1 4LN. 2. CJH Farming Limited. Boyton Hall Farmhouse, Roxwell, Chelmsford, Essex, CM1 4LN.	1. Land and buildings in the parishes of Mashbury, Chignall, Good Easter, Roxwell and Writtle.	To admit to public footpaths and public bridleways only.	Chignall; Good Easter; Mashbury; Roxwell; Writtle.	00/00/00	Title Numbers EX816480, EX824509, EX392986, EX586277, EX378969, EX813596, EX460453.	link
C/PW 410	865	18/10/12	1. Christopher James Harold Philpot, Director of CJH Farming Limited. Boyton Hall Farmhouse, Roxwell, Chelmsford, Essex, CM1 4LN. 2. CJH Farming Limited. Boyton Hall Farmhouse, Roxwell, Chelmsford, Essex, CM1 4LN.	1. Land and buildings in the parishes of Mashbury, Chignall, Good Easter, Roxwell and Writtle.	To admit to public footpaths and public bridleways only.	Chignall; Good Easter; Mashbury; Roxwell; Writtle.	00/00/00		link

Statuto Declar 26/01/0 plans, "CJHP "CJHP respec	ation d 09 and marked 1", 2", and 3"	3 d
Statem 26/09/ plan.	nent da 12 and	ted

Page 195 of 308

C/PW 410	872	18/10/12	 Christopher James Harold Philpot, Director of CJH Farming Limited. Boyton Hall Farmhouse, Boyton Cross, Chelmsford, Essex, CM1 4LN. CJH Farming Limited. Boyton Hall Farmhouse, Roxwell, Chelmsford, Essex, CM1 4LN. 	1. Land and buildings in the parishes of Mashbury, Chignall, Good Easter, Roxwell and Writtle.	To confirm the deposit of a statement and plan on 08/10/12; to admit to no additional public rights of way since.	Chignall; Good Easter; Mashbury; Roxwell; Writtle.	00/00/00	link
C/PW 411	608	19/05/09	 Jennifer Barbara Erskine Hope-Lewis. Beaumont Hall, Church Lane, Beaumont-cum-Moze, Essex, CO16 0AZ. As above. 	1. Beaumont Hall.	To admit to no public rights of way over the ways which are shown coloured green on the plan.	Beaumont-cum- Moze.	00/00/00	link
C/PW 412	609	16/06/09	 M. N. Thompson, Director, on behalf of George Thompson (Gt. Oakley) Ltd. Full name not stated. Brook Farm, Great Oakley, Harwich, Essex, CO12 5BN. George Thompson (Gt. Oakley) Ltd. Address as above. 	1. Brook Farm.	To admit to public footpaths only.	Great Oakley.	00/00/00	link

Statutory Declaration d 08/10/12 and plan.	ated
Statement da 18/05/09 and plan.	ted
Statement da 12/06/09 and plan.	ted

Page 196 of 308

C/PW 412	862	19/06/09	1. Michael Noel Thompson, Director of George Thompson (Gt. Oakley) Ltd. Brook Farm, Great Oakley, Harwich, Essex, CO12 5BN. 2. George Thompson (Gt. Oakley) Ltd. Address as above.	1. Brook Farm.	To confirm the deposit of a statement and plan dated 12/06/09; to admit to no additional public rights of way since.	Great Oakley.	00/00/00		link
C/PW 413	610	15/04/09	 Anthony Geoffrey Clive Howland Jackson; Susan Ellen Howland Jackson. Little Loveney Hall, Wakes Colne, Colchester, Essex, CO6 2BH. As above. 	1. Little Loveney Hall.	To admit to public footpaths only.	Wakes Colne.	00/00/00	One plan serves both Statement and Statutory Declaration.	link

Statutory Declaration d 15/06/09 and plan.	ated
Statement da 09/04/09 and plan.	ted

C/PW 413	611	15/04/09	 A. Howland Jackson; S. Howland Jackson. Full names not stated. Address not stated. As above. 	1. Little Loveney Hall.	To confirm the deposit of a statement and plan in April 2009; to admit to no additional public rights of way since, other than those marked on the plan accompanying this declaration.	Wakes Colne.	00/00/00	Wakes Colne is not named in the document. The landholding is shown as edged red on the plan but referred to as shown edged green in Paragraph 1 of the Statutory Declaration. One plan serves both Statement and Statutory Declaration.	link
<mark>C/PW 414</mark>	<mark>598</mark>							Now catalogued under C/PW 406.	
C/PW 414	<mark>599</mark>							Now catalogued under C/PW 406.	
C/PW 415	693	18/08/09	 R. B. Tattersall, on behalf of W. J. Ives Onshore Settlement Trust. Full name not stated. C/o Fortescues, Good Easter, Chelmsford, Essex, CM1 4RY. W. J. Ives Onshore Settlement Trust. Address as above. 	 Land north east of Morses Lane. Grid reference:- 608774, 218073. 	To admit to public footpaths only.	Brightlingsea.	00/00/00	Accompanied by a covering letter dated 06/08/09 from W J Ives Onshore Settlement Trust, Rainham, RM13 8RE. Replaced by the Statement dated 09/10/09.	link

Statutory Declaration d 09/04/09 and plan.	ated
Statement da 17/08/09 and plan.	ted

Page 198 of 308

C/PW 415	696	13/10/09	1. R. B. Tattersall, on behalf of W. J. Ives Onshore Settlement Trust. Full name not stated. C/o Fortescues, Good Easter, Chelmsford, Essex, CM1 4RY. 2. W. J. Ives Onshore Settlement Trust. Address as above.	 Land north east of Morses Lane. Grid reference:- 608774, 218073. 	To admit to public footpaths only.	Brightlingsea.	00/00/00	Accompanied by a covering letter dated 06/08/09 from W J Ives Onshore Settlement Trust, Rainham, RM13 8RE. Replaced the Statement dated 17/08/09.	link
C/PW 415	707	19/02/10	 R. B. Tattersall. Full name not stated. Address not stated. As above. 	 Land at north east of Morses Lane, Brightlingsea. Grid reference:- 608774, 218073. 	To confirm the deposit of a statement and plan on 09/10/09.	Brightlingsea.	00/00/00	Accompanied by a copy of the Statement dated 09/10/09.	link
C/PW 416	666	05/08/09	1. George Courtauld. Knights Barn, Knight`s Farm, Colne Engaine, Earls Colne, Essex, CO6 2JG. 2.	1. Part Knights Estate.	To admit to no public rights of way over the land.	Colne Engaine; Greensted Green and Halstead Rural.	00/00/00	Greensted Green and Halstead Rural is not named in the document.	link

Statement da 09/10/09 and plan.	ted
Statutory Declaration d 12/02/10 and plan.	ated
Statement da 15/07/09 and plan.	ted

Page 199 of 308

C/PW 416	669	05/08/09	1. George Courtauld; Dominie Jennifer Faith Mirren Courtauld. Knights Barn, Knight`s Farm, Colne Engaine, Earls Colne, Essex, CO6 2JG. 2.	1. Part Knights Estate.	To admit to public footpaths only.	Colne Engaine; Greensted Green and Halstead Rural; Pebmarsh.	00/00/00	Greensted Green and Halstead Rural and Pebmarsh are not named in the document.	link
C/PW 416	671	Unknown.	1. George Courtauld; Dominie Jennifer Faith Mirren Courtauld; Knights Barn, Knight's Farm, Colne Engaine, Earls Colne, Essex, CO6 2JG; George Courtauld Jnr.; Knight's Farmhouse, Knight's Farm, Colne Engaine, Earls Colne, Essex, CO6 2JG; Fiona Barrington Courtauld. Knight's Farm, Colne Engaine, Earls Colne, Essex, CO6 2JG. 2.	1. Part Knights Estate.	To admit to public footpaths only.	Colne Engaine; Earls Colne; Greensted Green and Halstead Rural.	00/00/00	Greensted Green and Halstead Rural and Earls Colne are not named in the document.	link

Statement 15/07/09 a plan.	
Statement 15/07/09 a plan.	

Page 200 of 308

C/PW 416	672	13/08/09	1. Philip James Hutley. Camsix, Hartford End, Chelmsford, Essex; Richard Ronald Long. 372 Russell Court, Woburn Place, London, WC1H 0NH. 2.	1. Part Knights Estate.	To admit to public footpaths only.	Colne Engaine; Greensted Green and Halstead Rural.	00/00/00	The document is undated. The signatures on the document have not been witnessed. Greensted Green and Halstead Rural is not named in the document.	link
C/PW 416	667	17/02/10	 George Courtauld. Address not stated. 2. 	1. Part Knights Estate.	To confirm the deposit of a statement and plan on 03/08/09; to admit to no additional public rights of way since.	Colne Engaine; Greensted Green and Halstead Rural.	00/00/00	Colne Engaine and Greensted Green and Halstead Rural are not named in the document.	link
C/PW 416	670	17/02/10	 George Courtauld; Dominie Jennifer Faith Mirren Courtauld. Address not stated. 2. 	1. Part Knights Estate.	To confirm the deposit of a statement and plan on 03/08/09; to admit to no additional public rights of way since.	Colne Engaine; Greensted Green and Halstead Rural; Pebmarsh.	00/00/00	Colne Engaine, Greensted Green and Halstead Rural and Pebmarsh are not named in the document.	link

Statement (undated) and plan.	3
Statutory Declaration d 04/09/09 and plan.	ated
Statutory Declaration d 04/09/09 and plan.	ated

Page 201 of 308

O/DW/ 440	000	47/00/40		4 Dant Kalash (a	Televite	Oalaa Eessiaa	00/00/00		P 1.
C/PW 416	668	17/02/10	 George Courtauld; Dominie Jennifer Faith Mirren Courtauld; George Courtauld Jnr.; Fiona Barrington Courtauld. Address not stated. 2. 	1. Part Knights Estate.	To confirm the deposit of a statement and plan on 03/08/09; to admit to no additional public rights of way since.	Colne Engaine; Earls Colne; Greensted Green and Halstead Rural.	00/00/00	Colne Engaine, Greensted Green and Halstead Rural and Earls Colne are not named in the document.	link
C/PW 417	691	14/08/09	 Steven Finch. Batemans Farm, Great Leighs, Chelmsford, CM3 1PU. As above. 	1. Straits Mill.	To admit to public footpaths only.	Braintree and Bocking.	00/00/00	Appropriate parish not stated. One set of two plans serves both Statement and Statutory Declaration.	link
C/PW 417	692	14/08/09	 Steven Finch. Address not stated. As above. 	1. Straits Mill.	To confirm the deposit of a statement and plans on 22/07/09; to admit to no additional public rights of way since other than those marked on the accompanying set of plans.	Braintree and Bocking.	00/00/00	Appropriate parish not stated. One set of two plans serves both Statement and Statutory Declaration.	link

Statutory Declaration d 04/09/09 and plan.	ated
Statement da 22/07/09 and plans.	
Statutory Declaration d 22/07/09 and plans.	

Page 202 of 308

C/PW 418	694	01/09/09	 Christopher Ewbank, Senior Bursar of St John's College, Cambridge. St John's Street, Cambridge, CB2 1TP. The Master Fellows and Scholars of the College of St John the Evangelist in the University of Cambridge. 	1. Thorrington Hall Farm; Land at Thorrington.	To admit to public footpaths only.	Thorrington.	00/00/00	Appropriate parish not stated.	link
C/PW 418	702	14/01/10	 Christopher Ewbank, Senior Bursar, on behalf of The Master and Fellows of the College of St John the Evangelist in the University of Cambridge. St John's Street, Cambridge, CB2 1TP. St John's College, Cambridge. 	1. Thorrington Hall Farm; Land at Thorrington.	To confirm the deposit of a statement and set of plans on 28/08/09; to admit to no additional public rights of way since.	Thorrington.	00/00/00	Appropriate parish not stated.	link

Statement da 27/08/09 and plans.	
Statutory Declaration d 01/10/09 and plans.	

Page 203 of 308

C/PW 419	695	24/09/09	 Elizabeth Ruth Watts. Lancut House, Lyneham Road, Milton-under- Wychwood, Oxfordshire, OX7 6EW. As above. 	1. Parsonage Farm, School Lane and Patching Hall Lane, Broomfield.	To admit to no public rights of way over the land.	Broomfield.	00/00/00	See also C/PW 524.	link
C/PW 420	697	15/10/09	 John Frederick Tinney. David Lawson Tinney. Matching Hall, Matching, Harlow, Essex, CM17 0QZ. As above. 	1. Matching Hall. 2. Definitive Map Sheet: TL51SW. Grid references:- 551380, 213150; 551310, 212700; 552180, 211720; 551600, 212310; 551450, 212050; 550910, 211090; 551270, 210640.	To admit to public footpaths and public bridleways only.	High Laver; Matching; Sheering.	00/00/00	The landholding comprises seven parcels. The accompanying plan serves both Statement and Statutory Declaration.	link

Statement da 23/09/09 and plan.	ted
Statement da 12/10/09 and plan.	ted

Page 204 of 308

C/PW 420	698	15/10/09	1. John Frederick Tinney. David Lawson Tinney. Matching, Hall, Matching, Harlow, Essex, CM17 0QZ. 2. As above.	1. Matching Hall. 2. Definitive Map Sheet: TL51SW. Grid references:- 551380, 213150; 551310, 212700; 552180, 211720; 551450, 212050; 550910, 211090; 551270, 210640.	To confirm the deposit of a statement and plan on 12/10/09; to admit to no additional public rights of way since, other than those marked on the plan accompanying this declaration.	High Laver; Matching; Sheering.	00/00/00	Appropriate parishes not stated. The landholding comprises seven parcels. The accompanying plan serves both Statement and Statutory Declaration.	link
----------	-----	----------	--	---	---	---------------------------------------	----------	---	------

Statutory Declaration d 12/10/09 and plan.	ated	

Page 205 of 308

C/PW 421	701	16/12/09	 Nicholas Allan Simmons. Firs Chase Caravan Park, West Mersea, Colchester, Essex, CO5 8NR. As above. 	1. Land off Colchester Road, Virley.	To admit to public footpaths only.	Virley.	00/00/00	The landholding comprises two parcels.	link
C/PW 422	700	16/12/09	 Nicholas Allan Simmons. Firs Chase Caravan Park, West Mersea, Colchester, Essex, CO5 8NR. As above. 	1. Firs Chase Caravan Park.	To admit to public footpaths only.	West Mersea.	00/00/00		link

Statement da 11/12/09 and plan.	ted	
Statement da 08/12/09 and plan.	ted	

Page 206 of 308

C/PW 422	703	15/01/10	1. Nicholas Allan Simmons. Firs Chase Caravan Park, West Mersea, Colchester, Essex, CO5 8NR. 2.	1. Firs Chase Caravan Park.	To confirm the deposit of a statement and plan on 16/12/09; to admit to no additional public rights of way since; to acknowledge the existence of a public highway as marked green on the attached plan.	West Mersea.	00/00/00		link
C/PW 423	612	14/12/09	1. Name not stated. Thought to be J Dixon Smith. Lanhams Farm, Cressing, Braintree, Essex, CM77 8FF. 2. As above.	1. Kentishes Farm, Fennes Farm, Lanhams Farm and Lyons Hall Farm.	To admit to public footpaths, public bridleways and public byways only.	Bradwell. Braintree & Bocking; Cressing; Gosfield; Stisted.	00/00/00	The depositor's name has been identified from their signature. Three appropriate parishes - Bradwell, Braintree & Bocking and Gosfield - not stated.	link
C/PW 423	613	01/02/10	 Jonathan Dixon Smith. Address not stated. As above. 	1. Kentishes Farm, Fennes Farm, Lanhams Farm and Lyons Hall Farm.	To confirm the deposit of a statement and plan on 11/12/09.	Bradwell. Braintree & Bocking; Cressing; Gosfield; Stisted.	00/00/00	Appropriate parishes not stated.	link

Statutory Declaration dated 13/01/10 and plan.
Statement dated 04/12/09 and plan.
Statutory Declaration dated 22/01/10 and plan.

Page 207 of 308

C/PW 424	614	10/02/10	1. <u>An unidentified</u> <u>person, t</u> The Secretary, Chelmsford Diocesan Glebe Committee. Name not stated. Diocesan Office, 53 New street, Chelmsford, CM1 1AT.	 Diocesan Glebe Land at Southminster. Definitive Map Sheet: TQ99NE. Grid reference:- 595915, 199436. 	To admit to no public rights of way over the land.	Southminster.	00/00/00	The depositor has not stated their name and their signature is indecipherable.	link
C/PW 425	615	29/01/10	1. Andrew David Smith. Harborough Hall Cottage, Messing, Colchester, Essex, CO5 9UB. 2. As above.	1. Harborough Hall Farm.	To admit to no public rights of way over the land.	Messing.	00/00/00		link
C/PW 425	714	08/03/10	 Andrew David Smith. Address not stated. As above. 	1. Harborough Hall Farm.	To confirm the deposit of a statement and plan on 26/01/10; to admit to no additional public rights of way since.	Messing.	00/00/00		link
C/PW 426	617	15/02/10	 Irvine Henry Ravest. Keepers Cottage, School Road, Langham, Colchester, Essex, CO4 5PB. As above. 	1. Keepers Cottage. 2. Grid reference:- 602565, 231979.	To admit to public footpaths only.	Langham.	00/00/00	The date of the depositor's signature is 27/01/10 and that of the witness 28/01/10.	link

Statement da 03/02/10 and plan.	ted
Statement da 26/01/10 and plan.	ted
Statutory Declaration d 04/03/10 and plan.	ated
Statement da 28/01/10 and plan.	ted

Page 208 of 308

C/PW 426	711	01/03/10	 Irvine Henry Ravest. Address not stated. As above. 	 Land at Langham, Colchester. Grid reference:- 602565, 231979. 	To confirm the deposit of a statement and plan on 12/02/10; to admit to no additional public rights of way since, other than those marked on the plan accompanying this declaration.	Langham	00/00/00	The landholding is referred to as "Keepers Cottage" both in the Statement dated 28/01/10 and in the Register maintained by Essex Legal Services.	link
C/PW 427	618	06/11/09	 R. Garton. Full name not stated. The Ryes, Hatfield Broad Oak, Bishops Stortford, CM22 7BT. As above. 	1. Forest Hall. 2. Grid references:- 553870, 218749; 553408, 218387; 552848, 217866; 553496, 217941; 553281, 217859; 553492, 217651; 553199, 217632; 553252, 217516; 553200, 216918; 552568, 216663; 553470, 215986.	To admit to public footpaths and public bridleways only.	Hatfield Broad Oak; Hatfield Heath; Little Hallingbury.	00/00/00	An additional copy of the plan was also deposited. The landholding comprises eleven parcels.	link
C/PW 428	619	13/11/09	 D. P. Milne. Full name not stated. Brook View, Old Street Hill, Hatfield Broad Oak, Bishops Stortford, CM22 7LJ. As above. 	 Town End Farm and Little Hallingbury Farm. Grid references:- 551686, 216864; 551998, 215996; 553861, 215844. 	To admit to public footpaths and public bridleways only.	Hatfield Broad Oak; Hatfield Heath; Little Hallingbury.	00/00/00	The landholding comprises three parcels.	link
C/PW 429	620	23/12/09	 A. F. Wood. Full name not stated. Wood End Farm, London Road, Witham. As above. 	1. Wood End Farm London Road Witham Essex CM8 1EH. 2. Definitive Map Sheets: TL71SE, TL81SW. <u>Grid referenc</u> es:- 582516, 213920; 581490, 213399; 580558, 212631;	To admit to public footpaths only.	Hatfield Peverel; Wickham Bishops; Witham.	00/00/00	The landholding comprises twelve parcels.	link

Statutory Declaration da 17/02/10 and plan.	
Statement da 03/11/09 and plan titled "DEPOSIT OF STATEMENT and PLAN J S Garton & Son	=
Statement da 06/11/09 and plans, one title "DEPOSIT OF STATEMENT and PLAN D I Milne (Map 0' 02)" and one titled "DEPOS OF STATEME and PLAN D I Milne (Map 02 02)".	two ed P 1 of SIT ENT
Statement da 22/12/09 and plan.	ted

Page 209 of 308

				580702, 212694; 580667,212360; 581746, 212623; 582092, 212934; 582375, 212759; 582013, 212038; 579667, 211776; 581617; 211514; 581975, 211404.					
C/PW 430	621	08/03/10	1. J. Wormald. Full name not stated. Martels Farmhouse, High Easter Road, Barnston, Great Dunmow, Essex, CM6 1NB. 2.	1. Terriers Farm.	To admit to public footpaths and public bridleways only.	Little Sampford; Thaxted.	00/00/00		link
C/PW 431	622	08/03/10	1. J. Wormald. Full name not stated. Martels Farmhouse, High Easter Road, Barnston, Great Dunmow, Essex, CM6 1NB. 2. As above.	1. Martels Farm. 2. Definitive Map Sheets: TL61NW, TL62SW. <u>Grid referenc</u> es <u>:-</u> 564357, 220402; 563446, 219308; 564262, 220187; 562117, 219345.	To admit to public footpaths and public bridleways only.	Barnston; Great Dunmow.	00/00/00	The landholding comprises four parcels.	link
C/PW 432	623	08/03/10	 Alexander David Robert Micklem. Chatham Hall, Chatham Hall Lane, Great Waltham, Chelmsford, Essex, CM3 1BZ. As above. 	1. The Chatham Hall Estate. 2. Definitive Map Sheets: TL61NE, SE, TL71SW. Grid references:- 568267, 214818; 569020, 214576; 570837, 214732; 567577, 213949; 569198, 213959; 569486, 214167; 569921, 214165; 570524, 213907; 570708, 214023; 570628, 213908; 570553, 213732; 572036, 214136; 567622, 212739; 568588, 213088;	To admit to public footpaths and public bridleways only.	Broomfield; Chignall; Great Waltham; Little Waltham; Pleshey.	00/00/00	Three appropriate parishes – Broomfield, Chignall and Little Waltham - not stated. The landholding comprises twenty parcels.	Li nk

Statement da 24/02/10 and plan.	ted
Statement da 24/02/10 and plan.	ted
Statement da 18/12/09 and plan.	ted

Page 210 of 308

				1	I			T		-
				568502, 212374; 568628, 211843; 569048, 212433; 569582, 213168; 570081, 213030; 570769, 213112.						
C/PW 432	624	01/06/10	 Alexander Micklem. Chatham Hall, Chatham Hall Lane, Great Waltham, Chelmsford, Essex, CM3 1BZ. As above. 	1. The Chatham Hall Estate. 2. Definitive Map Sheets: TL61NE, SE, TL71SW. Grid references:- 568267, 214818; 569020, 214576; 570837, 214732; 567577, 213949; 569198, 213959; 569486, 214167; 569921, 214165; 570524, 213907; 570708, 214023; 570628, 213908; 570553, 213732; 572036, 214136; 567622, 212374; 568588, 213088; 568502, 212374; 568628, 211843; 569048, 212433; 569582, 213168; 570081, 213030; 570769, 213112.	To confirm the deposit of a statement and plan received by the Essex County Council on 08/03/10; to admit to no additional public rights of way since.	Broomfield; Chignall; Great Waltham; Little Waltham; Pleshey.	00/00/00	Appropriate parishes not stated. The landholding comprises twenty parcels	link	
C/PW 433	625	03/03/10	 Philip Harding, Farms Manager for Brett Aggregates Ltd. St. Paul`s House, Warwick Lane, London, EC4P 4BN. Brett Aggregates Ltd. Address as above. 	 Villa Farm, Alresford Road, Wivenhoe, Colchester, Essex, CO7 9JX. Grid reference:- 605629, 221735. 	To admit to public footpaths only.	Alresford; Elmstead.	00/00/00	Appropriate parishes not stated.	link	
C/PW 434	626	03/03/10	1. Philip Harding, Farms Manager for Brett Aggregates Ltd. St. Paul`s House, Warwick Lane, London, EC4P 4BN.	1. Lodge Farm. Ford Lane, Alresford, Colchester, Essex, CO7 8BB.	To admit to public footpaths only.	Alresford.	00/00/00		link	

Statutory Declaration dated 21/05/10 and plan.	
Statement dated 25/02/10 and plan titled "Villa Farm, Alresford".	
Statement dated 25/02/10 and plan.	

Page 211 of 308

							•			
			2. Brett Aggregates Ltd. Address as above.							
C/PW 434	796	08/02/12	 Clive Richard Sherliker, General Manager of Group Estates acting as Agent for Brett Aggregates Ltd. 150 Aldersgate Street, London, EC1A 4AB. Brett Aggregates Ltd. Address as above. 	1. Lodge Farm, Alresford. Ford Lane, Alresford, Colchester, Essex, CO7 8BB.	To admit to public footpaths only.	Alresford.	00/00/00		link	; () F
C/PW 434	797	08/02/12	 Clive Richard Sherliker, General Manager of Group Estates acting as Agent for Brett Aggregates Ltd. 150 Aldersgate Street, London, EC1A 4AB. Brett Aggregates Ltd. Address as above. 	1. Lodge Farm, Alresford.	To confirm the deposit of a statement and plan on 01/02/12; to admit to no additional public rights of way since.	Alresford.	00/00/00	No plan is attached to the document.	link	
C/PW 435	627	22/01/10	1. Richard Peter Hingston; Gillian Kathleen Hingston. Piggott`s Mill, Watling Lane, Thaxted, Dunmow, Essex, CM6 2QY. 2.	1. Land situate at Wimbish, Debden and Thaxted.	To admit to public footpaths, public bridleways and public byways only.	Debden; Thaxted; Wimbish.	00/00/00	Part of the landholding is in Richard Peter Hingston's sole name; part of the landholding is in Gillian Kathleen Hingston's sole name.	link	
C/PW 436	628	22/01/10	1. Catherine Jane Evelyn Stagg; 8 Bolford Street, Thaxted, Essex, CM6 2PY; Christopher John Hingston; 63C Castle Street, Saffron Walden, Essex, CB10 1BD; Richard Peter Hingston. Piggott`s Mill, Watling Lane,	 The land situate in the Parish of Thaxted shown edged red on the plan attached to the Statement. Grid reference:- 560878, 231508. 	To admit to public footpaths only.	Thaxted.	00/00/00	The land lies between Watling Lane, The Maypole, Clare Court, Little Maypole and the B184 Walden Road.	link	

Statement da 01/02/12 and plan.	ted
Statutory Declaration d 01/02/12.	ated
Statement da 04/01/10 and plan.	ted
Statement da 26/08/09 and plan.	ted

Page 212 of 308

					-	•				
			Thaxted, Essex, CM6 2QY. 2. As above.							
C/PW 437	629	12/02/10	1. Steven Hare. RSPB UK Headquarters, The Lodge, Sandy, Bedfordshire, SG19 2DL. 2.	1. South Essex Marshes, Essex.	To admit to public footpaths only.	Basildon; Canvey Island.	00/00/00	The document refers to bridleways but none are shown on the accompanying plan.	link	S 22 pl
C/PW 438	630	12/02/10	1. Steven Hare. RSPB UK Headquarters, The Lodge, Sandy, Bedfordshire, SG19 2DL. 2.	1. Stour Estuary, Essex/Suffolk.	To admit to public footpaths only.	Dedham; Lawford; Ramsey and Parkeston; Wrabness. <mark>Part also lies in</mark> <mark>Suffolk.</mark>	00/00/00		link	Si 10 pl
C/PW 439	631	12/02/10	1. Steven Hare. RSPB UK Headquarters, The Lodge, Sandy, Bedfordshire, SG19 2DL. 2.	1. Old Hall Marshes, Essex.	To admit to public footpaths only.	Salcott; Tollesbury; Tolleshunt Knights.	00/00/00		link	Si 28 pl
C/PW 440	632	18/02/10	1. M. Watson. Full name not stated. G. Watson & Sons, Greens Farm, East End, Furneux Pelham, Buntingford, Hertfordshire, SG9 0JU. 2. As above.	1. Greens Farm.	To admit to public footpaths and public bridleways only.	Berden; Manuden. Part also lies in Hertfordshire.	00/00/00		link	Si 17 pl
C/PW 441	633	15/03/10	1. A. C. Streeter. Full name not stated. A. C. & J. Streeter & Sons, Harps Farm, Great Hallingbury, Bishop`s Stortford, Hertfordshire,	1. Harps Farm.	To admit to public footpaths and public bridleways only.	Great Hallingbury; Little Hallingbury.	00/00/00	The person making the declaration has not stated their name and their signature is indecipherable.	link	S 12 pl

Statement da 22/01/10 and plan.	
Statement da 10/02/10 and plan.	ted
Statement da 28/01/10 and plan.	ted
Statement da 17/02/10 and plan.	
Statement da 12/03/10 and plans.	

Page 213 of 308

			CM22 7TL.						
			2. As above.						
C/PW 442	634	24/03/10	1. G. M. Harrod. Full name not stated. Foxborough Farm, Foxborough Chase, Stock, CM4 9RA. 2.	1. Foxborough Farm.	To admit to public footpaths and public bridleways only.	West Hanningfield.	00/00/00	The document states that the land lies in the parish of Stock.	link
C/PW 442	635	17/05/10	1. Glynis Marilyn Harrod. Address not stated. 2.	1. Foxborough Farm.	To confirm the deposit of a statement and plan on 24/03/10.	West Hanningfield.	00/00/00		link
C/PW 443	636	01/03/10	1. G. Cullen, A. Cullen & Sons. Full name not stated. Chase Farm, Little Burstead, Billericay, Essex, CM12 9SJ. 2. As above.	1. Chase Farm.	To admit to public footpaths and public bridleways only.	Basildon; Little Burstead.	00/00/00	The document is undated.	link
C/PW 444	637	26/04/10	 E. Hitchcock, Arnold Hitchcock & Company; Full name not stated. Stocking Pelham Hall, Buntingford, Hertfordshire, SG9 0HT. As above. 	1. Hill Green Farm.	To admit to public footpaths and public bridleways only.	Clavering.	00/00/00		link
C/PW 445	638	260/04/10	1. P. Rowe, V. H. Rowe & Son. Full name not stated. Curles Manor, Clavering, Saffron Walden, Essex, CB11 4PW. 2. As above.	1. Curles Manor.	To admit to public footpaths and public bridleways only.	Clavering.	00/00/00		link
C/PW 446	639	18/05/10	1. R. Scantlebury. Full name not stated. Scantlebury Farms, Parvilles,	1. Scantlebury Farms.	To admit to public footpaths and public bridleways only.	Hatfield Heath; Matching; White Roding.	00/00/00	One bridleway only is shown on the plan and is coloured blue	link

Statement da 16/03/10 and plan.	ted
Statutory Declaration d 10/05/10 and plan.	ated
Statement (undated) and two plans.	ł
Statement da 23/04/10 and plan.	ted
Statement da 23/04/10 and plan.	
Statement da 12/05/10 and plan.	ted

Page 214 of 308

			Sparrows Lane, Hatfield Heath, Bishops Stortford, Hertfordshire, CM22 7AT. 2. As above.					whereas bridleways are described in the document as being coloured green.		
C/PW 447	640	16/06/10	 Barnaby Swire, authorised representative of John Samuel Swire, Barnaby Swire, Richard Leonard and Richard Fairbairn, Trustees of the Sir John Swire 1995 Property Trust Fund A. Kenfield Hall, Petham, Canterbury CT4 5RN. The Sir John Swire 1995 Property Trust Fund A. Address not stated. 	1. Land at Harlow.	To admit to public footpaths only.	Harlow.	00/00/00	Referred to as "Hubbards Hall Estate" in the Register maintained by Essex Legal Services.	link	S 09 pl
C/PW 447	641	16/06/10	 Barnaby Swire, authorised representative of Lady Moira Swire, John Samuel Swire, Barnaby Swire and Duncan Hilleary, Trustees of the Sir John Swire 1995 Property Trust Fund B. Kenfield Hall, Petham, Canterbury CT4 5RN. The Sir John Swire 1995 Property Trust Fund B. Address not stated. 	1. Land at Harlow and Matching.	To admit to public footpaths only.	Harlow; Matching.	00/00/00	Referred to as "Hubbards Hall Estate" in the Register maintained by Essex Legal Services.	link	S 09 pl
C/PW 447	642	16/06/10	1. Barnaby Swire, authorised representative of Barnaby Swire, Richard Leonard and Richard Fairbairn, Trustees of the Sir John Swire 2005 Property Trust Number	1. Land at Harlow.	To admit to public footpaths only.	Harlow.	00/00/00	Referred to as "Hubbards Hall Estate" in the Register maintained by Essex Legal Services.	link	St 09 pl

Statement da 09/06/10 and plan.	ted
Statement da 09/06/10 and plan.	
Statement da 09/06/10 and plan.	ted

Page 215 of 308

	-	-								_
			 Kenfield Hall, Petham, Canterbury CT4 5RN. The Sir John Swire 2005 Property Trust Number 1. Address not stated. 							
C/PW 447	643	16/06/10	 Barnaby Swire, authorised representative of Barnaby Swire, Richard Leonard and Richard Fairbairn, Trustees of the Sir John Swire 2005 Property Trust Number 2. Kenfield Hall, Petham, Canterbury CT4 5RN. The Sir John Swire 2005 Property Trust Number 2. Address not stated. 	1. Land at Harlow.	To admit to no public rights of way over the land.	Harlow.	00/00/00	Referred to as "Hubbards Hall Estate" in the Register maintained by Essex Legal Services.	link	
C/PW 447	644	16/06/10	 Barnaby Swire, authorised representative of Lady Moira Swire, John Samuel Swire and Barnaby Swire, Trustees of the Sir John Swire and Saint Nicholas School Educational Charitable Trust. Kenfield Hall, Petham, Canterbury CT4 5RN. The Sir John Swire and Saint Nicholas School Educational Charitable Trust. Address not stated. 	1. Land at Harlow.	To admit to no public rights of way over the land.	Harlow.	00/00/00	Referred to as "Hubbards Hall Estate" in the Register maintained by Essex Legal Services.	link	
C/PW 447	645	16/06/10	1. Barnaby Swire, authorised	1. Land at Harlow.	To admit to no public rights of	Harlow.	00/00/00	Referred to as "Hubbards Hall	link	

Statement da 09/06/10 and plan.	
Statement da 09/06/10 and plan.	
Statement da 09/06/10 and	

Page 216 of 308

			representative of Sir John Swire, Lady Moira Swire, John Samuel Swire, Barnaby Swire and Michael Craddock- Robinson, Trustees of the Sir John Swire 1989 Charitable Trust. Kenfield Hall, Petham, Canterbury CT4 5RN. 2. The Sir John Swire 1989 Charitable Trust. Address not stated.		way over the land.			Estate" in the Register maintained by Essex Legal Services.	
C/PW 447	646	09/07/10	1. Barnaby Swire, authorised representative of Lady Moira Swire, John Samuel Swire, Barnaby Swire and Duncan Hilleary, Trustees of the Sir John Swire 1995 Property Trust Fund B. Address not stated. 2. The Sir John Swire 1995 Property Trust Fund B. Address not stated.	1. Land at Harlow and Matching.	To confirm the deposit of a statement and plan on 17/06/10; to admit to no additional public rights of way since.	Harlow; Matching.	00/00/00	Referred to as "Hubbards Hall Estate" in the Register maintained by Essex Legal Services.	link
C/PW 447	647	09/07/10	 Barnaby Swire, authorised representative of Lady Moira Swire, John Samuel Swire and Barnaby Swire, Trustees of the Sir John Swire and Saint Nicholas School Educational Charitable Trust. Address not stated. The Sir John Swire and Saint Nicholas School Educational Charitable Trust. Address not stated. 	1. Land at Harlow.	To confirm the deposit of a statement and plan on 17/06/10; to admit to no additional public rights of way since.	Harlow.	00/00/00	Referred to as "Hubbards Hall Estate" in the Register maintained by Essex Legal Services.	link
C/PW 447	648	09/07/10	1. Barnaby Swire, authorised representative of Sir	1. Land at Harlow.	To confirm the deposit of a statement and	Harlow.	00/00/00	Referred to as "Hubbards Hall Estate" in the	link

plan.	
Statutory Declaration d 06/07/10 and plan.	
Statutory Declaration d 06/07/10 and plan.	
Statutory Declaration d 06/07/10 and	

Page 217 of 308

			John Swire, Lady Moira Swire, John Samuel Swire, Barnaby Swire and Michael Craddock- Robinson, Trustees of the Sir John Swire 1989 Charitable Trust. Address not stated. 2. The Sir John Swire 1989 Charitable Trust. Address not stated.		plan on 17/06/10; to admit to no additional public rights of way since.			Register maintained by Essex Legal Services.	
C/PW 447	716	05/08/10	 Barnaby Swire, authorised representative of Barnaby Swire, Richard Leonard and Merlin Bingham Swire, Trustees of the Sir John Swire 2005 Property Trust Number 2. Address not stated. The Sir John Swire 2005 Property Trust Number 2. Address not stated. 	1. Land at Harlow.	To confirm the deposit of a statement and plan on 17/06/10; to admit to no additional public rights of way since.	Harlow.	00/00/00	Referred to as "Hubbards Hall Estate" in the Register maintained by Essex Legal Services.	link
C/PW 447	717	05/08/10	 Barnaby Swire, authorised representative of John Samuel Swire, Barnaby Swire, Richard Leonard and Merlin Bingham Swire, Trustees of the Sir John Swire 1995 Property Trust Fund A. Address not stated. The Sir John Swire 1995 Property Trust Fund A. Address not stated. 	1. Land at Harlow.	To confirm the deposit of a statement and plan on 17/06/10; to admit to no additional public rights of way since.	Harlow.	00/00/00	Referred to as "Hubbards Hall Estate" in the Register maintained by Essex Legal Services.	link
C/PW 447	718	05/08/10	1. Barnaby Swire, authorised representative of Barnaby Swire, Richard Leonard and Merlin Bingham Swire, Trustees of the Sir John Swire 2005 Property Trust Number 1.	1. Land at Harlow.	To confirm the deposit of a statement and plan on 17/06/10; to admit to no additional public rights of way since.	Harlow.	00/00/00		link

plan.	
Statutory Declaration d 02/08/10 and plan.	ated
Statutory Declaration d 02/08/10 and plan.	ated
Statutory Declaration d 02/08/10 and plan.	ated

Page 218 of 308

		1				I	1	1	
			Address not stated. 2. The Sir John Swire 2005 Property Trust Number 1. Address not stated.						
C/PW 448	649	18/05/10	1. Lucy Murphy. Farnham Hall, Farnham Green, Bishop`s Stortford, Herts, CM23 1HN. 2. As above.	1. Farnham Hall Farm.	To admit to public footpaths, public bridleways and public byways only.	Farnham; Manuden. Part also lies in Hertfordshire.	00/00/00	No Byways are shown on the accompanying plan. The landholding Is referred to as Farnham Hall Farm in this Statement but as Farnham Hall in the Statutory Declaration dated 30/04/10.	link
C/PW 448	774	18/05/10	 Lucy Murphy. Address not stated. As above. 	1. Farnham Hall.	To confirm the simultaneous deposit of a statement and plan; to admit to no other public rights of way.	Farnham; Manuden. Part also lies in Hertfordshire.	00/00/00	No Byways are shown on the accompanying plan. The landholding Is referred to as Farnham Hall in this Statutory Declaration but as Farnham Hall Farm in the statement dated 30/04/10.	link
C/PW 449	650	07/07/10.	1. H. A. J. Butler. Full name not stated. Le Pavillion, Shortgrove, Newport, Saffron Walden, Essex, CB11 3TX. 2. As above.	 The Shortgrove Estate. Definitive Map Sheets: TL53NW, SW. Grid reference:- 552830, 235360. 	To admit to public footpaths and public bridleways only.	Debden; Newport; Saffron Walden.	00/00/00	No bridleways are shown on the accompanying plan.	link
C/PW 450	715	26/07/10	1. M. Scantlebury. Full name not stated. Scantlebury Manwood, Little Manwood Farm, Sparrows Lane, Manwood Green, Matching,	1. Little Manwood Farm.	To admit to public footpaths and public bridleways only.	Abbess Beauchamp and Berners Roding; Hatfield Heath; Little Laver; Matching; White Roothing.	00/00/00		link

Statement da 30/04/10 and plan.	ted
Statutory Declaration d 30/04/10 and plan.	ated
Statement da 02/07/10 and plan titled "Th ShortgroveEs - S31(6) Highways Act 1980".	e tate
Statement da 23//07/10 and plan.	

Page 219 of 308

							-		
			Harlow, Essex, CM17 0RP. 2. As above.						
C/PW 451	722	09/09/10	 C. Padfield, S. & J. Padfield & Partners. Full name not stated. Codham Hall, Great Warley, Brentwood, Essex, CM13 3JT. As above. 	1. Codham Hall.	To admit to public footpaths and public bridleways only.	Brentwood.	00/00/00		link
C/PW 452	723	09/09/10	 C. Padfield, S. & J. Padfield & Partners. Full name not stated. Codham Hall, Great Warley, Brentwood, Essex, CM13 3JT. As above. 	1. Stubbers Farm. 2. Definitive Map Sheets: TQ59NE, TL60SW, TQ69NW. Grid references:- 560529, 199701. 561334, 199783.	To admit to public footpaths and public bridleways only.		00/00/00	The document states that the land lies in the Parishes and/or Communities of Blackmore and Ingatestone & Fryerning. None of the landholding appears to lie in Ingatestone & Fryerning. No bridleways are shown on the accompanying plan. The landholding comprises two parcels.	link
C/PW 453	721	02/09/10	 A. B. Dowding authorised on behalf of Countryside Properties (UK) Limited. Countryside House, The Drive, Brentwood, Essex, CM13 3AT. Full name not stated. Countryside Properties (UK) Limited. Address as above. 	1. Land to the west of Mile End Road, Colchester, Essex.	To admit to public footpaths only.	Myland.	00/00/00	The document states that the land lies in the parishes of Myland and the Braiswick District of Colchester. The landholding is referred to as Mile End Road, Colchester, Essex on the plan.	link

Statement da 27//08/10 and plan.	
Statement da 27//08/10 and plan titled Stubbers Farr Mountnessing Road, Blackmore, Essex, CM4 0	n, J
Statement da 25/08/10 and plan together with an aerial photograph.	ted

Page 220 of 308

C/PW 453	728	06/10/10	 Robin Patrick Hoyles, Managing Director of Countryside Properties (Special Projects) Ltd. Countryside House, The Drive, Brentwood, Essex, CM13 3AT. Countryside Properties (Special Projects) Ltd. Address as above. 	1. The land west of Mile End Road, Colchester, Essex.	To confirm the deposit of a statement and plan on 28/08/10; to admit to no additional public rights of way since.	Myland.	00/00/00	Myland is not named in the document. The landholding is referred to as Mile End Road, Colchester, Essex on the plan.	link
C/PW 454	731	13/10/10	1. A. B. Dowding authorised on behalf of Countryside Properties (UK) Limited. Countryside House, The Drive, Brentwood, Essex, CM13 3AT. Full name not stated. 2. Countryside Properties (UK) Limited. Address as above.	1. Chelmer Riverside, Chelmsford, Essex.	To admit to public footpaths only.	Springfield.	00/00/00	One public right of way was incorrectly depicted on the plan originally deposited. Countryside Properties (UK) Limited has submitted a revised plan to be substituted for the original.	link
C/PW 454	733	01/11/10	 Robin Patrick Hoyles, Managing Director of Countryside Properties (Special Projects) Ltd. Countryside House, The Drive, Brentwood, Essex, CM13 3AT. Countryside Properties (Special Projects) Ltd. Address as above. 	1. Chelmer Riverside, Chelmsford, Essex.	To confirm the deposit of a statement and plan on 11/10/10; to admit to no additional public rights of way since.	Springfield.	00/00/00	The document is undated. Springfield is not named in the document.	link
C/PW 455	726	04/10/10	1. Mark Alexander Goddard. Park Farm, Little Walden, Essex, CB10 1XB. Stewart Malcolm Goddard. Hall Farm,	1. Park Farm, Little Walden.	To admit to public footpaths and public bridleways only.	Saffron Walden; Great Chesterford; Hadstock.	00/00/00	Great Chesterford and Hadstock are not named in the document. One plan serves both Statement and Statutory Declaration.	link

Statutory Declaration d 02/09/10 and plan.	
Statement da 11/10/10 and plan.	ted
Statutory Declaration (undated) and plan.	ł
Statement da 28/09/10 and plan.	ted

Page 221 of 308

			Little Walden, Essex, CB10 1XA. 2. As above.					<mark>28/09/10.</mark>	
C/PW 455	727	04/10/10	1. Mark Alexander Goddard. Park Farm, Little Walden, Essex, CB10 1XB. Stewart Malcolm Goddard. Hall Farm, Little Walden, Essex, CB10 1XA. 2. As above.	1. Park Farm, Little Walden.	To confirm the deposit of a statement and plan on 28/09/10; to admit to no additional public rights of way since.	Saffron Walden; Great Chesterford; Hadstock.	00/00/00	Saffron Walden, Great Chesterford and Hadstock are not named in the document, One plan serves both Statement and Statutory Declaration.	link
C/PW 456	724	04/10/10	 A Director of F. W. & H. S. Goddard Ltd, thought to be M. A. Goddard. Name not stated. Address not stated. F. W. & H. S. Goddard Ltd. Address not stated. 	1. Hall Farm, Little Walden.	To admit to public footpaths and public bridleways only.	Little Chesterford; Saffron Walden.	00/00/00	Little Chesterford is not named in the document. The depositor, whose name is thought to be M A Goddard, has not stated their name and address and their signature is indecipherable.	link
C/PW 456	725	04/10/10	1. A Director of F. W. & H. S. Goddard Ltd, thought to be M. A. Goddard. Name not stated. Address not stated. 2. F. W. & H. S. Goddard Ltd. Address not stated.	1. Hall Farm, Little Walden.	To confirm the deposit of a statement and plan on 28/09/10; to admit to no additional public rights of way since.	Little Chesterford; Saffron Walden.	00/00/00	Saffron Walden and Little Chesterford are not named in the document. The depositor, whose name is thought to be M A Goddard, has not stated their name and address and their signature is indecipherable.	link
C/PW 457	730	14/10/10	1. L. Newman. Panfield Hall, Hall Lane, Panfield,	1. Panfield Hall.	To admit to public footpaths and public bridleways only.	Panfield.	00/00/00		link

Statutory Declaration d 28/09/1010 a plan	nd
Statement da 28/09/10 and plan.	ted
Statutory Declaration d 28/09/10.	ated
Statement da 08/10/10 and plan.	ted

Page 222 of 308

			1		1				
			Braintree, Essex, CM7 5AR. Full name not stated. 2. As above.						
C/PW 458	729	11/10/10	1. Nicholas William Murphy, Emma Nicola Murphy. The Orchard, Coopers Lane, Dedham, Colchester, Essex, CO7 6AX. 2. As above.	1. The Orchard, Coopers Lane, Dedham, Colchester, Essex, CO7 6AX.	To admit to no public rights of way over the land.	Dedham.	00/00/00	"Emma Nicola Murphy" is identified in the text of the Statement as one of the two landowners, but "Emma Louisa Murphy" as one of the signatories.	link
C/PW 458	738	23/11/10	1. Nicholas William Murphy, Emma Louisa Murphy. The Orchard, Coopers Lane, Dedham, Colchester, Essex, CO7 6AX. 2. As above.	1. The Orchard, Coopers Lane, Dedham, Colchester, Essex, CO7 6AX.	To confirm the deposit of a statement and plan on 12/10/10; to admit to no additional public rights of way since.	Dedham.	00/00/00		link
C/PW 459	734	27/10/10	1. Mrs R. J. Burwood. Infield, Coach Lane, Danehill, Sussex, RH17 7JH. Full name not stated. 2. As above.	1. Brickstable.	To admit to no public rights of way over the land.	Eight Ash Green.	00/00/00	One plan serves both Statement and Statutory Declaration. 20/10/10. The landholding is referred to as Eight Ash Green in the Statutory Declaration dated 20/10/10.	link
C/PW 459	735	27/10/10	 Mrs R. J. Burwood. Full name not stated. Address not stated. As above. 	1. Eight Ash Green.	To confirm the deposit of a statement and plan on an unspecified date; to admit to no additional public rights of way since, other than	Eight Ash Green.	00/00/00	One plan serves both Statement and Statutory Declaration. The landholding is referred to as Brickstable in the Statement dated 20/10/10.	link

Statement da 02/10/10 and plan.	ted
Statutory Declaration d 11/11/10 and plan.	ated
Statement da 20/10/10 and plan.	ted
Statutory Declaration d 20/10/10 and plan.	ated

Page 223 of 308

·			r	T		1		1	
					those marked on the plan accompanying this declaration.				
C/PW 460	736	03/11/10	1. Andrew David Talbot Fletcher, on behalf of the Trustees of the Copped Hall Estate. C/o The Estate Office, New Farm Cottage, Copped Hall Estate, Epping, Essex, CM16 5HT. 2. As above.	1. Copped Hall Estate. 2. Definitive Map Sheets: TL40NW, SW, SE. Grid references:- 542270, 204891; 542823, 204628; 543531, 205327; 543745, 205322; 543658, 205001; 543760, 204448; 543303, 204018; 543552, 202582; 546506, 204006; 545650, 203300; 546024, 203067; 546584, 203127; 545932, 202053; 545486, 201792.	To admit to public byways and restricted byways only.	Epping; Epping Upland; Nazeing; North Weald Bassett.	00/00/00	Appropriate parishes not stated. The document states that the land lies in the parish of Epping Forest. No restricted byways are shown on the accompanying plan. The landholding comprises fourteen parcels.	Link
C/PW 460	737	03/11/10	 Andrew David Talbot Fletcher. C/o The Estate Office, New Farm Cottage, Copped Hall Estate, Epping, Essex, CM16 5HT. As above. 	1. Copped Hall Estate. 2. Definitive Map Sheets: TL40NW, SW, SE. Grid references:- 544122, 206193; 544119,205563; 543454, 205236; 543008, 205123; 543626, 204909; 543978, 204801; 543626, 204909; 543978, 204801; 543626, 203068; 545678, 203536; 545660, 203346; 545668, 203331; 545681, 203335; 545688, 203331; 545702, 203324; 545403, 202908; 546021, 203067; 544950, 202352; 545095, 202315; 544993, 201870;	To admit to public byways and restricted byways only.	Epping; Epping Upland; Harlow; Waltham Abbey.	00/00/00	Appropriate parishes not stated. The document states that the land lies in the parish of Epping Forest. No restricted byways are shown on the accompanying plan. The landholding comprises twenty-four parcels.	link

Statement dated 26/10/10 and plan titled "The Copped Hall Estate - Section 31(6) Submission - Trustees of the Red Trust".
Statement dated 26/10/10 and plan titled "The Copped Hall Estate - Section 31(6) Submission - ADT Fletcher".

Page 224 of 308

				545263, 201775; 542945, 201736; 543271, 201765; 544426, 201266; 544790, 201227.					
C/PW 460	771	28/07/11	1. Andrew David Talbot Fletcher. Address not stated. 2. As above.	1. Copped Hall Estate. 2. Definitive Map Sheets: TL40NW, SW, SE. Grid references:- 544122, 206193; 544119,205563; 543454, 205236; 543008, 205123; 543626, 204909; 543978, 204801; 543470,204481; 543230, 203608; 545678, 203536; 545660, 203346; 545660, 203346; 545681, 203335; 545688, 203331; 545702, 203324; 545688, 203331; 545702, 203324; 545403, 202908; 546021, 203096; 546030, 203067; 544950, 202352; 545095, 202315; 544993, 201870; 545263, 201775; 542945, 201736; 543271, 201765; 544426, 201266; 544790, 201227.	To confirm the deposit of a statement and plan on 03/11/10; to admit to no additional public rights of way since the statement dated 26/10/10.	Epping; Epping Upland; Harlow; Waltham Abbey.	00/00/00	Appropriate parishes not stated. The landholding comprises twenty-four parcels.	link
C/PW 460	772	28/07/11	 TheTrustees of the Copped Hall Estate: Andrew David Talbot Fletcher, Mansel Christopher Andrew Fletcher, William Henry Tuckett. Address not stated. As above. 	1. Copped Hall Estate. 2. Definitive Map Sheets: TL40NW, SW, SE. Grid references:- 542270, 204891; 542823, 204628; 543531, 205327; 543745, 205322; 543658, 205001; 543760, 204448; 543303, 204018; 543552, 202582;	To confirm the deposit of a statement and plan on 03/11/10; to admit to no additional public rights of way since the statement dated 26/10/10.	Epping; Epping Upland; Nazeing; North Weald Bassett.	00/00/00	Appropriate parishes not stated. The landholding comprises fourteen parcels.	link

Statutory Declaration d 06/06/11 and plan titled "Th Copped Hall Estate - Secti 31(6) Submis - ADT Fletche	e on sion
Statutory Declaration d 06/06/11 and plan titled "Th Copped Hall Estate - Secti 31(6) Submis - Trustees of Red Trust".	e on sion

Page 225 of 308

C/PW 461 741 27/01/11 1. Peter Balaam, Marian Balaam, Marian G Water Place Farm, Stucking Green. To admit to public foruging, Database and Place Farm, Stucking Green. 00/00/00 The document Rate Place Farm, Stucking Green. 00/00/00 The partit Cl Rate Place Farm, Stucking Green. C/PW 461 742 27/01/11 1. James Balaam, Andrew Balaam Son, Cl Ravoring, Cl Rate Place Farm, Stucking Green. 1. Clevering Place Farm, Stucking Green. Clavering: Langley. 00/00/00 The partit Cl Rate Place Farm, Stucking Green. Ink C/PW 462 740 30/12/10 1. Redert Hulley, Harvorh, Ramey Place Farm, Stucking Green. To admit to public Ramey and Place Farm, Stucking Green. To admit to public Plane Plane Farm, Stucking Green.										
Farm, Stickling GW Balaam, & Son, Clavering, Place Farm, Stickling Green. Form, Stickling Green. fooptatis and politic pways only. Clavering; Part also lies in Part also					546024, 203067; 546584, 203127; 545932, 202053;					
C/PW 462 740 30/12/10 1. Robert Hutley. Basewa, CB11 4RN, 2. As above. 1. Not stated. Assumed to be Home Farm. To admit to public. footpaths only. Ramsey and Parkeston; Wrabness. 00/00/00 The parish of Ramsey and Parkeston; Wrabness. Inink C/PW 462 740 30/12/10 1. Robert Hutley. Home Farm. 1. Not stated. Assumed to be Home Farm. To admit to public. footpaths only. Ramsey and Parkeston; Wrabness. 00/00/00 The parish of Ramsey and Parkeston is referred to as Ramsey in the document. Inink C/PW 463 752 11/04/11 1. Rey Trevor Howland, 1. Land on the North To admit to public. Bardfield Saling; 00/00/00 Bardfield Saling; 00/00/00	C/PW 461	741	27/01/11	Balaam, G W Balaam & Son. Clavering Place Farm, Stickling Green, Clavering, Essex, CB11 4RN.	Farm, Stickling Green.	footpaths and public byways	Clavering; Langley. <mark>Part also lies in</mark>	00/00/00	states that the land lies in the parishes of Clavering, Arkesden, Langley and Wicken Bonhunt. None of the landholding appears to lie in	link
Home Farm, Wrabness Road, Ramsey, Harwich, Essex, CO12 5NH. Assumed to be Home Farm. footpaths only. Parkeston; Wrabness. Ramsey and Parkeston; Wrabness. CO12 5NH. 2. As above. As above. Farm. Wrabness is not named in the document, The parish of Wrabness is not named in the document, The public lootpaths are marked an the parkeston; Ramsey and Parkeston; C/PW 463 752 11/04/11 1. Rey Trevor Howland, 1. Land on the North To admit to public Bardfield Saling; 00/00/00 Bardfield Saling; 00/00/00	C/PW 461	742	27/01/11	Andrew Balaam, G W Balaam & Son. Clavering Place Farm, Stickling Green, Clavering, Essex, CB11 4RN.	Farm, Stickling			00/00/00		link
	C/PW 462	740	30/12/10	Home Farm, Wrabness Road, Ramsey, Harwich, Essex, CO12 5NH.	Assumed to be Home		Parkeston;	00/00/00	Ramsey and Parkeston is referred to as Ramsey in the document. The parish of Wrabness is not named in the document. The public footpaths are marked on the plans but the extent of the landholding is not entirely	link
	C/PW 463	752	11/04/11				Bardfield Saling; Stebbing.	00/00/00		00/00/00

	Deposit of statement dat 21/12/10 and plans.	four
	Statement da 21/01/11 and plans.	
	Statement comprising a letter dated 14/12/10 and plans.	two
1	Statement da 28/03/11 and	ted

Page 226 of 308

			David Frank Rolph Howland and Eileen Barbara Howland. Church Farm, Stebbing, Great Dunmow, Essex, CM6 3SW. 2. Roy Trevor Howland, David Frank Rolph Howland, Eileen Barbara Howland. Address as above.	Road Stebbing Great Dunmow Essex.				the document. Title Number EX368333.	
C/PW 463	753	11/04/11	 Roy Trevor Howland. Church Farm, Stebbing, Great Dunmow, Essex, CM6 3SW. Roy Trevor Howland, David Frank Rolph Howland, Eileen Barbara Howland. Address as above. 	1. Land on the North East Side of Grass Road Stebbing Great Dunmow Essex.	To confirm the deposit of a statement dated 28/03/11 and plan on 29/03/11; to admit to no additional public rights of way since.	Bardfield Saling; Stebbing.	00/00/00	Stebbing and Bardfield Saling are not named in the document. Title Number EX368333.	00/00/00
C/PW 463	896	06/03/13	 Roy Trevor Howland on behalf of himself and David Frank Rolph Howland and Eileen Barbara Howland. Church Farm, Stebbing, Great Dunmow, Essex, CM6 3SW. Roy Trevor Howland, David Frank Rolph Howland, Eileen Barbara Howland. Address as above. 	1. Part of Church Farm Stebbing Great Dunmow Essex.	To admit to one public footpath (part of Footpath 41, Stebbing) only.	Stebbing.	00/00/00	The landholding comprises Church Farmhouse, Church End, Stebbing, Great Dunmow, Essex and part of the farmyard of Church Farm Stebbing.	link
C/PW 463	898	12/03/13	 Roy Trevor Howland. Church Farm, Stebbing, Great Dunmow, Essex, CM6 3SW. Roy Trevor Howland, David Frank Rolph 	1. Church Farm, Church End, Stebbing, Great Dunmow, Essex and Church Farmhouse, Church End.	To confirm the deposit on 26/02/13 of a statement dated 21 February 2013 and plan to admit to one public footpath (part of	Stebbing.	00/00/00		link

plan.	
Statutory Declaration d 06/04/11 and plan.	ated
Statement da 21/02/13 and plan.	ted
Statutory Declaration d 28/02/13, together with copy of the statement dat 21/02/13 and plan marked	а

Page 227 of 308

			Howland, Eileen Barbara Howland. Address as above.		Footpath 41, Stebbing) only; to admit to no additional public rights of way since.				
C/PW 464	748	16/03/11	 J. C. Hatch, Managing Director of Hubert C. Leach Ltd. Full name not stated. Hamels Mansion, Buntingford, Herts, SG9 9NF. Hubert C. Leach Ltd. Address as above. 	1. Land on the north east side of Hobbs Cross Road, Churchgate Street, Harlow, Essex.	To admit to public footpaths only.	Harlow.	00/00/00		link
C/PW 464	750	24/03/11	 James Cyril Hatch, Managing Director of Hubert C. Leach Ltd. Hamels Mansion, Buntingford, Herts, SG9 9NF. Hubert C. Leach Ltd, the joint landowner, a Corporate entity. Address as above. 	1. Land on the north east side of Hobbs Cross Road, Churchgate Street, Harlow, Essex.	To confirm the deposit of a statement and plan, reference JCH1, on 14/03/11; to admit to no additional public rights of way since.	Harlow.	00/00/00		link
C/PW 465	747	08/03/11	1. Charles W. Humphreys, on behalf of Hassobury Assets Ltd. Full name not stated. Hazel End Farm, Hazel End, Bishop`s Stortford, Hertfordshire. CM23 1HG. 2. Hassobury Assets Ltd. Address as above.	1. Hazel End Farm. 2. Grid references:- 548756, 224911; 549526, 224680; 548841, 224051; 549864, 224266; 550289, 223646.	To admit to public footpaths and public bridleways only.	Birchanger; Farnham. Part also lies in Hertfordshire.	00/00/00	The document states that the land lies in the parishes of Bishops Stortford Farnham, Manuden, Birchanger and Stansted. The landholding comprises five parcels.	link
C/PW 465	751	29/03/11	1. Charles William Humphreys.	1. Hazel End Farm. 2. Grid references:-	To confirm the deposit of a	Birchanger; Farnham.	00/00/00	Appropriate parishes not	link

"RTH1".		
Statement da 14/03/11 and plan, referenc JCH1.		
Statutory Declaration d 22/03/11 and plan.	ated	
Statement da 03/03/11 and plan.		
Statutory	otod	
Declaration d	ated	

Page 228 of 308

			Address not stated. 2. Charles William Humphreys, Petronella Margaret Humphreys. Address not stated.	548756, 224911; 549526, 224680; 548841, 224051; 549864, 224266; 550289, 223646.	statement and plan on 03/03/11; to admit to no additional public rights of way since, to admit to no additional public rights of way since, other than those marked on the plan accompanying this declaration.	Part also lies in Hertfordshire.		stated. The landholding comprises five parcels.	
C/PW 466	749	18/03/11	1. Steven William Jolian Rose. Jennifer Mary Rose. Dairy House Farm, Green Lane, Mistley, Manningtree, CO11 2NL. 2. As above.	1. Dairy House Farm, Green Lane, Mistley.	To admit to public footpaths only.	Mistley.	00/00/00		link
C/PW 466	755	06/05/11	1. Steven William Jolian Rose. Jennifer Mary Rose. Dairy House Farm, Green Lane, Mistley, Manningtree, Essex, CO11 2NL. 2. As above.	1. Dairy House Farm, Green Lane, Mistley.	To confirm the deposit of a statement and plan on 14/03/11; to admit to no additional public rights of way since.	Mistley.	00/00/00		link
C/PW 467	745	14/02/11	 Paul Burrows, Chief Executive, signed on behalf of The Royal Agricultural Benevolent Institution. Shaw House, 27 Westway, Botley, Oxford, OX2 0QH. The Royal Agricultural Benevolent Institution. Address as above. 	1. Landwick Farm, Dengie, Essex, CM0 7UL.	To admit to public footpaths, public bridleways and public byways only.	Dengie; Tillingham.	00/00/00	No byways or bridleways are shown within the landholding on the accompanying plan although referred to in the document.	link

23/03/11 and plan.	
Statement da 14/03/11 and plan.	ted
Statutory Declaration d 12/04/11 and plan.	
Statement da 07/02/11 and plan.	ted

Page 229 of 308

C/PW 467	754	12/04/11	 Paul Burrows, on behalf of the Royal Agricultural Benevolent Institution. Address not stated. The Royal Agricultural Benevolent Institution. Address not stated. 	1. Landwick Farm, Dengie, Essex.	To confirm the deposit of a statement dated 07/02/11 and plan on 11/02/11; to admit to no additional public rights of way since.	Dengie; Tillingham.	00/00/00	Tillingham is not named in the document. At the time of writing (08/08/11), the statement dated 07/02/11 and plan are not filed with the deposited documents.	link
C/PW 468	756	05/05/11	 Paul ffolkes Davis MA (Oxon), Bursar and Steward of Trinity Hall, Cambridge. Trinity Hall, Cambridge, CB2 1TJ. The Masters Scholars & fellows of the College of the Holy Trinity University of Cambridge. Address not stated. 	Waltham Abbey, Essex. 2. Definitive Map Sheets: TQ39NE, TQ49NW. Grid references:-	To admit to public footpaths only.	Waltham Abbey.	00/00/00	The document commences "Statutory Declaration of Mr Paul ffolkes Davis MA (Oxon)" but appears to be a statement. The document states that the land lies in the parishes of Waltham Abbey and High Beach: Holy Innocents. The landholding comprises four parcels.	link
C/PW 469	757	17/05/11	1. Gabriel Owen Edwards. Olivers, Olivers Lane, Colchester, Essex, CO2 0HJ. 2. As above.	1. Olivers, Olivers Lane, Colchester, Essex, CO2 0HJ and land and buildings on the south east side of Olivers Lane, Shrub End, Stanway, Colchester.	To admit to public footpaths and public bridleways only.	Stanway.	00/00/00	The document is undated. No bridleways are shown on the accompanying plan.	link
C/PW 469	758	19/05/11	 Gabriel Owen Edwards. Address not stated. As above. 	1. Olivers, Olivers Lane, Colchester, Essex, CO2 0HJ and land and buildings on the south east side of Olivers Lane, Shrub End, Stanway, Colchester.	To confirm the deposit of a statement and plan on 16/05/11; to admit to no additional public rights of way since.	Stanway.	00/00/00	No bridleways are shown on the accompanying plan. The Statutory Declaration was delivered to the Essex County Council on	link

Statutory Declaration d 22/03/11 and plan.	
Statement da 26/04/11 and plans.	
Statement (undated) and plan.	ł
Statutory Declaration d 24/05/11 and plan.	ated

Page 230 of 308

								19/05/11 although dated 24/05/11.	
C/PW 470	760	01/06/11	1. E. Leyns, Managing Director of Birchanger Hall Farms Limited, on behalf of the landowner. Full name not stated. The Grange, Grange Lane, Roydon, Essex, CM19 5HG. 2. Eric Leyns A&M Trust. Address not stated.	1. Birchanger Hall Farms. 2. Grid references:- 550004, 222881; 550702, 222569; 551439, 222553; 553829, 221615.	To admit to public footpaths and public bridleways only.	Birchanger; Stansted Mountfitchet; Takeley.	00/00/00	The landholding comprises four parcels.	link
C/PW 470	816	14/05/12	 E. Leyns, Managing Director of Birchanger Hall Farms Ltd. Full name not stated. Address not stated. Eric Leyns A & M Trust. Address not stated. 	1. Birchanger Hall Farms. 2. Grid references:- 550004, 222881; 550702, 222569; 551439, 222553; 553829, 221615.	To confirm the deposit of a statement and plans on 19/05/11; to admit to no additional public rights of way since, to admit to no additional public rights of way since, other than those marked on the plans accompanying this declaration	Birchanger; Stansted Mountfitchet; Takeley.	00/00/00	The landholding comprises four parcels.	link
C/PW 471	761	24/06/11	 Neil Graham Redcliffe. Emma Sue Redcliffe. 10 Wimpole Mews, London, W1G 8EP. As above. 	1. Newhouse Farm. 2. Grid reference:- 559405, 237432.	To admit to public footpaths only.	Radwinter.	00/00/00	A Statement and Statutory Declaration for Newhouse Farm (in a different ownership) were lodged with the Essex County Council last year and are catalogued as C/PW (Number at present not known).	link

Statement da 19/05/11 and plans.	
Statutory Declaration d 25/04/12 and plans.	two
Statement da 19/06/11 and plan titled "Newhouse Farm, Radwir - s31(6) Plan"	nter

	1	1		1		1			
C/PW 471	774	09/09/11	 Neil Graham Redcliffe. Emma Sue Redcliffe. 10 Wimpole Mews, London, W1G 8EP. As above. 	1. Newhouse Farm. 2. Grid reference:- 559405, 237432.	To confirm the deposit of a statement and plan received by Essex County Council on 24/06/11; to admit to no additional public rights of way since.	Radwinter.	00/00/00	A Statement and Statutory Declaration for Newhouse Farm (in a different ownership) were lodged with the Essex County Council last year and are catalogued as C/PW (Number at present not known).	link
C/PW 472	768	15/07/11	 H. Pudney, on behalf of Silverbrook Estates Ltd. Full name not stated. Hollyview Close, Tendring, Essex, CO16 0BY. Silverbrook Estates Ltd. Hill Street, Douglas, IM1 1EF, Isle of Man. 	1. Walton Mere.	To admit to no public rights of way over the land.	Frinton and Walton.	00/00/00	The document states that the land lies in the parish of Walton.	link
TBA C/PW 346?	ТВА	26/07/11 To be confirmed	1. John Bolingbroke, on behalf of The Bolingbroke Family. Willoughby House, Willoughby Avenue, West Mersea, Essex,	Brambles Land.	To confirm the deposit of a statement and plan on 11/07/11; to admit to no additional public rights of way	Chelmsford.	00/00/00	The person making the declaration has not stated their name and address and their signature is	link

Statutory Declaration da 24/08/11 and plan.	ated
Statement da 13/07/11 and plan.	ted
Statutory Declaration da 11/07/11 and plan together with a duplica signed receip the deposit.	te

Page 232 of 308

		-							
			CO5 8AU. Full name and address not stated but thought to be as above. 2. The Bolingbroke Family. Address thought to be as above.		since.			Indecipherable. The address is taken from the duplicate signed receipt.	
C/PW 473	770	26/07/11	1, H. L. Puoney, on behalf of Titchmarsh Marina (Walton-on-the- Naze) Ltd, Coles Lane, Walton-on-the-Naze, Essex, CO14 8SL. Full name not stated. 2. Titchmarsh Marina (Walton-on-the-Naze) Ltd. Address as above.	1. Titchmarsh Marina (Walton-on-the-Naze) Ltd.	To admit to no public rights of way over the land.	Frinton and Walton.	00/00/00	The document states that the land lies in the parish of Walton. Title Number EX838532.	link
C/PW 474	777	28/11/11.	1. Daphne Eileen Richer, Director, GSH Farming Ltd. Address not stated. 2. GSH Farming Ltd. Great Sir Hughes Farm, West Hanningfield Road, Great Baddow, Chelmsford, Essex, CM2 7SZ.	1. Great Sir Hughes Farm.	To admit to public footpaths only.	Galleywood; Sandon; West Hanningfield.	00/00/00	The landholding comprises three parcels.	link
C/PW 474	780	29/12/11	1. Daphne Eileen Richer, Director, GSH Farming Ltd, Emma Ann Cutts, Company Secretary, GSH Farming Ltd. Address not stated. 2. GSH Farming Ltd. Address not stated.	1. Great Sir Hughes Farm, West Hanningfield Road, Great Baddow, Chelmsford, Essex, CM2 7SZ.	To confirm the deposit of a statement and plan on 28/11/11; to admit to no additional public rights of way since.	Galleywood; Sandon; West Hanningfield.	00/00/00	The landholding comprises three parcels.	link
C/PW 475	458	25/07/08	1. Anna Elizabeth Franklin, Secretary of the Chelmsford Diocesan Board of Finance Glebe Committee.	 Glebe field at Childerditch. Grid reference:- 561592, 189538. 	To admit to footpath 39 only.	Brentwood (Unparished).	00/00/00	Brentwood (Unparished) is not named in the document. The document states that the	link

Statement dated 21/07/11 and plan.
Statement dated 08/11/11 and plan.
Statutory Declaration dated 13/12/11 and plan.
Statement dated 16/07/08 and plan.

Page 233 of 308

			Diocesan Office, New Street, Chelmsford, Essex. 2. Chelmsford Diocesan Board of Finance Glebe Committee. Address as above.					land lies in Childerditch. The landholding is referred to as Childerditch Glebe on the plan. Title Number EX667375.	
C/PW 476	779	13/12/11	1. Douglas Kenneth Brown, Alison Margaret Brown. Dairy Farm, Great Holland, Frinton-on-Sea, CO13 0EX. 2. As above.	1. Land at Dairy House Farm and Larges Farm, Great Holland. 2. Definitive Map Sheets: TM11NE, TM21NW, TM22SW. Grid references:- 621881, 219778; 619772, 218853; 620633, 218377; 621254, 218793; 621303, 217645.	To admit to public footpaths only.	Clacton; Frinton and Walton.	00/00/00	The landholding comprises five parcels.	link
C/PW 476	900	14/03/13	1. Douglas Kenneth Brown, Alison Margaret Brown. Dairy Farm, Great Holland, Frinton-on-Sea, CO13 0EX. 2. As above.	1. Land at Dairy House Farm and Larges Farm, Great Holland. 2. Definitive Map Sheets: TM11NE, TM21NW, TM22SW. Grid references:- 621881, 219778; 619772, 218853; 620633, 218377; 621254, 218793; 621303, 217645.	To confirm the deposit of a statement and plans on 09/12/11; to admit to no additional public rights of way since.	Clacton. Frinton and Walton.	00/00/00	The landholding comprises five parcels.	link
C/PW 477	778	13/12/11	 Douglas Kenneth Brown, Alison Margaret Brown. Dairy Farm, Great Holland, Frinton-on-Sea, CO13 0EX. As above. 	 Land at Sackett's Grove. Definitive Map Sheet: TM11SW. Grid reference:- 614525, 214622. 	To admit to public footpaths only.	Clacton.	00/00/00	Appropriate parish not stated. The document states that the land lies in the parish of Clacton-on-Sea.	link
C/PW 477	901	14/03/13	1. Douglas Kenneth Brown, Alison Margaret Brown. Dairy Farm, Great Holland,	 Land at Sackett`s Grove, Clacton-on- Sea. Definitive Map Sheet: TM11SW. 	To confirm the deposit of a statement and plan on 09/12/11; to admit to no	Clacton.	00/00/00	Appropriate parish not stated.	link

Statement da 18/11/11 and plans.	
Statutory Declaration d 28/09/12 and plans.	
Statement da 18/11/11 and plan.	ted
Statutory Declaration d 07/02/13 and plan.	ated

Page 234 of 308

			Frinton-on-Sea, Essex, CO13 0EX. 2. As above.	Grid reference:- 614525, 214622.	additional public rights of way since.				
C/PW 478	775	21/12/11	1. Edward Clemson Watson, Margaret Anne Watson. Langford Hall, Witham Road, Langford, Maldon, CM9 4ST; Duncan Clemson Watson. 42 Henderson Road, London, SW18 3RR; Katherine Louise Watson-Knee. 21 Eglantine Road, London, SW18 2DE. 2. As above.	1. Land shown together and edged red on the plan attached. 2. Definitive Map Sheets: TL80NW, NE, TL81SW. Grid references:- 583676, 209756; 584327, 209403; 585410, 209136; 583713, 209266; 583805, 209381; 584096, 208673; 583861, 208613; 583689, 208560.	To admit to public footpaths and public bridleways only.	Great Totham; Heybridge; Langford.	00/00/00	The document is undated. Two appropriate parishes - Great Totham and Heybridge - not stated. The document states that the land lies in the Parishes of Langford and Wickham Bishops. None of the landholding lies in Wickham Bishops. The landholding comprises eight parcels.	link
C/PW 478	817	06/06/12	1. Edward Clemson Watson, Margaret Ann Watson, Duncan Clemson Watson, Katherine Louise Watson-Knee. Langford Hall, Witham Road, Langford, Maldon, CM9 4ST. 2. As above.	1 Land particularly delineated on the map accompanying this declaration and thereon edged red. 2. Definitive Map Sheets: TL80NW, NE, TL81SW. Grid references:- 583676, 209756; 584327, 209403; 584327, 209403; 585410, 209136; 583713, 209266; 583805, 209381; 583805, 209381; 583861, 208673; 583861, 208613; 583689, 208560.	To confirm the deposit of a statement and plan on 24/11/11; to admit to no additional public rights of way since the statement dated 24/11/12.	Great Totham; Heybridge; Langford.	00/00/00	Appropriate parishes not stated. "MARGARET ANN <u>E</u> WATSON" is printed under the related signature. The landholding comprises eight parcels.	link
C/PW 479	788	16/01/12	1. Richard John Carter, Ann Mary Patricia Carter. Manor Farm, Sandford Mill Lane, Great Baddow, Chelmsford, CM2 7RT.	1. Land at Manor Farm, Sandford Mill Lane, Great Baddow, Chelmsford, CM2 7RT. 2. Definitive Map	To admit to public footpaths only.	Great Baddow.	00/00/00	The document is undated.	link

Statement (undated) and plan.	2
Statutory Declaration d 20/05/12 and plan.	ated
Statement (undated) and plan.	ł

Page 235 of 308

			2. As above.	Sheet: TL70NW. Grid reference:- 573260, 205980.					
C/PW 479	842	23/08/12	 Richard John Carter, Ann Mary Patricia Carter. Address not stated. As above. 	 Land at Manor Farm, Sandford Mill Lane, Great Baddow, Chelmsford, CM2 7RT. Definitive Map Sheet: TL70NW. Grid reference:- 573260, 205980. 	To confirm the deposit of a statement and plan on 16/01/12; to admit to no additional public rights of way since.	Great Baddow.	00/00/00		link
C/PW 480	787	16/01/12	 Richard John Carter, Ann Mary Patricia Carter. Manor Farm, Sandford Mill Lane, Great Baddow, Chelmsford, CM2 7RT. As above. 	1. Land at The Gables, Church Road, West Hanningfield, Chelmsford CM2 8UQ and Land at Ship Road, West Hanningfield, Chelmsford. 2. Definitive Map Sheets: TL70SW, TQ79NW. Grid references:- 571784, 200272; 571473, 200075; 572839, 200131; 572875, 199805.	To admit to public footpaths only.	West Hanningfield.	00/00/00	The document is undated. The landholding comprises four parcels.	link
C/PW 481	790	25/01/12	1. R. J. Pickford. Kerwyns, Gallow Green, Dunmow, Essex, CM6 3QS. Full name not stated. 2. As above.	1. Kerwyns. 2. Definitive Map Sheet: TL62NW. Grid references:- 562557, 227542; 563000, 227273; 562859, 226963.	To admit to public footpaths only.	Great Easton.	00/00/00	The landholding is identified as "Great Easton" in the associated Statutory Declaration. The landholding comprises three parcels.	link
C/PW 481	805	27/03/12	 Richard John Pickford. Address not stated. As above. 	1. Great Easton. 2. Definitive Map Sheet: TL62NW. Grid references:- 562557, 227542; 563000, 227273; 562859, 226963.	To confirm the deposit of a statement and plan on 20/01/12; to admit to no additional public rights of way	Great Easton.	00/00/00	The landholding is identified as "Kerwyns" in the associated Statement. No plan is attached to the	link

Statutory Declaration d 09/09/12 and plan.	ated
Statement (undated) and plan.	ł
Statement da 20/01/12 and plan.	ted
Statutory Declaration da 21/03/12 and plan. The plan is missing.	ated

Page 236 of 308

					since.			document although referred to therein. The landholding comprises three parcels.	
C/PW 482	791	08/02/12	 Sir Jonathan Parker. The Grange, Radwinter, Saffron Walden, Essex, CB10 2TF. As above. 	 The Grange, Radwinter and Radwinter Hall Farm. Definitive Map Sheets: TL53NE, TL63NW. Grid references:- 560227, 237579; 559480, 237074; 560229, 236785. 	To admit to public footpaths only.	Radwinter; Wimbish.	00/00/00	The landholding comprises three parcels.	link
C/PW 483	792	08/02/12	1. Lady Maria-Belen Parker. The Grange, Radwinter, Saffron Walden, Essex, CB10 2TF. 2. As above.	 Lowerhouse Farm, Radwinter. Definitive Map Sheets: TL53NE, TL63NW. Grid references:- 560214, 238177; 560747, 238043. 	To admit to public footpaths and public bridleways only.	Radwinter.	00/00/00	The landholding comprises two parcels.	link
C/PW 484	793	08/02/12	1. Clare Parker. The Grange, Radwinter, Saffron Walden, Essex, CB10 2TF. 2. As above.	 2 and 3 Church View Cottages and Church Meadow. 2. Definitive Map Sheet: TL63NW. Grid reference:- 560594, 237159. 	To admit to public footpaths only.	Radwinter.	00/00/00		link
C/PW 485	794	09/02/12	1. James Fairley. Wolves Hall, Wolves Hall Lane, Tendering (<i>sic</i>), Essex, CO16 0DG. 2. As above.	1. Land at Braham Hall, Little Bromley. 2. Definitive Map Sheets: TM02NE, TM12NW. Grid references:- 610410, 228525; 609732, 228369.	To admit to public footpaths only.	Little Bromley.	00/00/00	The landholding comprises two parcels.	link
C/PW 485	809	12/04/12	1. James Fairley. Wolves Hall, Wolves Hall Lane, Tendring, Essex, CO16 0DG. 2. As above.	 Land at Braham Hall, Little Bromley. Definitive Map Sheets: TM02NE, TM12NW. Grid references:- 610410, 228525; 	To confirm the deposit of a statement and plan on 10/02/12; to admit to no additional public rights of way	Little Bromley.	00/00/00	The landholding comprises two parcels.	link

Statement da 05/01/12 and plan (number A.39,542b).	
Statement da 06/01/12 and plan (number A.39,542a).	ed
Statement da 06/01/12 and plan (number A.39,542c).	
Statement da 13/01/12 and plan.	ted
Statutory Declaration d 19/03/12 and plan.	ated

Page 237 of 308

				609732, 228369.	since.				
C/PW 486	799	05/03/12	 An unidentified person on behalf of Henry Fairley and Sons Ltd (Formerly trading as James Fairley and Sons (Farms) Ltd. Name not stated. Address not stated. Henry Fairley and Sons Ltd (Formerly trading as James Fairley and Sons (Farms) Ltd. Address not stated. 	1. Park Farm, Great Bromley, Colchester, CO7 7US. 2. Definitive Map Sheets: TM02NE, TM12NW. Grid references:- 610696, 226614; 610056, 226582; 610326, 226199; 610255, 225374.	To confirm the deposit of a statement and plan on 06/01/12; to admit to no additional public rights of way since.	Great Bromley; Little Bentley; Little Bromley.	00/00/00	The depositor has not stated their name and their signature is indecipherable. The landholding comprises four parcels.	link
C/PW 486	781	06/01/12	1. An unidentified person on behalf of Henry Fairley and Son Limited (Formerly trading as James Fairley and Sons (Farms) Ltd. Name not stated. Address not stated. 2. Henry Fairley and Son Limited (Formerly trading as James Fairley and Sons (Farms) Ltd. Address not stated.	1. Park Farm, Great Bromley, Colchester, CO7 7US. 2. Definitive Map Sheets: TM02NE, TM12NW. Grid references:- 610696, 226614; 610056, 226582; 610326, 226199; 610255, 225374.	To admit to public footpaths only.	Great Bromley; Little Bentley; Little Bromley.	00/00/00	The document is undated. The depositor has not stated their name and their signature is indecipherable. The landholding comprises four parcels.	link
C/PW 487	802	12/03/12	1. Mark Whitneystall Woodford. Bolt Hall Farm, Lark Hill Road, Canewdon, Rochford, Essex, SS4 3SA; Paul Woodford. Upper Raypits, Lark Hill Road, Canewdon, Rochford, Essex, SS4 3SE. 2. Mark Whitneystall Woodford and Paul	1. Land at Ashingdon, South of Rectory Farm, Rochford, Essex, SS4 3SA. 2. Definitive Map Sheets: TQ89NE, SE. Grid reference:- 586881, 194702.	To admit to no public rights of way over the land.	Ashingdon.	00/00/00	The document states that the land lies in the parish of Ashingdon: St. Andrews. Paragraph 3 should have been omitted as there are no public rights of way shown on the Definitive Map within the landholding at the time of deposit, as	link

Statutory Declaration d 28/02/12 and plan.	ated
Statement (undated) and plan.	ł
Statement da 06/03/12 and plan.	ted

Page 238 of 308

										_
			Woodford trading as A & S Woodford. Bolt Hall Farm, Lark Hill Road, Canewdon, Rochford, Essex, SS4 3SA.					stated in Paragraph 4.		
C/PW 487	815	10/05/12	 Mark Whitneystall Woodford, Paul Woodford. Address not stated. Mark Whitneystall Woodford and Paul Woodford trading as A & S Woodford. Address not stated. 		To confirm the deposit of a statement and plan on 12/03/12; to admit to no additional public rights of way since.	Ashingdon.	00/00/00		link	
C/PW 488	804	21/03/12	 Michael Harrison, a Trustee of the Harold Good Farm Trust, authorised representative of Michael Harrison, Neil Meadows and Stuart Richie, Trustees of the Harold Good Farm Trust. High Street, Hoddesdon, Herts, EN11 8EX. The Trustees of the Harold Good Farm Trust. Address as above. 	 Not stated. Assumed to be Dorewards Hall, Braintree. Definitive Map Sheets: TL72NE, SE. Grid reference:- 576349, 225323. 	To admit to public footpaths only.	Braintree (unparished).	00/00/00	The document states that the land lies in the district of Braintree.	link	
C/PW 488	806	02/04/12	 Michael Harrison, a Trustee of the Harold Good Farm Trust, authorised representative of Michael Harrison, Neil Meadows and Stuart Richie, Trustees of the Harold Good Farm Trust. Address not stated. The Trustees of the Harold Good Farm 	 Not stated. Assumed to be Dorewards Hall, Braintree. Definitive Map Sheets: TL72NE, SE. Grid reference:- 576349, 225323. 	To confirm the deposit of a statement and plans on 09/03/12; to admit to no additional public rights of way since.	Braintree (unparished).	00/00/00	The document states that the land lies in the District of Braintree.	link	

Statutory Declaration d 02/05/12 and plan.	ated
Statement da 14/03/12 and plans.	
Statutory Declaration d 28/03/12 and plans.	

Page 239 of 308

			<u> </u>			1			
			Trust. Address not stated.						
C/PW 489	782	05/01/12	1. Clive Richard Sherliker, General Manager of Group Estates acting as Agent for Brett Aggregates Ltd. 150 Aldersgate Street, London, EC1A 4AB. 2. Brett Aggregates Ltd. Address as above.	1. Land at Henham Road, Elsenham, Nr. Bishop's Stortford, Essex, CM22 6DJ. 2. Definitive Map Sheets: TL52NW, NE. Grid references:- 555433, 266814 554426, 226815; 554426, 226815; 554485, 226750; 554485, 226753; 554480, 226745; 554755, 225835.	To admit to public footpaths and public bridleways only.	Elsenham; Henham.	00/00/00	One appropriate parish - Henham - not stated. The document refers to bridleways but none are shown on the accompanying plan. The landholding comprises seven parcels.	link
C/PW 490	786	16/01/12	1. Richard John Carter, Ann Mary Patricia Carter. Manor Farm, Sandford Mill Lane, Great Baddow, Chelmsford, CM2 7RT. 2. As above.	 Land on the west side of Helmons Lane, West Hanningfield, Chelmsford. Definitive Map Sheet: TQ79NW. Grid reference:- 522984, 199908. 	To admit to no public rights of way over the land.	West Hanningfield.	00/00/00	The document is undated.	link
C/PW 490	844	23/08/12	 Richard John Carter, Ann Mary Patricia Carter. Address not stated. As above. 	 Land on west side of Helmans Lane, West Hanningfield, Chelmsford. Definitive Map Sheet: TQ79NW. Grid reference:- 522984, 199908. 	To confirm the deposit of a statement and plan on 16/01/12; to admit to no additional public rights of way since.	West Hanningfield.	00/00/00		link
C/PW 491	789	23/01/12	1. Adrian Lott, Director, Parkers of Leicester Limited. 254 Braunstone Lane, Leicester, LE3 3AS. Paul Marriage, Director/Company Secretary, Parkers of Leicester Limited.	 Land at Middlewick Farm, Middlewick, Southminster, Essex, CM0 7JQ. Definitive Map Sheets: TM00SW, TR09NW. Grid reference:- 601687, 199062. 	To admit to public footpaths only.	Dengie; Southminster.	00/00/00	The document is undated. Postcode of landholding stated to be CM0 7SQ in the corresponding Statutory Declaration.	link

Statement da 04/01/12 and plan.	ted
Statement (undated) and plan.	ł
Statutory Declaration d 09/08/12 and plan.	ated
Statement (undated) and plan.	ł

Page 240 of 308

			Address as above. 2. Parkers of Leicester Limited (Company No. 02138495). Address as above.						
C/PW 491	811	24/04/12	 Adrian Lott, Director/Secretary, Parkers of Leicester Limited. Address not stated. Parkers of Leicester Limited (Company No. 02138495). Address not stated. 	 Land at Middlewick Farm, Middlewick, Southminster, Essex, CM0 7SQ. Definitive Map Sheets: TM00SW, TR09NW. Grid reference:- 601687, 199062. 	To confirm the deposit of a statement and plan on 23/01/12; to admit to no additional public rights of way since the statement dated 23/01/12.	Dengie; Southminster.	00/00/00	One appropriate parish - Dengie - not stated. Postcode of landholding stated to be CM0 7JQ in the corresponding Statement.	link
C/PW 492	795	09/02/12	1. James Fairley. Wolves Hall , Wolves Hall Lane, Tendering (<i>sic</i>), Essex, CO16 0DG. 2. As above.	1. Land at Wolves Hall Farm, Tendering (<i>sic</i>). 2. Definitive Map Sheets: TM12NW, NE, SW, SE. Grid references:- 614387, 226409; 614791, 225624; 615963, 224455.	To admit to public footpaths only.	Great Oakley; Tendring.	00/00/00	One appropriate parish - Great Oakley - not stated. The landholding comprises three parcels.	link
C/PW 492	810	12/04/12	1. James Fairley. Wolves Hall, Wolves Hall Lane, Tendring, Essex, CO16 0DG. 2. As above.	1. Land at Wolves Hall Farm, Tendring. 2. Definitive Map Sheets: TM12NW, NE, SW, SE. Grid references:- 614387, 226409; 614791, 225624; 615963, 224455.	To confirm the deposit of a statement and plan on 10/02/12; to admit to no additional public rights of way since.	Great Oakley; Tendring.	00/00/00	One appropriate parish - Great Oakley - not stated. The landholding comprises three parcels.	link
C/PW 493	808	26/03/12	1. Susanna Peake Rendall, Managing Director of Boxford (Suffolk) Farms Limited. Stoke By Nayland Club, Keepers Lane, Leavenheath, Colchester, Essex, CO6 4PZ. 2. Boxford (Suffolk) Farms Limited.	1. Peake Fruit & The Land at Ardleigh. 2. Definitive Map Sheets: TM02NE, TM03SE. Grid references:- 606714, 229626; 606167, 229764.	To admit to no public rights of way over the land.	Ardleigh.	00/00/00	The landholding comprises two parcels.	link

Statutory Declaration da 16/04/12 and plan.	ated
Statement da 13/01/12 and plan.	ted
Statutory Declaration d 19/03/12 and plan.	
Statement da 15/03/12 and plan.	ted

Page 241 of 308

			Address as above.						
C/PW 494	803	19/03/12	1. Francis Nichols. East Wing, Lawford Hall, Manningtree, Essex, CO11 2JX 2. As above.	1. Lawford Hall Farm. 2. Definitive Map Sheet: TM03SE. Grid references:- 608254, 232859; 608739, 232536; 608624, 231866; 608101, 231389.	To admit to public footpaths only.	Dedham; Lawford;	00/00/00	Address of landholding:- Church Hill, Lawford, Manningtree, Essex, CO11 2JX. Grid ref: 087 318. The routes of some paths shown on the plan are not as shown on the Definitive Map. The landholding comprises four parcels.	link
C/PW 495	812	03/05/12	1. Michael Hustwitt. 2 Ivy Cottages, Magdalen Laver, Ongar, Essex, CM5 0EH. 2. As above.	 Land on the west side of The Owls, Pedlars End, Moreton, Ongar, Essex. Definitive Map Sheet: TL50NW. Grid reference:- 552833, 206813. 	To admit to public footpaths only.	Moreton.	00/00/00	Title Number EX742047.	link
C/PW 495	814	10/05/12	1. Michael Hustwitt. 2 Ivy Cottages, Magdalen Laver, Ongar, Essex, CM5 0EH. 2. As above.	 Land on the West Side of The Owls, Pedlers (<i>sic</i>) End, Moreton, Ongar, Essex. Definitive Map Sheet: TL50NW. Grid reference:- 552833, 206813. 	To confirm the deposit of a statement and plan on 26/04/12; to admit to no additional public rights of way since.	Moreton.	00/00/00	Pedlers End is spelt as Pedl a rs End on OS maps.	link
C/PW 496	813	27/04/12	1. Paul Wilkinson, Helen Wilkinson. Brick House Farm, Margaret Roding, Great Dunmow, Essex,	 Brick House Farm, Margaret Roding, Great Dunmow, Essex. Definitive Map Sheet: TL61SW. 	To admit to public footpaths only.	Margaret Roding.	00/00/00	The landholding comprises two parcels.	link

Statement da 14/03/12 and plan.		
Statement da 26/04/12 and plan.	ted	
Statutory Declaration d 04/05/12. No plan deposited.	ated	
Statement da 13/04/12 and plan.	ted	

Page 242 of 308

C/PW 496	821	03/07/12	CM6 1QR. 2. As above. 1. Paul Wilkinson, Helen Wilkinson. Address not stated. 2. As above.	Grid references:- 560991, 211417; 560942, 210786. 1. Brick House Farm, Margaret Roding, Great Dunmow, Essex, CM6 1QR. 2. Definitive Map Sheet: TL61SW. Grid references:- 560991, 211417;	To confirm the deposit of a statement and plan on 27/04/12; to admit to no additional public rights of way since the statement dated	Margaret Roding.	00/00/00	The landholding comprises two parcels.	link
C/PW 497	818	06/06/12	1. W. H. R. Squier, Director, on behalf of A. W. Squier Limited. Little Doggetts, Canewdon, Rochford, Essex. Full name not stated. 2. A. W. Squier Limited. Doggetts, Rochford, Essex, SS4 3RN.	560942, 210786. 1. Doggetts, Rochford, Essex, SS4 3RN. 2. Definitive Map Sheet: TQ89SE. Grid references:- 587552, 194600; 588451, 193450; 587376; 192861; 587900, 191881.	13/04/12. To admit to public footpaths and public bridleways only.	Ashingdon; Canewdon; Rochford; Stambridge.	00/00/00	Appropriate parishes not stated. The landholding comprises four parcels.	link
C/PW 498	819	14/06/12	 J. F. McGlashan, S. E. McGlashan (S. E. Morrow). Full names not stated. Coppins Farm, Alphamstone, Bures, CO8 5HE. As above. 	1. Coppins Farm. 2. Definitive Map Sheets: TL83NE, SE. Grid references:- 587721, 235778; 588225, 235677; 588007, 235133.	To admit to public footpaths only.	Alphamstone.	00/00/00	The accompanying plan serves both Statement and Statutory Declaration. The landholding comprises three parcels.	link
C/PW 498	820	14/06/12	 Susan Evelyn Morrow, J. F. McGlashan. Full name not stated. As above. 	1. Coppins Farm. 2. Definitive Map Sheets: TL83NE, SE. Grid references:- 587721, 235778; 588225, 235677; 588007, 235133.	To confirm the deposit of a statement and plan on an unspecified date; to admit to no additional public rights of way since, other than	Alphamstone.	00/00/00	The accompanying plan serves both Statement and Statutory Declaration. The landholding comprises three parcels.	link

Statutory Declaration d 21/06/12.	ated
Statement da 01/05/12 and plan.	ted
Statement da 22/05/12 and plan.	ted
Statutory Declaration d 22/05/12 and plan.	ated

Page 243 of 308

C/PW 499	824	09/07/12	1. Neil Meadows, an authorised representative of Hugo	1. Waterend Farm. 2. Definitive Map Sheets: TL50NW,	those marked on the plan accompanying this declaration. To admit to public footpaths only.	Bobbingworth; Ongar.	00/00/00	The document is undated. The landholding	link
			Oliver Capel Cure and Edward Roland Capel Cure. 23 Cedar Avenue, Tiptree, CO5 0NR. 2. Hugo Oliver Capel Cure and Edward Roland Capel Cure. Address not stated.	SW. Grid references:- 554206, 204763; 554168, 203789; 554082, 203503.				comprises three parcels.	
C/PW 499	870	17/10/12	 Neil Meadows, an authorised representative of Hugo Oliver Capel Cure and Edward Roland Capel Cure. Address not stated. Hugo Oliver Capel Cure and Edward Roland Capel Cure. Address not stated. 	1. Waterend Farm. 2. Definitive Map Sheets: TL50NW, SW. Grid references:- 554206, 204763; 554168, 203789; 554082, 203503.	To confirm the deposit of a statement and plans on 28/06/12; to admit to no additional public rights of way since.	Bobbingworth; Ongar.	00/00/00	The landholding comprises three parcels.	link
C/PW 500	822	09/07/12	 John Leslie Drewitt, as a Trustee of the Nigel Capel Cure 1964 Settlement, an authorised representative of Richard Frank Wallis, John Leslie Drewitt and Warwick Newbury, Trustees of the Nigel Capel Cure 1964 Settlement. 31 Hill Street, London, W1J 5LS. The Nigel Capel Cure 1964 Settlement. Address not stated. 	1. Bilsdens Farm, Bovinger Hall Farm and Sayers Farm. 2. Definitive Map Sheets: TL50NW, SW. Grid references:- 552031, 205358; 552538, 205461; 553325, 205788; 554001, 205780; 553138, 205196; 552174, 204693; 553130, 204364; 553079, 203584.	To admit to public footpaths and public bridleways only.	Bobbingworth; Ongar; Stanford Rivers.	00/00/00	The landholding comprises eight parcels.	link

Statement (undated) and two plans.	3
Statutory Declaration d 03/10/12 and plans.	
Statement da 28/06/12 and plans.	

Page 244 of 308

C/PW 500	868	17/10/12	 John Leslie Drewitt, as a Trustee of the Nigel Capel Cure 1964 Settlement, an authorised representative of Richard Frank Wallis, John Leslie Drewitt and Warwick John Newbury, Trustees of the Nigel Capel Cure 1964 Settlement. Address not stated. The Nigel Capel Cure 1964 Settlement. Address not stated. 	1. Bilsdens Farm, Bovinger Hall Farm and Sayers Farm. 2. Definitive Map Sheets: TL50NW, SW. Grid references:- 552031, 205358; 552538, 205461; 553325, 205788; 554001, 205780; 553138, 205196; 552174, 204693; 553130, 204364; 553079, 203584.	To confirm the deposit of a statement and plans on 28/06/12; to admit to no additional public rights of way since.	Bobbingworth; Ongar; Stanford Rivers.	00/00/00	The landholding comprises eight parcels.	link
C/PW 501	823	09/07/12	 Rupert Thomas Mead, as a Trustee of the Blake Hall House Trust, an authorised representative of Hugo Oliver Capel Cure, Warwick John Newbury and Rupert Thomas Mead, Trustees of the Blake Hall House Trust. 31 Hill Street, London, W1J 5LS. The Blake Hall House Trust. Address not stated. 	1. Blake Hall. 2. Definitive Map Sheets: TL50NW, SW. Grid reference:- 553724, 205281.	To admit to no public rights of way over the land.	Bobbingworth.	00/00/00		link
C/PW 501	869	17/10/12	1. Rupert Thomas Mead, as a Trustee of the Blake Hall House Trust, an authorised representative of Hugo Oliver Capel Cure, Warwick John Newbury and Rupert Thomas Mead, Trustees of the Blake Hall House Trust. Address not stated. 2. The Blake Hall House Trust. Address not stated.	1. Blake Hall. 2. Definitive Map Sheets: TL50NW, SW. Grid reference:- 553724, 205281.	To confirm the deposit of a statement and plans on 28/06/12; to admit to no additional public rights of way since.	Bobbingworth.	00/00/00		link

Statutory Declaration d 31/08/12 and plans.	two
Statement da 28/06/12 and plans.	
Statutory Declaration d 31/08/12 and plans.	

Page 245 of 308

C/PW 502	826	23/07/12	 Nigel Burke. C/o Strutt & Parker LLP, Coval Hall, Chelmsford, Essex, CM1 2QF. As above. 	1. The Auberies Estate. 2. Definitive Map Sheets: TL83NW, NE, TL84SW, SE. Grid references:- 584743, 240916; 585969, 241025; 584965, 240555; 585679, 240711; 584047, 240603; 585408, 239954; 583776, 239565; 584224, 239604; 585938, 239305.	To admit to public footpaths, public bridleways and public byways only.	Bulmer; Little Henny; Middleton. Part also lies in Suffolk.	00/00/00	The landholding comprises nine parcels.	link
C/PW 503	841	08/08/12	1. J. A. Crowther, the son of John Michael Crowther. Full name not stated. The Granary, Nunnary (<i>sic</i>) St, Castle Hedingham, Essex, CO9 3DR. 2. John Michael Crowther. Address not stated.	1. Land at Castle Hedingham and Sible Hedingham. 2. Definitive Map Sheet: TL73NE. Grid references:- 576720, 236816; 577608, 235875; 577887, 235424. Note: grid references are only stated for identifiable parcels.	To admit to public footpaths, public bridleways, public byways and restricted byways only.	Great Yeldham;	00/00/00	One appropriate parish - Great Yeldham - not stated. The plan accompanying this Statement differs from that for the corresponding Statutory Declaration and appears to be incomplete and inconsistent with the Statement. Public footpaths only are shown on the accompanying plan. Mr J. A. Crowther is acting under a Lasting Power of Attorney dated 29/04/09 for the owner of the land, John Michael Crowther. The landholding appears to comprise more than three	link

Statement da 25/06/12 and plan.		
Statement da 09/0712 and together with copy of a Las Power of Attorney date 29/04/09.	plan a ting	

Page 246 of 308

								narcels	
C/PW 503	845	29/08/12	 John Angus Crowther, the son of John Michael Crowther. The Granary, Nunnery Street, Castle Hedingham. John Michael Crowther. Address not stated. 	 Land at Castle Hedingham and Sible Hedingham. Definitive Map Sheet: TL73SE. Grid references:- 575650, 234740; 575516, 234094. Note: grid references are only stated for identifiable parcels. 	To confirm the deposit of a statement and plan on 06/08/12; to admit to no additional public rights of way since.	Sible Hedingham.	00/00/00	parcels. None of the landholding lies in Castle Hedingham. The plan accompanying this Statutory Declaration differs from that for the corresponding	link
								Statement and appears to be incomplete and inconsistent with the Statement. John Angus Crowther is acting under a Lasting Power of Attorney dated 29/04/09 for the owner of the land, John Michael Crowther. The landholding appears to comprise more than two parcels.	
C/PW 503	874	16/10/12.	 J. A. Crowther, the son of John Michael Crowther. Full name not stated. The Granary, Castle Hedingham, CO9 3DR. John Michael Crowther. Address not stated. 	 Land at Castle Hedingham and Sible Hedingham. Definitive Map Sheet: TL73SE, TL733SW. Grid references:- 576737, 236877; 576249, 236377; 574920, 233961. Note: grid references are only stated for identifiable parcels. 	To admit to public footpaths, public bridleways, public byways and restricted byways only.	Great Yeldham; Sible Hedingham. Toppesfield.	00/00/00	Two appropriate parishes - Great Yeldham and Toppesfield - not stated. No landholding within Castle Hedingham is depicted on the plan. The plan accompanying this Statement appears to be incomplete and inconsistent with the Statement.	link

Statutory Declaration d 27/07/12 and plan.	ated
Statement da 01/09/12 and	
plans.	

Page 247 of 308

_	T	The second se			1	1	1	r		1
									One public footpath only is depicted on the accompanying plans. Mr J. A. Crowther is acting under a Lasting Power of Attorney dated 29/04/09 for the owner of the land, John Michael Crowther. The landholding appears to comprise more than three parcels.	
	C/PW 504	827	30/07/12	1. Gwendolin Frances Lyons. Hole Farm, Stansted, Essex, CM24 8TJ. 2. As above.	1. Hole Farm and Bentfield Bury Farm. 2. Definitive Map Sheets: TL42NE, SE, TL52NW, SW. Grid references:- 550120, 226548; 549786, 225461; 550370, 225157.	To admit to public footpaths, public bridleways and public byways only.	Manuden; Stansted Mountfitchet.	00/00/00	No byways are shown within the landholding on the accompanying plan. The accompanying plan serves both Statement and Statutory Declaration. The landholding comprises three parcels.	link
	C/PW 504	828	30/07/12	 Gwendolin Frances Lyons. Address not stated. As above. 	1. Hole Farm and Bentfield Bury Farm. 2. Definitive Map Sheets: TL42NE, SE, TL52NW, SW. Grid references:- 550120, 226548; 549786, 225461; 550370, 225157.	To confirm the deposit of a statement and plan with this statutory declaration; to admit to no additional public rights of way.	Manuden; Stansted Mountfitchet.	00/00/00	Appropriate parishes not stated. No byways are shown within the landholding on the accompanying plan. The accompanying plan serves both Statement and Statutory	link

Statement da 17/03/11 and plan.	ted
Statutory Declaration da 17/03/11 and plan.	ated

Page 248 of 308

		_					-		
								Declaration. The landholding comprises three parcels.	
C/PW 505	829	30/07/12	1. Annabel Helen Sullivan. Hole Farm, Stansted, Essex, CM24 8TJ. 2. As above.	1. Saven End Farm. 2. Definitive Map Sheet: TL42NE Grid reference:- 547721, 225311.	To admit to public footpaths, public bridleways and public byways only.	Farnham.	00/00/00	No bridleways or byways are shown within the landholding on the accompanying plan. The accompanying plan serves both Statement and Statutory Declaration.	link
C/PW 505	830	30/07/12	 Annabel Helen Sullivan. Address not stated. As above. 	1. Saven End Farm. 2. Definitive Map Sheet: TL42NE Grid reference:- 547721, 225311.	To confirm the deposit of a statement and plan with this statutory declaration; to admit to no additional public rights of way.	Farnham.	00/00/00	Appropriate parish not stated. No bridleways or byways are shown within the landholding on the accompanying plan. The accompanying plan serves both Statement and Statutory Declaration.	link
C/PW 506	831	30/07/12	 Kate Victoria Barham. Hole Farm, Stansted, Essex, CM24 8TJ. As above. 	1. Battles Hall Farm. 2. Definitive Map Sheet: TL42NE. Grid references:- 547523, 227657; 547514, 227566.	To admit to public footpaths, public bridleways and public byways only.	Manuden.	00/00/00	No bridleways or byways are shown within the landholding on the accompanying plan. The accompanying plan serves both Statement and Statutory Declaration. The landholding comprises two parcels.	link

Statement da 13/03/11 and plan.	ted
Statutory Declaration d 13/03/11 and plan.	
Statement da 03/02/12 and plan.	ted

Page 249 of 308

			1						
C/PW 506	832	30/07/12	 Kate Victoria Barham. Address not stated. As above. 	1. Battles Hall Farm. 2. Definitive Map Sheet: TL42NE. Grid references:- 547523, 227657; 547514, 227566.	To confirm the deposit of a statement and plan with this statutory declaration; to admit to no additional public rights of way.	Manuden.	00/00/00	Appropriate parish not stated. No bridleways or byways are shown within the landholding on the accompanying plan. The accompanying plan serves both Statement and Statutory Declaration. The landholding comprises two parcels.	link
C/PW 507	833	30/07/12	 Mrs L. A. Murphy on behalf of The Battlement Trustees (T. C. H. Lyons, Mrs G. F. Lyons, Mrs L. A. Murphy and Mrs S. R. Blaker). Full names not stated. Farnham Hall, Farnham Green, Bishop's Stortford, Herts, CM23 1HN. The Battlement Trustees (T. C. H. Lyons, Mrs G. F. Lyons, Mrs L. A. Murphy and Mrs S. R. Blaker). Full names not stated. Address as above. 	1. The Battlement Estate. 2. Definitive Map Sheets: TL42NE, SE, TL52NW, SW. Grid references:- Battles Hall Farm 547426, 228087; 547147, 227408; 548193, 227433; 548412, 227644; 548504, 227132; Pinchpools Farm 548501, 228064; 549054, 227962; 549519, 227370; Cock Farm 548397, 226392; 548924, 226027; 549318, 226353; 549313, 225666; Green Farm 550782, 226089; 550416, 224955; 550345, 224153.	To admit to public footpaths, public bridleways and public byways only.	Berden; Ugley; Stansted Mountfitchet.	00/00/00	The accompanying plans serve both Statement and Statutory Declaration. The landholding comprises fifteen parcels.	link
C/PW 507	834	30/07/12	1. Mrs L. A. Murphy. Full name not stated. Address not stated. 2. T. C. H. Lyons, Mrs G. F. Lyons, Mrs L. A.	 The Battlement Estate. Definitive Map Sheets: TL42NE, SE, TL52NW, SW. 	To confirm the deposit of a statement and four plans with this statutory	Manuden; Berden; Ugley; Stansted Mountfitchet.	00/00/00	The accompanying plans serve both Statement and Statutory	link

Statutory Declaration dated 03/02/12 and plan.
Statement dated 16/07/12 and four plans, marked "BATTLES HALL FARM", "PINCHPOOLS FARM", "GREEN FARM" and "COCK FARM" respectively.
Statutory Declaration dated 16/07/12 and four plans, marked "BATTLES HALL

Page 250 of 308

C/PW 507	835	30/07/12	Murphy and Mrs S. R. Blaker, the Trustees of The Battlement Trust. Full names not stated. Address not stated. 1. Mrs S. R. Blaker on behalf of The Battlement Trustees (T. C. H. Lyons, Mrs G. F. Lyons, Mrs L. A. Murphy and Mrs S. R. Blaker).	Grid references:- Battles Hall Farm 547426, 228087; 547147, 227408; 548193, 227433; 548412, 227644; 548504, 227132; Pinchpools Farm 548501, 228064; 549054, 227962; 549519, 227370; Cock Farm 548397, 226392; 548924, 226027; 549318, 226353; 549313, 225666; Green Farm 550782, 226089; 550416, 224955; 550345, 224153. 1. The Battlement Estate. 2. Definitive Map Sheets: TL42NE, SE, TL52NW, SW. Grid references:-	declaration; to admit to no additional public rights of way.	Manuden; Berden; Ugley; Stansted Mountfitchet.	00/00/00	Declaration. The landholding comprises fifteen parcels.	link
0/01/ 507	826	20/07/12	C/o Hole Farm, Stansted, Essex, CM24 8TJ. 2. The Battlement Trustees (T. C. H. Lyons, Mrs G. F. Lyons, Mrs L. A. Murphy and Mrs S. R. Blaker). Full names not stated. Address as above.	547426, 228087; 547147, 227408; 548193, 227433; 548412, 227644; 548504, 227132; Pinchpools Farm 548501, 228064; 549054, 227962; 549519, 227370; Cock Farm 548397, 226392; 548924, 226027; 549318, 226353; 549313, 225666; Green Farm 550782, 226089; 550416, 224955; 550345, 224153.		Monudoni	00/00/00	catalogued under C/PW 510. The landholding comprises fifteen parcels.	link
C/PW 507	836	30/07/12	1. Mrs S. R. Blaker on behalf of T. C. H. Lyons, Mrs G. F. Lyons, Mrs L. A. Murphy and Mrs S.	 The Battlement Estate. Definitive Map Sheets: TL42NE, SE, 	To confirm the deposit of a statement and four plans with	Manuden; Berden; Ugley; Stansted	00/00/00	The accompanying plans serve both Statement and	link

FARM", "PINCHPOOLS FARM", "GREE FARM" and "COCK FARM" respectively.	
Statement dated 08/01/12 and fo plans, marked "GREEN FARM "PINCHPOOLS FARM", "BATTLES HAL FARM" and "COCK FARM" respectively.	ur ",
Statutory Declaration date 08/01/12 and fo plans, marked	

Page 251 of 308

			R. Blaker, the Trustees of the Battlement Trust. Full names not stated. Address not stated. 2. T. C. H. Lyons, Mrs G. F. Lyons, Mrs L. A. Murphy and Mrs S. R. Blaker, the Trustees of The Battlement Trust. Full names not stated. Address not stated.	TL52NW, SW. Grid references:- Battles Hall Farm 547426, 228087; 547147, 227408; 548193, 227433; 548412, 227644; 548504, 227132; Pinchpools Farm 548501, 228064; 549054, 227962; 549519, 227370; Cock Farm 548397, 226392; 548924, 226027; 549318, 226353; 549313, 225666; Green Farm 550782, 226089; 550416, 224955; 550345, 224153.	this statutory declaration; to admit to no additional public rights of way.	Mountfitchet.		Statutory Declaration. Previously catalogued under C/PW 510. The landholding comprises fifteen parcels.	
C/PW 507	837	30/07/12	 Mrs G. F. Lyons on behalf of The Battlement Trustees (T. C. H. Lyons, Mrs G. F. Lyons, Mrs L. A. Murphy and Mrs S. R. Blaker). Full names not stated. Hole Farm, Stansted, Essex, CM24 8TJ. The Battlement Trustees (T. C. H. Lyons, Mrs G. F. Lyons, Mrs L. A. Murphy and Mrs S. R. Blaker). Full names not stated. Address as above. 	1. The Battlement Estate. 2. Definitive Map Sheets: TL42NE, SE, TL52NW, SW. Grid references:- Battles Hall Farm 547426, 228087; 547147, 227408; 548193, 227433; 548412, 227644; 548504, 227132; Pinchpools Farm 548501, 228064; 549054, 227962; 549519, 227370; Cock Farm 548397, 226392; 548924, 226027; 549318, 226353; 549313, 225666; Green Farm 550782, 226089; 550416, 224955; 550345, 224153.	To admit to public footpaths, public bridleways and public byways only.	Manuden; Berden; Ugley; Stansted Mountfitchet.	00/00/00	The accompanying plans serve both Statement and Statutory Declaration Previously catalogued under C/PW 515. The landholding comprises fifteen parcels.	link

"GREE "PINCH FARM" "BATTL FARM" "COCK respect	IPOOI ES Hi and FARN ively.	-S ALL 1″
Statem 16/07/1 plans, r "GREE "PINCH FARM" "BATTL FARM" "COCK respect	2 and marked N FAF IPOOL , ES H/ and FARM	four d RM", _S ALL

Page 252 of 308

C/PW 507	838	30/07/12	 Mrs G. F. Lyons on behalf of T. C. H. Lyons, Mrs G. F. Lyons, Mrs L. A. Murphy and Mrs S. R. Blaker, the Trustees of The Battlement Trust. Full names not stated. Address not stated. T. C. H. Lyons, Mrs G. F. Lyons, Mrs L. A. Murphy and Mrs S. R. Blaker, the Trustees of The Battlement Trust. Full names not stated. Address not stated. 	1. The Battlement Estate. 2. Definitive Map Sheets: TL42NE, SE, TL52NW, SW. Grid references:- Battles Hall Farm 547426, 228087; 547147, 227408; 548193, 227433; 548412, 227644; 548504, 227132; Pinchpools Farm 548501, 228064; 549054, 227962; 549519, 227370; Cock Farm 548397, 226392; 548924, 226027; 549318, 226353; 549313, 225666; Green Farm 550782, 226089; 550416, 224955; 550345, 224153.	To confirm the deposit of a statement and four plans with this statutory declaration; to admit to no additional public rights of way.	Manuden; Berden; Ugley; Stansted Mountfitchet.	00/00/00	The accompanying plans serve both Statement and Statutory Declaration. Previously catalogued under C/PW 515. The landholding comprises fifteen parcels.	link
C/PW 507	839	30/07/12	 T. C. H. Lyons on behalf of The Battlement Trustees (T. C. H. Lyons, Mrs G. F. Lyons, Mrs L. A. Murphy and Mrs S. R. Blaker). Full names not stated. Hole Farm, Stansted, Essex, CM24 8TJ. The Battlement Trustees (T. C. H. Lyons, Mrs G. F. Lyons, Mrs L. A. Murphy and Mrs S. R. Blaker). Full names not stated. Address as above. 	1. The Battlement Estate. 2. Definitive Map Sheets: TL42NE, SE, TL52NW, SW. Grid references:- Battles Hall Farm 547426, 228087; 547147, 227408; 548193, 227433; 548412, 227644; 548504, 227132; Pinchpools Farm 548501, 228064; 549054, 227962; 549519, 227370; Cock Farm 548397, 226392; 548924, 226027; 549318, 226353; 549313, 225666; Green Farm 550782, 226089; 550416, 224955; 550345, 224153.	To admit to public footpaths, public bridleways and public byways only.	Berden; Manuden; Stansted Mountfitchet; Ugley.	00/00/00	The accompanying plans serve both Statement and Statutory Declaration Previously catalogued under C/PW 516. The landholding comprises fifteen parcels.	link

Statutory Declaration dated 16/07/12 and four plans, marked "GREEN FARM", "PINCHPOOLS FARM", "BATTLES HALL FARM" and "COCK FARM" respectively.
Statement dated 16/07/12 and four plans marked "GREEN FARM", "PINCHPOOLS FARM", "BATTLES HALL FARM" and "COCK FARM" respectively.

Page 253 of 308

C/PW 507	840	30/07/12	1. T. C. H. Lyons on behalf of T. C. H. Lyons, Mrs G. F. Lyons, Mrs L. A. Murphy and Mrs S.	 The Battlement Estate. Definitive Map Sheets: TL42NE, SE, 	To confirm the deposit of a statement and four plans with	Berden; Manuden; Stansted Mountfitchet;	00/00/00	The accompanying plans serve both Statement and	link
			R. Blaker, the Trustees of The Battlement Trust. Full names not stated. Address not stated. 2. T. C. H. Lyons, Mrs G. F. Lyons, Mrs L. A. Murphy and Mrs S. R. Blaker, the Trustees of The Battlement Trust. Full names not stated. Address not stated.	TL52NW, SW. Grid references:- Battles Hall Farm 547426, 228087; 547147, 227408; 548193, 227433; 548412, 227644; 548504, 227132; Pinchpools Farm 548501, 228064; 549054, 227962; 549519, 227370; Cock Farm 548397, 226392; 548924, 226027; 549318, 226353; 549313, 225666; Green Farm 550782, 226089; 550416, 224955; 550345, 224153.	this statutory declaration; to admit to no additional public rights of way.	Ugley.		Statutory Declaration. Previously catalogued under C/PW 516. The landholding comprises fifteen parcels.	
C/PW 508	855	10/09/12	 Vincent Douglas Titchmarsh, Director of Silverbrook Estates Limited. 7 Hill Street, Douglas, Isle of Man. Silverbrook Estates Limited. Address as above. 	 Land to the east and west of the Mere, Walton on the Naze Essex. Definitive Map Sheet: TM22SE. Grid reference:- 625320, 221910. 	To admit to a public footpath only.	Frinton and Walton.	00/00/00	Appropriate parish not stated.	link
C/PW 508	856	10/09/12	 Vincent Douglas Titchmarsh, Director of Silverbrook Estates Limited. Hill Street, Isle of Man. Silverbrook Estates Limited. Address as above. 	 Land to the east and west of the Mere, Walton on the Naze Essex. Definitive Map Sheet: TM22SE. Grid reference:- 625320, 221910. 	To confirm the deposit of a statement and plan on 04/09/12; to admit to no additional public rights of way since.	Frinton and Walton.	00/00/00	Appropriate parish not stated.	link

Statutory Declaration d 16/07/12 and plans marked "GREEN FAR "PINCHPOOL FARM", "BATTLES H/ FARM" and "COCK FARM"	four RM", _S ALL
Statement da 04/09/12 and plan.	ted
Statutory Declaration d 05/09/12 and plan.	ated

Page 254 of 308

C/PW 509	847	29/05/12	1. Paul John Tallowin, Samantha Jane Tallowin. Chigborough Farm, Heybridge, Maldon, Essex, CM9 4RE; David John Weston. Frame Farm, Beckingham Road, Tolleshunt D`arcy, Maldon, Essex, CM9 8EJ. 2. As above.	 Land on the north side of Beckingham Road, Tolleshunt D`arcy, Maldon, Essex. Definitive Map Sheet: TL91SW. Grid reference:- 592194, 211676. 	To admit to one public footpath (Footpath 3, Tolleshunt D`Arcy) only.	Tolleshunt D`Arcy.	00/00/00		link	35
C/PW 509	851	03/08/12	 Paul John Tallowin, Samantha Jane Tallowin. Chigborough Farm, Heybridge, Maldon, Essex, CM9 4RE; David John Weston. Frame Farm, Beckingham Road, Tolleshunt D`arcy, Maldon, Essex, CM9 8EJ. As above. 	 Land on the north side of Beckingham Road, Tolleshunt D`arcy, Maldon, Essex. Definitive Map Sheet: TL91SW. Grid reference:- 592194, 211676. 	To confirm the deposit of a statement and plan on 29/05/12; to admit to no additional public rights of way since.	Tolleshunt D`Arcy.	00/00/00		link	
<mark>C/PW 510</mark>	<mark>835</mark>							Now catalogued under C/PW 507.		
C/PW 510	<mark>836</mark>							Now catalogued under C/PW 507.		Ť
C/PW 511	846	03/08/12	 Paul John Tallowin, Samantha Jane Tallowin. Chigborough Farm, Heybridge, Maldon, Essex, CM9 4RE. As above. 	1. Land at Chigborough Farm, Heybridge, Maldon, Essex, CM9 4RE. 2. Definitive Map Sheet: TL80NE. Grid references:- 587452, 208948; 587498, 208266; 587826, 208212; 587823, 207864.	To admit to two public footpaths (Footpaths 29, Heybridge and 15, Little Totham) only.	Great Totham; Heybridge; Little Totham.	00/00/00	Two appropriate parishes - Great Totham and Little Totham - not stated. The landholding comprises four parcels.	link	

Statement da 30/04/12 and plan.	ted
Statutory Declaration d 23/07/12.	ated
Statement da 30/04/12 and plan.	ted

Page 255 of 308

		1				1		1	
C/PW 511	850	03/08/12	 Paul John Tallowin, Samantha Jane Tallowin. Chigborough Farm, Heybridge, Maldon, Essex, CM9 4RE. As above. 	1. Land at Chigborough Farm, Heybridge, Maldon, Essex, CM9 4RE. 2. Definitive Map Sheet: TL80NE. Grid references:- 587452, 208948; 587498, 208266; 587826, 208212; 587823, 207864.	To confirm the deposit of a statement and plan on 29/05/12; to admit to no additional public rights of way since.	Great Totham; Heybridge; Little Totham.	00/00/00	Two appropriate parishes - Great Totham and Little Totham - not stated. The landholding comprises four parcels.	link
C/PW 512	848	03/08/12	 David John Weston, Patricia Anne Weston. Frame Farm, Beckingham Road, Tolleshunt D`arcy, Maldon, Essex, CM9 8EJ. As above. 	1. Land at Little London Farm, Little Totham, Maldon, Essex, CM9 8LX. 2. Definitive Map Sheets: TL80NE, TL81SE. Grid references:- 588966, 209820; 588801, 209449.	To admit to two public footpaths (Footpaths 1, Goldhanger and 10, Little Totham) only.	Goldhanger; Little Totham.	00/00/00	One appropriate parish - Goldhanger - not stated. The landholding comprises two parcels.	link
C/PW 512	852	03/08/12	1. David John Weston, Patricia Anne Weston. Frame Farm, Beckingham Road, Tolleshunt D`arcy, Maldon, Essex, CM9 8EJ. 2. As above.	1. Land at Little London Farm, Little Totham, Maldon, Essex, CM9 8LX. 2. Definitive Map Sheets: TL80NE, TL81SE. Grid references:- 588966, 209820; 588801, 209449.	To confirm the deposit of a statement and plan on 29/05/12; to admit to no additional public rights of way since.	Goldhanger ; Little Totham.	00/00/00	One appropriate parish - Goldhanger - not stated. The landholding comprises two parcels.	link
C/PW 513	854	06/09/12	1. David Cutler. Melford Place Farm, Little St Marys, Long Melford, Sudbury, Suffolk, CO10 9LG. 2. As above.	1. Land at Liston. 2. Definitive Map Sheets: TL84NE, SE. Grid references:- 585290, 245183; 585780, 244703.	To admit to public footpaths only.	Liston.	00/00/00	The signature on the document has not been witnessed. The landholding comprises two parcels.	link
C/PW 513	876	12/11/12	1. David Cutler. Melford Place Farm, Little St Marys, Long Melford,	 Land at Liston. Definitive Map Sheets: TL84NE, SE. Grid references:- 	To confirm the deposit of a statement and plan on 06/09/12;	Liston.	00/00/00	The landholding comprises two parcels.	link

Statutory Declaration d 23/07/12 and plan.	
Statement da 30/04/12 and plan.	ted
Statutory Declaration d 23/07/12.	ated
Statement da 02/05/12 and plan.	ted
Statutory Declaration da 30/10/12 and plan.	ated

Page 256 of 308

			Sudbury, Suffolk, CO10 9LG. 2. As above.	585290, 245183; 585780, 244703.	to admit to no additional public rights of way since.				
C/PW 514	849	03/08/12	1. David John Weston, Patricia Anne Weston. Frame Farm, Beckingham Road, Tolleshunt D`arcy, Maldon, Essex, CM9 8EJ. 2. As above.	1. Land at Frame Farm, Tolleshunt D`Arcy, Maldon, Essex, CM9 8EJ. 2. Definitive Map Sheet: TL91SW. Grid references:- 591482, 211884; 592133, 211504.	To admit to two public footpaths (Footpaths 3 and 4, Tolleshunt D`Arcy) only.	Tolleshunt D`Arcy; Tolleshunt Major.	00/00/00	One appropriate parish - Tolleshunt Major - not stated. The landholding comprises two parcels.	link
C/PW 514	853	03/08/12	1. David John Weston, Patricia Anne Weston. Frame Farm, Beckingham Road, Tolleshunt D`arcy, Maldon, Essex, CM9 8EJ. 2. As above.	1. Land at Frame Farm, Tolleshunt D`Arcy, Maldon, Essex, CM9 8EJ. 2. Definitive Map Sheet: TL91SW. Grid references:- 591482, 211884; 592133, 211504.	To confirm the deposit of a statement and plan on 29/05/12; to admit to no additional public rights of way since.	Tolleshunt D`Arcy. Tolleshunt Major.	00/00/00	One appropriate parish - Tolleshunt Major - not stated. The landholding comprises two parcels.	link
C/PW 515	<mark>837</mark>							Now catalogued under C/PW 507.	
C/PW 515	<mark>838</mark>							Now catalogued under C/PW 507.	
C/PW 516	<mark>839</mark>							Now catalogued under C/PW 507.	
C/PW 516	<mark>840</mark>							Now catalogued under C/PW 507.	
C/PW 517	866	15/10/12	 A Director of Croudace Strategic Limited. Name not stated. Croudace House, Tupwood Lane, Caterham, Surrey, CR3 6XQ. Croudace Strategic Limited. Address as above. 	 Land adjoining Old Pastures, Stonards Hill, Epping. Definitive Map Sheet: TL40SE. Grid reference:- 546862, 202415 	To admit to no public rights of way over the land.	Epping.	00/00/00	The depositor has not stated their name and their signature is indecipherable.	link

Statement da 30/04/12 and plan.	ted
Statutory Declaration d 23/07/12 and plan.	ated
Statement da 10/10/12 and plan.	ted

Page 257 of 308

C/PW 518	861	01/10/12	1. Lindsay James Blyth. 56 Second Avenue, Frinton-on-Sea, Essex, CO13 9LX; Margaret Lorna Walshaw. The Farm, 16 Kirby Road, Walton-on-the-Naze, Essex. 2. As above.	1. The Farm, Kirby Road, Walton-on-the- Naze. 2. Definitive Map Sheets: TM22SW, SE. Grid references:- 624769, 222837; 624195, 221824.	To admit to no public rights of way over the land.	Frinton and Walton.	00/00/00	Appropriate parish not stated. Title Number 843535. The landholding comprises two parcels.	link
C/PW 518	879	16/11/12	 Lindsay James Blyth. Address not stated. Margaret Lorna Walshaw, Lindsay James Blyth. Address not stated. 	 The Farm, Kirby Road, Walton-on-the- Naze. Definitive Map Sheets: TM22SW, SE. Grid references:- 624769, 222837; 624195, 221824. 	To confirm the deposit of a statement and plan on 01/10/12; to admit to no additional public rights of way since.	Frinton and Walton.	00/00/00	Appropriate parish not stated. Title Number 843535. The landholding comprises two parcels.	link
C/PW 518	880	16/11/12	 Margaret Lorna Walshaw. Address not stated. Lindsay James Blyth, Margaret Lorna Walshaw. Address not stated. 	 The Farm, Kirby Road, Walton-on-the- Naze. Definitive Map Sheets: TM22SW, SE. Grid references:- 624769, 222837; 624195, 221824. 	To confirm the deposit of a statement and plan on 01/10/12; to admit to no additional public rights of way since.	Frinton and Walton.	00/00/00	Appropriate parish not stated. Title Number 843535. The landholding comprises two parcels.	00/00/00
C/PW 519	860	01/10/12	1. Lindsay James Blyth. 56 Second Avenue, Frinton-on-Sea, Essex, CO13 9LX; Margaret Lorna Walshaw. The Farm,16 Kirby Road, Walton-on-the-Naze, Essex. 2. As above.	1. Land on the North Side of Kirby Road, Walton-on-the-Naze. 2. Definitive Map Sheet: TM22SW. Grid reference:- 624171, 222370.	To admit to no public rights of way over the land.	Frinton and Walton.	00/00/00	Appropriate parish not stated. Title Number 843572.	link
C/PW 519	877	16/11/12	 Lindsay James Blyth. Address not stated. Margaret Lorna Walshaw; Lindsay James Blyth. 	 Land on the North Side of Kirby Road, Walton-on-the-Naze. Definitive Map Sheet: TM22SW. 	To confirm the deposit of a statement and plan on 01/10/12; to admit to no	Frinton and Walton.	00/00/00	Appropriate parish not stated. Title Number 843572.	link

Statement da 27/09/12 and plan.	ted
Statutory Declaration da 13/11/12 and plan.	ated
Statutory Declaration da 13/11/12 and plan.	ated
Statement da 27/09/12 and plan.	ted
Statutory Declaration da 13/11/12 and plan.	ated

Page 258 of 308

							-			
			Address not stated.	Grid reference:- 624171, 222370.	additional public rights of way since.					
C/PW 519	878	16/11/12	 Margaret Lorna Walshaw. Address not stated. Lindsay James Blyth; Margaret Lorna Walshaw. Address not stated. 	 Land on the North Side of Kirby Road, Walton-on-the-Naze. Definitive Map Sheet: TM22SW. Grid reference:- 624171, 222370. 	To confirm the deposit of a statement and plan on 01/10/12; to admit to no additional public rights of way since.	Frinton and Walton.	00/00/00	Appropriate parish not stated. Title Number 843572.	link	
C/PW 520	885	31/12/12	1. An unidentified person, a Diocesan Surveyor, on behalf of The Brentwood Roman Catholic Diocese Trustee. Name not stated. Cathedral House, Ingrave Road, Brentwood, Essex, CM15 8AT. Name not stated. 2. The Brentwood Roman Catholic Diocese Trustee. Address as above.	1. Foots Farm. 2. Definitive Map Sheets: TQ69SE, TQ79SW. Grid references:- 569393, 192670; 569512, 192889.	To admit to public footpaths only.	Great Burstead and South Green.	00/00/00	Appropriate parish not stated. The depositor has not stated their name and their signature is indecipherable. The location of Foots Farm is stated to be Billericay, Essex on the cover page of the Statement. The landholding comprises two parcels.	00/00/00	
C/PW 520	902	08/04/13	1. Thomas Francis Hazell King, the Diocesan Surveyor for the Brentwood Roman Catholic Diocese Trustee. Cathedral House, Ingrave Road, Brentwood, Essex, CM15 8AT. 2. The Brentwood Roman Catholic Diocese Trustee. Address as above.	 Foots Farm, Southend Road, Billericay. Definitive Map Sheets: TQ69SE, TQ79SW. Grid references:- 569393, 192670; 569512, 192889. 	To confirm the deposit of a statement and plan whose receipt was confirmed by Essex County Council on 03 January 2013; to admit to no additional public rights of way since the statement dated 12/12/12.	Great Burstead and South Green.	00/00/00	Title Number EX756250. The landholding comprises two parcels.	link	
C/PW 521								No documents are catalogued in Deeds Registry or in ELS List		

Statutory Declaration da 13/11/12 and plan.	ated
Statement da 12/12/12 and plan titled "M/ A".	
Statutory Declaration da 28/02/13 and plan titled "MA A".	

Page 259 of 308

								under C/PW 521.	
C/PW 522	875	29/10/12	1. Inchcape, on behalf of Quendon Properties LLP.Full name not stated. Address not stated. 2. Quendon Properties LLP. Craven House, 16 Northumberland Avenue, London, WC2N 5AP.	1. Land at Newport. 2. Definitive Map Sheet: TL53SW. Grid references:- 551658, 233281; 552278, 232995.	To admit to public footpaths and public bridleways only.	Newport.	00/00/00	The depositor has not stated their name and their signature is indecipherable The landholding comprises two parcels.	link
C/PW 523	897	08/03/13	1. Raymond James Barry, Kathleen Margaret Barry. Hollow Tree House, 4 Horse Pond Close, Great Cornard, Sudbury, Suffolk, CO10 0GY. 2. As above.	1. Land at Henny Road, Lamarsh. 2. Definitive Map Sheet: TL83NE. Grid references:- 589001, 236466; 589466, 236250; 589186, 235906.	To admit to public footpaths only.	Lamarsh.	00/00/00	The landholding comprises three parcels.	link
C/PW 523	912	24/06/13	1. Raymond James Barry, Kathleen Margaret Barry. Hollow Tree House, 4 Horse Pond Close, Great Cornard, Sudbury, Suffolk, CO10 0GY. 2. As above.	1. Land at Henny Road, Lamarsh. 2. Definitive Map Sheet: TL83NE. Grid references:- 589001, 236466; 589466, 236250; 589186, 235906.	To confirm the deposit of a statement and plan on 06/03/13; to admit to no additional public rights of way since.	Lamarsh.	00/00/00	The landholding comprises three parcels.	link
C/PW 524	899	07/12/13	1. Robert Frederick Watts. Lancut House, Lyneham Road, Milton-under- Wychwood, Oxfordshire, OX7 6EW. 2. As above.	 Land to west side of Patching Hall Lane, Chelmsford. Definitive Map Sheet: TL60NE. Grid reference:- 569806, 209376 	To admit to public footpaths only.	Broomfield.	00/00/00	Title Number EX849959. <mark>See also C/PW</mark> 419.	link
C/PW 524	913	15/07/13	1. Robert Frederick Watts.	1. Land on the west side of Patching Hall	To confirm the deposit of a	Broomfield.	00/00/00	Appropriate parish not stated.	link

Statement da 23/10/12 and plan.	ted
Statement da 01/03/13 and plan.	ted
Statutory Declaration d 17/06/13 and plan.	ated
Statement da 05/03/13 and plan.	ted
Statutory Declaration d	ated
2001010110	alou

Page 260 of 308

			Lancut House, Lyneham Road, Milton-under- Wychwood, Oxfordshire, OX7 6EW. 2. As above.	Lane, Chelmsford, Essex. 2. Definitive Map Sheet: TL60NE. Grid reference:- 569806, 209376	statement and plan on 07/03/13; to admit to no additional public rights of way since.			Title Number EX849959. <mark>See also C/PW</mark> <mark>419.</mark>	
C/PW 525	895	05/03/13	1. Susan Rea. Full name not stated. Coldharbour Farm, Little Canfield, Dunmow, Essex, CM6 1TE. Carol S. A. Wooding. Full name not stated. Maynards, Little Canfield, Dunmow, Essex, CM6 1SP. 2. As above.	1. Little Canfield Hall. 2. Definitive Map Sheet: TL52SE. Grid references- 558795, 221796; 558731, 220765.	To admit to public footpaths only.	Little Canfield.	00/00/00	See also C/PW 527 and 534. The landholding comprises two parcels.	link
C/PW 526	892	26/02/13	 Jack Robertson. 9 Cedar Close, Walton-on-the Naze, Essex, CO14 8NJ. As above. 	1. Hipkins Yard. 2. Definitive Map Sheet: TM22SE. Grid reference:- 625351, 221889.	To admit to no public rights of way over the land.	Frinton and Walton.	00/00/00	Appropriate parish not stated. The document states that the land lies in the parish of Walton- on-the Naze. Title Number EX766496.	link
C/PW 527	894	05/03/13	1. A. P. J. Rea. Coldharbour Farm, High Cross Lane West, Little Canfield, Dunmow, Essex, CM6 1TE. Full name not stated. 2. As above.	1 Land adjoining Coldharbour Farm. 2. Definitive Map Sheet: TL51NE. Grid reference:- 559036, 219586.	To admit to public footpaths only.	Little Canfield.	00/00/00	See also C/PW 525 and 534.	link
C/PW 528	904	02/05/13	1. Robert William Kirk, Sally Ann Kirk, John William Kirk. The Lodge, Captains Wood Road, Great Totham, Essex	1. The Lodge, Captains Wood Road, Great Totham, Essex, CM9 8PU. 2. Definitive Map Sheets: TL81SW, SE. Grid reference:-	To admit to no public rights of way over the land.	Great Totham.	00/00/00	The document is undated. The accompanying plan is dated 19/04/13.	link

11/07/13 and plan.	
Statement da 23/02/13 and plan.	
Statement da 25/02/13 and plan.	ted
Statement da 24/02/13 and plan.	ted
Statement (undated) and plan.	ł

Page 261 of 308

r		1					1	1	
			CM9 8PU. 2. As above.	585287, 210754.					
C/PW 528	906	23/05/13	1. Robert William Kirk, Sally Ann Kirk, John William Kirk. The Lodge, Captains Wood Road, Great Totham, Essex CM9 8PU. 2. As above.	1. The Lodge, Captains Wood Road, Great Totham, Essex, CM9 8PU. 2. Definitive Map Sheets: TL81SW, SE. Grid reference:- 585287, 210754.	To confirm the deposit of a statement and plan on 02/05/13; to admit to no additional public rights of way since.	Great Totham.	00/00/00		link
C/PW 529	739	29/11/10	 A. R. Dixon, Director, on behalf of Seaview Holiday Park Limited. Cherry tree Lodge, Colchester, Essex, CO3 4AG. Full name not stated. Seaview Holiday Park Limited. Seaview Avenue, West Mersea, Colchester, Essex, CO5 8DA. 		To admit to public footpaths only.	West Mersea.	00/00/00	Title Number EX475262.	link
C/PW 530	743	07/02/11	1 .Frederick John Kadesh. 304 London Road, Wickford, Essex, SS12 0JZ. 2. As above.	1. Howefield Farm. 2. Definitive Map Sheets: TL50SW, TQ59NW. Grid references:- 550702, 200235, 551002, 199798.	To admit to public footpaths and public bridleways only.	Stapleford Tawney.	00/00/00	No bridleways are shown within the landholding on the accompanying plan although referred to in the document. The landholding comprises two parcels.	link
C/PW 531	763	04/07/11	1. George Lindsey Lennox, Elizabeth Flemming Lennox, Guy Lindsey Lennox. Stacies Farm, Chequers Road, Little Bromley, Manningtree, Essex, CO11 2NG. 2. As above.	 Land adjacent to Harwich Road, Lawford, Manningtree. Definitive Map Sheet: TM03SE. Grid references:- 607830, 230700; 608134, 230330. 	To admit to public footpaths only.	Lawford.	00/00/00	The landholding comprises two parcels.	link

Statutory Declaration d 17/05/13 and plan.	ated
Statement da 26/11/10 and plan.	ted
Statement da 28/01/11 and plan.	ted
Statement da 20/04/11 and plan.	ted

Page 262 of 308

			1		1				
C/PW 532	764	04/07/11	1. George Lindsey Lennox, Elizabeth Flemming Lennox, Guy Lindsey Lennox. Stacies Farm, Chequers Road, Little Bromley, Manningtree, Essex, CO11 2NG. 2. As above.	1. Stacies Farm, Chequers Road, Little Bromley, Manningtree. 2. Definitive Map Sheets: TM12NW, TM13SW. Grid references:- 611593, 231508; 611667, 231289; 611185, 230900; 610953, 230436; 610293, 229725.	To admit to public footpaths only.	Lawford; Little Bromley; Mistley.	00/00/00	Two appropriate parishes - Lawford and Mistley - not stated. The landholding comprises five parcels.	link
C/PW 533	765	04/07/11	1. George Lindsey Lennox, Elizabeth Flemming Lennox, Guy Lindsey Lennox. Stacies Farm, Chequers Road, Little Bromley, Manningtree, Essex, CO11 2NG. 2. As above.	 Land adjacent to Colne Bank Avenue, Colchester. Definitive Map Sheet: TL92NE. Grid references:- 598816, 226259. 598709, 226074. 	To admit to no public rights of way over the land.	Colchester.	00/00/00	The landholding comprises two parcels.	link
C/PW 534	893	05/03/13	1. Susan Rea. Coldharbour Farm, High Cross Lane, Little Canfield, Dunmow, Essex, CM6 1TE. 2. As above.	1. Coldharbour Farm. 2. Definitive Map Sheets: TL51NE, TL52SE. Grid reference:- 558629, 219735.	To admit to public footpaths only.	Little Canfield.	00/00/00	See also C/PW 525 and C/PW 527.	link
C/PW 535	911	19/06/13	1. Simon Charles Knight. Little Fordhams, Church Lane, Ford End, Chelmsford, Essex, CM3 1LH. 2. As above.	 Land on the west side of Church Lane, Ford End, Chelmsford, Essex. Definitive Map Sheet: TL61NE. Grid reference:- 567839, 216780. 	To admit to no public rights of way over the land.	Great Waltham.	00/00/00	Appropriate parish not stated. The document states that the land lies in the parish of Ford End.	link
C/PW 535	919	22/07/13	1. Simon Charles Knight. Little Fordhams,	 Land at Ford End Chelmsford Essex. Definitive Map 	To confirm the deposit of a statement and	Great Waltham.	00/00/00	Appropriate parish not stated.	link

Statutory Declaration d 19/09/13 and	Statement da 14/06/13 and plan.	Statement da 23/02/13 and plan.	Statement da 20/04/11 and plan.	Statement da 20/04/11 and plan.	
ated	ted	ted			

Page 263 of 308

			Church Lane, Ford End, Chelmsford, Essex, CM3 1LH. 2. As above.	Sheet: TL61NE. Grid reference:- 567839, 216780.	plan on 19/06/13; to admit to no additional public rights of way since.				
C/PW 536	905	03/05/13	 An unidentified person on behalf of Mr and Mrs R Radbourne. Name not stated. Bushes, Magdalen Laver, Ongar, Essex, CM5 0DS. Mr and Mrs R Radbourne. Address as above. 	1. Bushes. 2. Definitive Map Sheet: TL50NW. Grid reference:- 552554, 207609.	To admit to public footpaths only.	High Laver; Magdalen Laver; Moreton.	00/00/00	Two appropriate parishes - High Laver and Moreton - not stated. The depositor has not stated their name and their signature is indecipherable. Accompanied by a covering letter dated 22/04/13 from Sworders, Little Hadham.	link
C/PW 537	922	07/08/13	 Richard Knight. Haydens Farm, High Easter, Chelmsford, Essex, CM1 4QU. As above. 	1. Land at Haydens Farm, High Easter, Chelmsford, Essex, CM1 4QU. 2. Definitive Map Sheets: TL61NW, SW. Grid references:- 563170, 214580; 564094, 214918; 564056, 214760.	To admit to public footpaths only.	High Easter.	00/00/00	The landholding comprises three parcels.	link
C/PW 537	923	15/08/13	 Richard Knight. Haydens Farm, High Easter, Chelmsford, Essex, CM1 4QU. As above. 	1. Land at Haydens Farm, High Easter, Chelmsford, Essex, CM1 4QU. 2. Definitive Map Sheets: TL61NW, SW. Grid references:- 563170, 214580; 564094, 214918; 564056, 214760.	To confirm the deposit of a statement and plan on 20/06/13; to admit to no additional public rights of way since.	High Easter.	00/00/00	The original document was sent to ECC in July 2013 but not received. A copy was received by ECC on 15 August 2013. The landholding comprises three parcels.	link
C/PW 538	924	19/08/13	1. Christopher Ewbank, Senior Bursar of St John`s College, Cambridge, on behalf of	1. Ridgewell Hall Farm, Ridgewell. 2. Definitive Map Sheets: TL73NW,	To admit to public footpaths, public bridleways and public byways	Birdbrook; Ridgewell.	00/00/00	One appropriate parish - Ridgewell - not stated.	link

plan.	
Statement da 17/04/13 and plan.	ted
Statement da 14/06/13 and plan.	ted
Statutory Declaration d 04/07/13 and plan.	ated
Statement da 07/08/13 and plans.	

Page 264 of 308

			St John's College, Cambridge. St John's Street, Cambridge. CB2 1TP. 2. The Master Fellows and Scholars of the College of St John the Evangelist in the University of Cambridge. Address as above.	TL74SW. Grid references:- 573125, 241707; 572741, 240994; 574159, 240772; 573877, 240781; 573345, 240231.	only.			The landholding comprises five parcels.	
C/PW 539	925	23/08/13	 Delloula Aouvinti, Manager, Lands Improvement Holdings Colchester S.a.r.I. Societe a Responsabilite Limitee. Boulevard Royal, L-2449 Luxembourg. Lands Improvement Holdings Colchester S.a.r.I. Societe a Responsabilite Limitee. Address as above. 	1. Land at 505 Ipswich Road, Ardleigh, Colchester, Essex, CO4 9HE. 2. Definitive Map Sheet: TM02NW. Grid reference:- 601944, 228212.	To confirm the deposit of a statement and plan on 16/07/12; to admit to no additional public rights of way since.	Ardleigh; Colchester.	00/00/00	One appropriate parish - Colchester - not stated.	link
C/PW 540	927	28/08/13.	 Lindsay James Blyth. Second Avenue, Frinton on Sea, Essex. Margaret Walshaw. The Farm, Kirby Road, Walton on the Naze, Essex. As above. 	 Land at Titchmarsh Marina, Coles Lane, Walton on the Naze, Essex. Definitive Map Sheet: TM22SW. Grid reference:- 624446, 223169. 	To admit to no public rights of way over the land.	Frinton and Walton.	00/00/00	Appropriate parish not stated. The document states that the land lies in the parish of Walton on the Naze.	link
C/PW 541	934	27/09/13	1. Timothy Marett Sills and Timothy Sills on behalf of Tayvin 91 Limited. Whites Farm, Helions Bumpstead, Haverhill, Suffolk, CB9 7AB. 2. As above.	1. Helions Farm, Helions Bumpstead, Haverhill, Essex, CB9 7AW, in the parishes of Hempstead and Helions Bumpstead. 2. Definitive Map Sheets: TL63NW, TL64SW, SE Grid references:- 564176, 242054; 564181, 241507; 565489, 241631;	To admit to public footpaths and public bridleways only.	Helions Bumpstead; Hempstead.	00/00/00	The landholding comprises four parcels.	link

Statutory Declaration d 01/08/13 and plan titled "M/ A".	٩P
Statement da 13/08/13 and plan.	ted
Statement da 24/09/13 and plan.	ted

Page 265 of 308

				564526, 240835.						
C/PW 541	937	27/09/13	 Timothy Marett Sills. Whites Farm, Helions Bumpstead, Haverhill, Suffolk, CB9 7AB. As above. 	 Whites Farm, Helions Bumpstead, Haverhill, Suffolk, CB9 7AB, in the parish of Helions Bumpstead. Definitive Map Sheet: TL64SE. Grid references:- 566193, 242701; 566606, 242295. 	To admit to public footpaths only.	Helions Bumpstead.	00/00/00	The landholding comprises two parcels.	link	
C/PW 542	931	19/09/13	1. Mark Sapstead, for and on behalf of AR Pension Trustees Limited, MW House, 1 Penman Way, Grove Park, Enderby, Leicester, LE19 1SY, Jaspal Singh, for and on behalf of AR Pension Trustees Limited, MW House, 1 Penman Way, Grove Park, Enderby, Leicester, LE19 1SY and Nicholas Charles Deterding, Priory House, Langham Road, Field Dalling, Holt, Norfolk, NR25 7LG (as Trustees of the Ashcourt Rowan SIPP re Mr N C Deterding). 2. As above.	1. Land at Peterfields Farm, Gosfield, Halstead, Essex. 2. Definitive Map Sheet: TL72NE. Grid reference:- 578768, 228044.	To admit to no public rights of way over the land.	Braintree; Gosfield.	00/00/00	One appropriate parish - Braintree - not stated. Title Number EX862884.	link	
C/PW 542	946	30/09/13	1. Jaspal Singh, for and on behalf of AR Pension Trustees Limited, MW House, 1 Penman Way, Grove Park, Enderby, Leicester, LE19 1SY, Mark Sapstead, for and on behalf of AR Pension Trustees Limited, address as above, Nicholas Charles Deterding, Priory House, Langham Road,	 Land at Peterfields Farm, Gosfield, Halstead, Essex. Definitive Map Sheet: TL72NE. Grid reference:- 578768, 228044. 	To confirm the deposit of a statement and plan on 19/09/13; to admit to no additional public rights of way since.	Braintree; Gosfield.	00/00/00	One appropriate parish - Braintree - not stated. Title Number EX862884.	link	

Statement da 24/09/13 and plan.	ted
Statement da 13/09/13 and plan.	ted
Statutory Declaration d 30/09/13 and plan marked "Exhibit ARPT	

Page 266 of 308

			Field Dalling, Holt, Norfolk, NR25 7LG (as Trustees of the Ashcourt Rowan SIPP re Mr N C Deterding). 2. AR Pension Trustees Limited and Nicholas Charles Deterding (as Trustees of the Ashcourt Rowan SIPP re Mr N C Deterding). Addresses as above.						
C/PW 543	930	19/09/13	1. Nicholas Charles Deterding. Priory House, Langham Road, Field Dalling, Holt, Norfolk, NR25 7LG. 2. As above.	 Land at Peterfields and Boultwoods Farm, Braintree, Essex. Definitive Map Sheet: TL72NE. Grid references:- 578263, 228011; 578505, 228285; 578784, 226960; 579236, 226898. 	To admit to public footpaths and public byways only.	Braintree; Gosfield; Stisted.	00/00/00	Two appropriate parishes - Gosfield and Stisted - not stated. The landholding comprises four parcels.	link
C/PW 543	948	30/09/13	1. Nicholas Charles Deterding. Priory House, Langham Road, Field Dalling, Holt, Norfolk, NR25 7LG. 2. As above.	1. Land at Peterfields and Boultwoods Farm, Braintree, Essex. . Definitive Map Sheet: TL72NE. Grid references:- 578263, 228011; 578505, 228285; 578784, 226960; 579236, 226898.	To confirm the deposit of a statement and plan on 19/09/13; to admit to no additional public rights of way since.	Braintree; Gosfield; Stisted.	00/00/00	Two appropriate parishes - Gosfield and Stisted - not stated. The landholding comprises four parcels.	link
C/PW 544	928	19/09/13	1. Martin John Davies, Legal Services Executive Manager (Regions) for the Environment Agency. Guildbourne House, Chatsworth Road, Worthing, BN11 1LD. 2. Environment Agency. Horizon House, Deanery Road, Bristol, BS1 5AH.	 Land registered at the Land Registry under title number EX57917. Definitive Map Sheet: TL30NE. Grid reference:- 539204, 208972. 	To admit to no public rights of way over the land.	Roydon.	00/00/00	Appropriate parish not stated. Title Number EX579197. Flood Relief Channel to the River Lea.	link

Statement dated 05/08/13 and plan.
Statutory Declaration dated 30/09/13 and plan marked "Exhibit NCD1".
Statement dated 16/09/13 and plan.

Page 267 of 308

· · · · · · · · · · · · · · · · · · ·				ſ	1	ſ		1	
C/PW 545	929	19/09/13	1. Nicholas Charles Deterding. Priory House, Langham Road, Field Dalling, Holt, Norfolk, NR25 7LG. 2. As above.	 Land at Parkgate Farm, Gestingthorpe, Halstead, Essex. Definitive Map Sheet: TL83NW. Grid reference:- 580600, 236882. 	To admit to public footpaths only.	Castle Hedingham; Gestingthorpe.	00/00/00	One appropriate parish - Castle Hedingham - not stated. Title Number EX871646.	link
C/PW 545	947	30/09/13	1. Nicholas Charles Deterding. Priory House, Langham Road, Field Dalling, Holt, Norfolk, NR25 7LG. 2. As above.	 Land at Parkgate Farm, Gestingthorpe, Halstead, Essex. Definitive Map Sheet: TL83NW. Grid reference:- 580600, 236882. 	To confirm the deposit of a statement and plan on 19/09/13; to admit to no additional public rights of way since.	Castle Hedingham; Gestingthorpe.	00/00/00	One appropriate parish - Castle Hedingham - not stated. Title Number EX871646.	link
C/PW 546	932	19/09/13	1. David Barratt, Manor Farm, Great Witchingham, Norwich, Norfolk, NR9 5PG, Jonathan Felix Hugh Ellis, The Old Rectory, Thurning, Dereham, Norfolk, NR20 5QX, Nicholas Charles Deferding, Priory House, Langham Road, Field Dalling, Holt, Norfolk, NR25 7LG, as Trustees of the R J Deterding 1999 Settlement (NCD Fund) Trust. 2. As above.	1. Land at Fowes and Manor Farm, Fowes Lane, Belchamp Otten, Sudbury. 2. Definitive Map Sheets: TL73NE, TL74SE, TL84SW Grid references:- 579409, 240890; 579907, 242117.	To admit to public footpaths and public bridleways only.	Belchamp Otten; Belchamp Walter; Little Yeldham.	00/00/00	Two appropriate parishes - Belchamp Walter and Little Yeldham - not stated. The landholding comprises two parcels.	link
C/PW 546	949	30/09/13	1. Nicholas Charles Deterding as Trustee of the R J Deterding 1999 Settlement (NCD Fund) Trust. Priory House, Langham Road, Field Dalling, Holt,	 Land at Fowes and Manor Farm, Fowes Lane, Belchamp Otten, Sudbury. Definitive Map Sheets: TL73NE, TL74SE, TL84SW Grid references:- 579409, 240890; 	To confirm the deposit of a statement and plan on 19/09/13; to admit to no additional public rights of way since.	Belchamp Otten; Belchamp Walter; Little Yeldham.	00/00/00	Two appropriate parishes - Belchamp Walter and Little Yeldham - not stated. The landholding comprises two parcels.	link

Statement da 05/08/13 and plan.	ted
Statutory Declaration da 30/09/13 and plan marked "NCD1".	
Statement da 05/08/13 and plan.	ted
Statutory Declaration da 30/09/13 and plan marked "RJD1".	ated

Page 268 of 308

			Norfolk, NR25 7LG. 2. The Trustees of the R J Deterding 1999 Settlement (NCD Fund) Trust - Nicholas Charles Deterding, address as above, David Barratt, Manor Farm, Great Witchingham, Norwich, Norfolk, NR9 5PG, Jonathan Felix Hugh Ellis, The Old Rectory, Thurning, Dereham, Norfolk, NR20 5QX.	579907, 242117.						
C/PW 547	936	27/09/13	 Angela Florence Sills. Broadoaks Manor, Thaxted Road, Wimbish, Saffron Walden, Essex, CB10 2XR. As above. 	1. Church Farm, Church Road, Hempstead, Saffron Walden, Essex, CB10 2PA in the parish of Hempstead. 2. Definitive Map Sheets: TL63NW, NE. Grid references:- 563858, 238217; 564916, 238125; 564136, 237654.	To admit to public footpaths, public bridleways and public byways only.	Hempstead.	00/00/00	The landholding comprises three parcels.	link	
C/PW 548	935	27/09/13	 Angela Florence Sills. Broadoaks Manor, Thaxted Road, Wimbish, Saffron Walden, Essex, CB10 2XR. As above. 	 Broadoaks Manor Farm, Thaxted Road, Wimbish, Saffron Walden, Essex, CB10 2XR in the parishes of Thaxted and Wimbish. Definitive Map Sheet: TL53SE. Grid reference:- 559195, 233757. 	To admit to public footpaths only.	Thaxted; Wimbish.	00/00/00		link	
C/PW 549	938	30/09/13	1. Andrew James Pinkerton, Eileen Joyce Pinkerton, James Andrew Pinkerton, Lubards Lodge Farm, Hullbridge Road, Rayleigh, Essex,	 Land shown together and edged in red on the attached plan. Definitive Map Sheet: TQ89SW. Grid reference:- 580648, 192906. 	To admit to public bridleways only.	Rawreth; Rayleigh.	00/00/00		link	

Statement da 24/09/13 and plan.	ted
Statement da 24/09/13 and plan.	ted
Statement da 28/07/13 and plan.	

Page 269 of 308

			SS6 9QG;					
			David Cousin Pinkerton, Pamela Susan					
			Pinkerton,					
			Kingsman Farm House,					
			Pooles Lane,					
			Hullbridge,					
			Essex,					
			SS5 6QB;					
			Rachel Pinkerton					
			Deavers,					
			Lark Rise,					
			Hawkins Close,					
			Cock Clarks,					
			Chelmsford,					
			Essex,					
			CM3 6SP;					
			Amanda Louise Pinkerton,					
			Grey Cott,					
			Front Street,					
			Bramham,					
			Wetherby,					
			West Yorkshire,					
			LS23 6RD.					
			2. As above.					
C/PW 550	915	15/07/13	1. Robert John Stacey.	1. Part of Tinsley	To admit to public	West Hanningfield.	00/00/00	link
			Tinsley Farm,	Farm, Blind Lane,	footpaths only.			
			Blind Lane,	West Hanningfield,				
			West Hanningfield,	Chelmsford, Essex,				
			Chelmsford, Essex,	CM2 8UF. 2. Definitive Map				
			CM2 8UF.	Sheet: TL70SW.				
			2. As above.	Grid reference:-				
			2. As above.	572921, 201023.				
		1	1					

Statement da 08/07/13 and plan.	ted

Page 270 of 308

C/PW 550	942	30/09/13	 Robert John Stacey. Address not stated. As above. 	 Part of Tinsley Farm, Blind Lane, West Hanningfield, Chelmsford, Essex, CM2 8UF. Definitive Map Sheet: TL70SW. Grid reference:- 572921, 201023. 	To confirm the deposit of a statement and plan dated 08/07/13 on 15/07/13; to admit to no additional public rights of way since.	West Hanningfield.	00/00/00	link
C/PW 551	917	15/07/13	1. Peter John Stacey. Jean Mary Stacey. Tinsley Farm Bungalow, Blind Lane, West Hanningfield, Chelmsford, Essex, CM2 8UF. 2. As above.	 Land at Tinsley Farm Blind Lane, West Hanningfield, Chelmsford, Essex, CM2 8UF. Definitive Map Sheet: TL70SW. Grid reference:- 573777, 200968. 	To admit to public footpaths only.	West Hanningfield.	00/00/00	link
C/PW 551	945	30/09/13	 Peter John Stacey. Jean Mary Stacey. Robert John Stacey. Addresses not stated. As above. 	 Land at Tinsley Farm, Blind Lane, West Hanningfield, Chelmsford, Essex, CM2 8UF. Definitive Map Sheet: TL70SW. Grid reference:- 573777, 200968. 	To confirm the deposit of a statement and plan dated 08/07/13 on 15/07/13; to admit to no additional public rights of way since.	West Hanningfield.	00/00/00	link

Statutory Declaration d 18/09/13 and plan.	
Statement da 08/07/13 and plan.	ted
Statutory Declaration d 18/09/13 and plan.	ated

Page 271 of 308

C/PW 552	916	15/07/13	 Peter John Stacey. Tinsley Farm Bungalow, Blind Lane, West Hanningfield, Chelmsford, Essex, CM2 8UF. As above. 	 Land on the north side of Pan Lane, East Hanningfield, Chelmsford, Essex. Definitive Map Sheets: TL70SW, SE. Grid reference:- 575335, 200675. 	To admit to public footpaths only.	East Hanningfield.	00/00/00		link
C/PW 552	943	30/09/13	 Peter John Stacey. Address not stated. As above. 	1. Land on the North Side of Pan Lane, East Hanningfield, Chelmsford, Essex. 2. Definitive Map Sheets: TL70SW, SE. Grid reference:- 575335, 200675.	To confirm the deposit of a statement and plan dated 08/07/13 on 15/07/13; to admit to no additional public rights of way since.	East Hanningfield.	00/00/00		link
C/PW 553	914	15/07/13	1. Marie Lyndsey Stacey. Tinsley Farm Bungalow, Blind Lane, West Hanningfield, Chelmsford, Essex, CM2 8UF. 2. As above.	1. Elms Farm, West Hanningfield Road, West Hanningfield, Chelmsford, Essex, CM2 8UE. 2. Definitive Map Sheet: TL70SW. Grid references:- 571905, 200942; 572370, 200533.	To admit to public footpaths only.	West Hanningfield.	00/00/00	The landholding comprises two parcels.	link
C/PW 553	944	30/09/13	 Marie Lyndsey Stacey. Address not stated. As above. 	1. Elms Farm, West Hanningfield Road, West Hanningfield, Chelmsford, Essex, CM2 8UF. 2. Definitive Map Sheet: TL70SW. Grid references:- 571905, 200942; 572370, 200533.	To confirm the deposit of a statement and plan dated 08/07/13 on 15/07/13; to admit to no additional public rights of way since.	West Hanningfield.	00/00/00	The landholding comprises two parcels.	link

Statement da 08/07/13 and plan.	ted
Statutory Declaration d 18/09/13 and plan.	ated
Statement da 08/07/13 and plan.	ted
Statutory Declaration d 18/09/13 and plan.	ated

Page 272 of 308

C/PW 554	920	24/07/13	David C. Fahie and Karin A. O. Fahie for The Brook Hall Farm Partnership. Full names not stated. Brook Hall, Foxearth, Sudbury, Suffolk, CO10 7HP. 2. The Brook Hall Farm Partnership. Address as above.	1. Brook Hall Farm, Foxearth, Sudbury, Suffolk, CO10 7HP. 2. Definitive Map Sheets: TL84SW, SE. Grid references:- 584094, 243889; 583679, 242767; 584345, 242551; 585243, 242678.	To admit to public footpaths and public bridleways only.	Belchamp Walter; Borley; Foxearth.	00/00/00	One appropriate parish - Belchamp Walter - not stated. The landholding comprises four parcels.	link
C/PW 554	921	30/07/13	David C. Fahie and Karin A. O. Fahie for The Brook Hall Farm Partnership. Full names not stated. Address not stated. 2. As above.	1. Brook Hall Farm, Foxearth, Sudbury, Suffolk. 2. Definitive Map Sheets: TL84SW, SE. Grid references:- 584094, 243889; 583679, 242767; 584345, 242551; 585243, 242678.	To confirm the deposit of a statement and plan on 22/07/13; to admit to no additional public rights of way since.	Belchamp Walter; Borley; Foxearth.	00/00/00	Two appropriate parishes - Belchamp Walter and Borley - not stated. The landholding comprises four parcels.	link
C/PW 555	<mark>926</mark>							Now catalogued under C/PW 507.	
C/PW 556	699	19/10/09	1. Averil Harold, Legal Officer authorised to sign on behalf of the Woodland Trust. Autumn Park, Dysart Road, Grantham, Lincolnshire, NG31 6LL. 2. The Woodland Trust. Address as above.	 Elmstead Market, Colchester. Definitive Map Sheets: TM02NE, SE. Grid reference:- 607478, 224965. 	To admit to no public rights of way over the land.	Elmstead; Great Bromley.	00/00/00	Appropriate parishes not stated. Previously catalogued under C/PW 110.	link
C/PW 557	910	17/06/13	 Roger Philip Smith. Norman Richard Smith. Adrian Timothy Smith. Addresses not stated. As above. 	 Oxneys Farm, Bannister Green, Felsted, Essex CM6 3NF. Definitive Map Sheets: TL61NE, TL62SE, TL72SW. Grid references:- 568410, 221670; 568200, 221230; 569130, 220700; 	To confirm the deposit of a statement and plans on 10/04/13; to admit to no additional public rights of way since.	Felsted. mkk	00/00/00	The landholding comprises five parcels.	link

Statement da 22/07/13 and plan.	ted
Statutory Declaration d 26/07/13 and plan.	ated
Statement da 16/10/09 and plan.	ted
Statutory Declaration d 28/05/13 and three plans.	ated

Page 273 of 308

						1	-		
				569890, 220020; 570220, 220660.					
C/PW 558								A booklet CALLED SURVEYS AND MAPS of PUBLIC RIGHTS OF WAY published by the COMMONS, OPEN SPACES AND FOOTPATHS PRESERVATIO N SOCIETY.	
C/PW 559	859	24/09/12	1. Brian Claud Edward Roden. Margaret Ann Roden. Address not stated. Presumed address:- 7 Oxford Court, Warley, Brentwood, Essex, CM14 5EU. 2. As above.	1. 7 Oxford Court, Warley, Brentwood, Essex, CM14 5EU. 2. Definitive Map Sheet: TQ59SE. Grid reference:- 559577, 192598.	To confirm the deposit of a statement and plan on 24/09/12; to admit to no additional public rights of way since, other than those marked on the plan accompanying this declaration.	Brentwood.	00/00/00	An access to be closed is indicated on the accompanying plan by means of a green cross. Document received for recording in the Register on 30/09/14. The associated statement dated 14/09/12 has not yet been received although deposited on 18/09/12.	link
C/PW 560	863	04/10/12	1. W. Gemmill. D. Gemmill. Full names not stated. Elms Farm, Church Road, Stansted Mountfitchet, Essex, CM24 8PX. 2. As above.	1. Elms Farm. 2. Grid references:- 552266, 225219; 552177, 224589; 552165, 223805; 552213, 223578.	To admit to public footpaths, public bridleways and public byways only.	Stansted Mountfitchet.	00/00/00	No byways or bridleways are shown within the landholding on the accompanying plan although referred to in the document. Copy documents filed as original documents missing.	link

Statutory Declaration d 22/09/12 and plan.	ated
Statement da 01/10/12 and plan titled "Section 31(6 the Highways 1980 Elms Fa Stansted Mountfitchet".) of Act arm,

Page 274 of 308

	 		,					The landholding comprises four parcels.			
C/PW 561	891	21/02/13		1. Dukes. 2. Grid reference:- 545598, 199704.	To admit to no public rights of way over the land.	Theydon Bois.		Copy documents filed as original documents missing.	link	Statement dated 20/02/13 and plan titled "PART GREAT GREGORIES EPPING -Plan 1b" and marked "DUKES".	г
										•	Formatted Table
	FORM CA16	رs UNDER SEC ز	CTION 31(6) OF THE HIGHW	/AYS ACT 1980 AND SF	<u>ECTION 15A (1) OF</u>	THE COMMONS A	ST 2006 LISTER	<u>א IN ORDER OF DATF</u>	<u> - OF RECEIPT.</u>		Formatted: Font: Bold, Font color: Red
	1000	05/10/10	1 Derhard Duford/Mro					Denseited under			Formatted: Centered
4 C/PW To be allocated.	1000	05/12/13	1. Barbara Byford/ Mrs B. M. Byford .	1. Home Farm, Hockley, SS <mark>65 4TA</mark>	To admit to no public rights of	Hockley;		Deposited under Section 31(6) of	Link	Form CA16 for a statement under	Formatted: Formatted: Formatted: Formatted
TO DE allocateu.		1	B. M. Byford. C/o Strutt and Parker	HOCKIEY, SS 6<u>5</u> 41 A 8BN.	way over the	Rayleigh.		the Highways Act		Section 31(6) of	
		1		2. Grid reference:-	land; to bring to			1980 and		the Highways Act	
- Various		1	Coval Hall,	<u>TQ 817 923.</u>	an end any			Section 15A(1) of		1980 and a	Formatted: Font color: Auto
inconsistencies	<u>,</u>	1	Rainsford Road,		period during		t	the Commons		statement under	
advised to Beatrice Ramsey		1	Chelmsford,		which persons		J	Act 2006.		Section 15A(1) of	
Beatrice Ramsey	י 🖌	1	Essex,		may have		, j	Acc <u>ompanied by</u>		the Commons	
12/11/15. Awaiting reply.	, I	1	CM1 2QF.		indulged as of		J	an undated		Act 2006 dated	
Awaiting reply.		1	<u>2. As above.</u>		right in lawful			compliments slip		29/11/13 and	Formatted: Not Highlight
		1		-	sports and		I	from Beatrice			e Formatted: Font color: Red
			2 <mark>. Barbara Byford/Mrs</mark> B. M. Byford. Address as above.		pastimes on the whole or any part of the land shown outlined in green			Ramsey, Strutt & Parker LLP, Chelmsford. CM1 2QF with		Farm <u>,</u> Hockley".	
		1	,		on the		, j	date stamp			Formatted: Font color: Auto, Not Highlight
		1	,		accompanying			"RECEIVED 05			Formatted: Font color: Auto
		1	,		map.			<u>DEC 2013".</u>			Formatted: Left
	I		′		· · · · · · · · · · · · · · · · · · ·	+					Formatted: Font color: Auto
2 C/PW	1001	05/12/13	1. Elizabeth Anne	1. <u>2 separate parcels</u>	To admit to public		00/00/00		link		Formatted: Font color: Auto, Not Highlight
To be allocated.		1	Byford <u>,</u> / Mrs E. A. Byford.<u>C/o</u>	at Home Farm, Hockley, SS <mark>56 8BN</mark>	footpaths only; to bring to an end		·!	Section 31(6) of the Highways Act			Formatted: Font color: Auto
		1	Strutt and Parker LLP	HOCKIEY, SS <u>56 8BIN</u>	any period during	+	J	1980 and		the Highways Ac	Formatted: Font color: Auto Formatted: Font color: Auto
		1	C/o Strutt and Parker	Parcel 1 is to the	which persons			Section 15A(1) of		1980 and a	
		1	LLP,	north of the postcode	-		J	the Commons		statement under	Formatted: Font color: Auto, Not Highlight
		1	Coval Hall,	<u>SS5 4TA.</u>	indulged as of		, j	Act 2006.		Section 15A(1) of	of Formatted: Font color: Auto
			Rainsford Road,	Parcel 2 is an area of				Accompanied by		the Commons	Formatted: Font color: Auto
		1	Chelmsford,	woodland north of	sports and		, j	an undated		Act 2006 dated	Formatted: Font color: Auto, Not Highlight
		1	Essex,	The Gattens,	pastimes on the		J	compliments slip		29/11/13 and	Formatted: Font color: Auto
			CM1 2QF.	Rayleigh, SS6 8BJ.	whole or any part		1	from Strutt &			e Formatted: Font color: Auto
	ļ			2. Grid references:-	of the land shown			Parker LLP,		Farm, Hockley".	Formatted: Not Highlight
		1	Byford/Mrs E. A. Byford.	Parcel 1: TQ820925;	outlined in blue		I	CM1 205			Formatted: Font color: Auto
		1	Address as above,	Parcel 2: TQ	on the	1	'	CM1-2QF.			Formatted: Font color: Auto

Page 275 of 308

				8 <u>16920</u> 1 325 .	accompanying			The landholding			Formatted	
					map.			comprises two			Formatted	(
								parcels.				
								Accompanied by				
								an undated				
								compliments slip				
								from Beatrice			Formatted	(
								Ramsey, Strutt &			Formatted	(
								Parker LLP,			Formatted: Font color: Auto, Not Highlight	<u>, </u>
								Chelmsford.			Formatted: Font color: Auto	
								CM1 2QF with			Formatted: Font color: Auto	
								date stamp "RECEIVED 05			Formatted	
								DEC 2013".			Formatted	
								<u>DEC 2013 .</u>			Formatted	
C/PW	1002	.08/01/15	1. Joshua Bates,	1. Barn and field to	To admit to public	Boxted.	00/00/00	Deposited under	link	Form CA16 for a		<u>[</u>
To be allocated.	1002	00/01/10	Director of Thomas	the West of Wet	footpaths only.		00/00/00	Section 31(6) of	<u>III IN</u>	statement under	111>	
			Bates and Son Ltd.	Lane;				the Highways Act		Section 31(6) of	Formatted	
			Thomas Bates and Son	Orchard and grass to				1980.		the Highways Ac	Formatted	
			Ltd,	the East of Wet Lane;				Accompanied by		1980 dated	Formatted	
			The Old Brickworks,	Both at Orchard				a covering letter		05/12/14 and	Formatted	
			Church Road,	Farm, Boxted,				dated 09/12/14		plan titled "Land	Formatted: Font color: Auto, Not Highlight	
			Harold Wood,	Colchester, Essex,				from Bidwells		at Orchard Farm	Formatted: Font color: Auto, Not Highlight	
			Romford,	CO4 5TN.				LLP, Norwich,		Boxted,	Formatted: Font color: Auto, Not Highlight	
			Essex,	2. Grid references :-				NR3 1HA.		Colchester".	Formatted: Font color: Auto, Not Highlight	
			<u>RM3 0JA.</u>	<u>TL 994 324;</u>				The landholding			Formatted: Font color: Auto, Not Highlight	
			2. Thomas Bates and	TL 997 324.				comprises two			Formatted	
			Son Ltd.					parcels.			Formatted: Font color: Auto, Not Highlight	
			Address as above.								Formatted	(
											Formatted	
<u>5 C/PW 203?</u>	<u>To be</u>	Unknown	1. Trustees of the	1. The Birch Estate,	To admit to public		00/00/00	Deposited under	<mark>,link</mark>	Form CA16 for a	Formatted	
To be allocated.	allocated.	(TBC)	Round 1969 Settlement	Birch, Colchester,	footpaths and	Copford;		Section 31(6) of		statement under	Formatted	(
PREVIOUS			c/o Beatrice Ramsey,	Essex.	public bridleways	Layer Breton;		the Highways Act		Section 31(6) of	Formatted	(
DEPOSITS ON C/PW 203.			Strutt and Parker LLP.	2. Grid reference:- TL94134, 20337	only; to bring to	Layer de la Haye;		1980 and		the Highways Ac 1980 and a	Formatted: Font color: Auto	
6/FW 203.			Strutt and Parker LLP, Coval Hall,	approximate center of	an end any period during	Layer Marney.		Section 15A(1) of the Commons		statement under	Formatted: Font color: Auto	
PROVISIONAL			Rainsford Road.	the estate.	which persons			Act 2006.			Formatted: Font color: Auto	
ENTRY			Chelmsford,	the obtate.	may have			Accompanied by		the Commons	Formatted: Font color: Auto	
			Essex,		indulged as of			a covering letter		Act 2006 dated	Formatted: Font color: Blue	
Emailed with			CM1-2QF.		right in lawful			dated 17/12/14		16/12/14 and	Formatted: Font color: Blue	
suggested			2. The Trustees of the		sports and			from Strutt &		plan marked "Th		
<mark>suggested</mark> amendments			Round 1969 Settlement.		pastimes on the			Parker LLP,		Birch Estate"	Formatted: Form Color. Auto	
- 10/11/15 -			Address as above,		whole or any part			Chelmsford.			Formatted: Highlight	
awaiting reply.					of the land shown			CM1 2QF.			Formatted: Highlight	
					edged red on the			The landholding			Formatted: Font color: Auto	
					accompanying			comprises			Formatted: Font color: Auto	;
					map.			nineteen parcels.			Formatted: Font color: Auto	
											Formatted	
		·									Formatted	
											Formatted Formatted: Font color: Auto	

Page 275 of 308

						· · ·			
6 C/PW To be allocated.	1003	29/01/15	1. Stephen Peter Higgins. St John's Farm, Hoe Lane, Abridge, Romford, Essex, RM4 1AU. 2. As above.	1. The land is comprised within HM Land Registry Title EX863218 being St. John's Farm, Hoe Lane, Abridge, Romford, Essex, RM4 1AU. The land area totals approximately 92.84 hectares (229.40 acres) or thereabouts of arable land, grassland and woodland, together with residential dwellings and garden curtilage. 2. Grid reference:- TQ 469, 952.	To admit to public footpaths only.	Lambourne.	00/00/00	Deposited under Section 31(6) of the Highways Act 1980. Accompanied by a covering letter dated 19/01/15 from Bidwells LLP, Oxford, OX2 0JJ.	link
7 C/PW To be allocated.	1004	29/01/15	1. Michael Bates. Boxted Hall Farm, Boxted, Colchester, Essex, CO4 5TJ. 2. As above.	1. Land to the north of Boxted Hall, Boxted, Colchester, Essex, CO4 5TJ. Land to the west of Boxted Hall, including Little Wood,Boxted, Colchester, Essex, CO4 5TJ. Land to the south of Boxted Hall, Boxted, Colchester, Essex, CO4 5TH. Land to the south of Church Road/Parsonage Hill, Boxted, Colchester, Essex, CO4 5TQ. Land to the north east of Parsonage Hill, Boxted, Colchester, Essex, CO4 5ST. 2. Grid references:- TL985340; TL989331; TL994327; TM000330; TM003331.	To admit to public footpaths only.	Boxted; Great Horkesley.	00/00/00	Deposited under Section 31(6) of the Highways Act 1980. Accompanied by a covering letter dated 26/01/15 from Bidwells LLP, Norwich, NR3 1HA. The landholding comprises five parcels.	link

Form CA16 for statement und Section 31(6) the Highways 1980 dated 12/01/15 and plan.	der of Act
Form CA16 for statement und Section 31(6) the Highways 1980 dated 19/01/15 and plan titled "Section 31(6 Boxted Hall Farm".	der of Act

Page 275 of 308

-8 C/PW To be allocated. PROVISIONAL ENTRY AWAITING AMENDED POCUMENTS 16/10/15	To be allocated.	<mark>13/04/15</mark> (ТВС)	1. Katie Osborne-Jones on behalf of Strutt and Parker LLP on behalf of J & M Seabrook (Tollesbury) Ltd. and Julia Williams in her capacity as Agent. Strutt and Parker LLP, Coval Hall, Rainsford Road, Chelmsford, Essex, CM1 2QF. 2. J & M Seabrook (Tollesbury) Ltd. and Julia Williams. Address as above.	1. Land owned by Julia Williams (red odging in Exhibit A) at Garlands Farm, Tollesbury, Maldon, Essex, CM9 8RP, Land owned by J & M Seabrook (Tollesbury) Ltd. (blue odging in Exhibit A) at Prentice Hall Farm, Prentice Hall Farm and Land east of Back Road, Tollesbury. 2. Grid references:- Garlands Farm - TL941109, Prentice Hall Farm - TL945100, Land east of Back Road - TL953114.	To admit to public footpaths only; to bring to an ond any period during which persons may have indulged as of right in lawful sports and pastimes on the whole or any part of the land shown edged red on the accompanying map.	Tollesbury	00/00/00	Deposited under Section 31(6) of the Highways Act 1980 and Section 15A(1) of the Commons Act 2006. Accompanied by a covering letter dated 27/02/15 from Strutt and Parker LLP, Chelmsford, CM1 2QF. The landholding comprises four parcels.	<mark>link</mark>
<u>C/PW</u> <u>To be allocated.</u>	1005	<u>02/03/15</u>	1. Douglas Roberts and Valerie Roberts. Thorpe Park Farm, Thorpe-le-Soken, Clacton-on-Sea, CO16 0HN. 2. As above.	1. Wood Field, Gravel Pit, Park, Pig Meadow, Station Field, Side Banks, Horse Meadow, Marshes, Garden Field, Scarves, Brickiln, Clacton Line, Bridge Field, Orchard, Cottage, Corner, The Firs, 13 Acre, Kirby Road, Pork Lane, Scarves Paddock, Frinton Line, Grove. All of the above of Thorpe Park Farm, Thorpe-le-Soken, Clacton-on-Sea, CO16 0HN. 2. Grid references:- TM1820: Station Field; Side Banks; Horse Meadow; Garden Field; Scarves. TM1821: Wood Field,	To admit to public footpaths only.	Frinton and Walton; Thorpe-le-Soken.	<u>00/00/00</u>	Deposited under Section 31(6) of the Highways Act 1980. Accompanied by a covering letter dated 14/04/15 from Stanley Tee LLP, trading as Tees Law, Bishop's Stortford, CM23 3GW. The landholding comprises five parcels within which the twenty three areas of land listed lie. Grid references for the five parcels:- 619552, 221025; 620236, 221420; 620345, 220983; 618864, 220455; 619637, 220152.	<u>link</u>

Form CA16 to statement un- Section 31(6) the Highways 1980 and a statement un- Section 15A(the Common Section 15A(the Common Act 2006 date 20/02/15 and plans, one titl "Garlands Fa and Prentice Farm" and on titled "Garland Farm and Prentice Hall Farm" and marked "A".	der of Act der 1) of s der two od rm Hall e
Form CA16 for statement unit Section 31(6) the Highways 1980 dated 27/0415 and plan.	der of

Page 278 of 308

				Park; Pig Meadow. TM1919 Marshes. TM1920: Gravel Pit; Brickiln; Clacton Line; Bridge Field; Orchard; Scarves Paddock; Grove. TM1921: Cottage, Corner. TM2020: Pork Lane; Frinton Line. TM2021: The Firs; 13 Acre; Kirby Road.				A previous Statement for this landholding is catalogued under C/PW 295.		
9 C/PW	1006	09/03/15	1. Stephen Peter	1. The land is	To confirm the	Lambourne.	00/00/00	Deposited under	link	t
To be allocated.			Higgins. St John's Farm, Hoe Lane, Abridge, Romford, Essex, RM4 1AU. 2. As above.	comprised within HM Land Registry Title EX863218 being St. John's Farm, Hoe Lane, Abridge, Romford, Essex, RM4 1AU. The land area totals approximately 92.84 hectares (229.40 acres) or thereabouts of arable land, grassland and woodland, together with residential dwellings and garden curtilage. 2. Grid reference:- TQ 469, 952.	deposit of a statement and plan on 19/01/15; to admit to no additional public rights of way since the statement dated 19/01/15 other than those footpaths marked on the plan accompanying the statement dated 19/01/15.			Section 31(6) of the Highways Act 1980. Accompanied by a covering letter dated 06/03/15 from Bidwells LLP, Oxford, OX2 0JJ.		
10 C/PW To be allocated.	1007	24/03/15	1. Katherine Anne Jeffrey and Clare Lauren Kershaw as Trustees of New Hall School on behalf of New Hall School Trust. The Avenue, Boreham, Chelmsford, Essex, CM3 3HS. 2. New Hall School Trust. Address as above.	 Land at New Hall School, The Avenue, Boreham, Chelmsford, Essex, CM3 3HS. Grid reference:- TL734102. 	To admit to public footpaths only; to bring to an end any period during which persons may have indulged as of right in lawful sports and pastimes on the whole or any part of the land shown edged red on the accompanying map.	Boreham; Springfield.	00/00/00	Deposited under Section 31(6) of the Highways Act 1980 and Section 15A(1) of the Commons Act 2006. Accompanied by a covering letter dated 22/04/15 from Whirledge & Nott, Rayleigh, SS6 9QG.	link	

 Form CA16 fo		Formatted: Highlight
declaration un Section 31(6) the Highways 1980 dated 06/03/15.	of	
Form CA16 for statement und Section 31(6) the Highways 1980 and a statement und Section 15A(7 the Commons Act 2006 date 16/03/15 and plan.	der of Act der 1) of	

Page 278 of 308

12 C/PW To be allocated.	1008	13/04/15	1. Katie Osborne-Jones on behalf of Strutt and Parker LLP on behalf of Ulting Overseas Trust, and in her capacity as agent. Strutt and Parker LLP. Coval Hall, Rainsford Road, Chelmsford, Essex, CM1 2QF. 2 Ulting Overseas Trust. Address as above.	 Land at Bovingtons Farm, Hatfield Peverel, south of the A12. No postcode stated. Grid reference:- TL800118. 	To admit to public footpaths only; to bring to an end any period during which persons may have indulged as of right in lawful sports and pastimes on the whole or any part of the land shown edged red on the accompanying map.	Hatfield Peverel.	00/00/00	Deposited under Section 31(6) of the Highways Act 1980 and Section 15A(1) of the Commons Act 2006. Accompanied by a covering letter dated 31/03/15 from Strutt & Parker LLP, Chelmsford. CM1 2QF.	link
13 C/PW To be allocated. PREVIOUS DEPOSITS ON C/PW 290 AND 295. RROVISIONAL ENTRY. OK TO GO TO DEEDS REGISTRY FOR RECORDING	To be allocated.	02/03/15 (TBC)	1. Douglas Roberts and Valerie Roberts. Thorpe Park Farm, Thorpe-le-Soken, Clacton-on-Sea, CO16 OHN. 2. As above.	1. Wood Field, Gravel Pit, Park, Pig Meadow, Station Field, Side Banks, Horse Meadow, Marshes, Garden Field, Scarves, Brickiln, Clacton Line, Bridge Field, Orchard, Cottage, Corner, The Firs, 13 Acre, Kirby Road, Pork Lane, Scarves Paddock, Frinton Line, Grove. All of the above of Thorpe Park Farm, Thorpe-le-Soken, Clacton-on-Sca, CO16 OHN. 2. Grid references:- TM1820: Station Field; Side Banks; Horse Meadow; Garden Field; Scarves. TM1821: Wood Field, Park; Pig Meadow. TM1919 Marshes. TM1920: Gravel Pit; Brickiln; Clacton Line; Bridge Field; Orchard; Scarves Paddock; Grove. TM1921: Cottage,	To admit to public footpaths only.	Frinton and Walton; Thorpe-le-Soken.	00/00/00	Deposited under Section 31(6) of the Highways Act 1980. Accompanied by a covering letter dated 14/04/15 from Stanley Tee LLP, trading as Tees Law, Bishop`s Stortford, CM23 3GW. The landholding comprises five parcels within which the twenty three areas of land listed lie. Grid references for the five parcels:- 619552, 221025; 620345, 220983; 618864, 220455; 619637, 220152.	link

Form CA16 for statement un- Section 31(6) the Highways 1980 and a statement un- Section 15A (of the Common Act 2006 date 01/04/15 and plan marked "Land at Bovingtons F Hatfield Peve and "EXHIBIT	der of Act der (1) ons ed arm, rel"
Form CA16 fr statement un Section 31(6) the Highways 1980 dated 27/0415 and plan.	der of

Page 278 of 308

				Corner.					
15 C/PW To be allocated.	1009	20/05/15	 John Graham Gaymer and Susan Elizabeth Gaymer. Dunsteads Farm, Trueloves Lane, Ingatestone, Essex, CM4 0NJ. As above. 	1. Two parcels of land on west side of Willingale Road, Norton Heath, Essex, CM5 0QG. Parcel 1 is to the North of the property known as Rockhills. Parcel 2 is to the South of the property known as Rockhills. 2. Grid references:- Parcel 1 - TL594062; Parcel 2 - TL594056.	To admit to public footpaths only; to bring to an end any period during which persons may have indulged as of right in lawful sports and pastimes on the whole or any part of the land shown edged red on the accompanying map.	High Ongar; Willingale.	00/00/00	Deposited under Section 31(6) of the Highways Act 1980 and Section 15A(1) of the Commons Act 2006. Accompanied by a covering letter dated 14/05/15 from R P & J Gaymer. The landholding comprises two parcels.	link
17 C/PW To be allocated.	1010	27/07/15	 Ian Thompson, Financial Bursar, on behalf of Wadham College. Wadham College. Parks Road. Oxford. OX1 3PN. Wadham College. Address as above. 	1. Moor Hall Farm, Newney Green, Writtle, Essex CM1 3SE; Green Lane Farm, Roxwell, Essex, CM1 4LZ; Howletts Hall and Fryerning and College Woods, Blackmore, Essex, CM4 0QA; Land at Blackmore House, Doddinghurst, Essex, CM15 0NP; Gorrells Farm, Highwood, Essex, CM1 3QS. 2. Grid references:- TL647061; TL641050; TL641050; TL649051; TL645075; TL644066; TL651071; TL616017; TL628015; TQ592994; TL626041; TL631039; TL632035.	To admit to public footpaths and public byways only; to bring to an end any period during which persons may have indulged as of right in lawful sports and pastimes on the whole or any part of the land shown edged red on the accompanying maps.	Blackmore; Doddinghurst; Highwood; Roxwell; Writtle.	00/00/00	Deposited under Section 31(6) of the Highways Act 1980 and Section 15A(1) of the Commons Act 2006. Accompanied by a covering letter dated 22/07/15 from Whirledge & Nott, Margaret Roding, CM6 1QL. Accompanied by an undated compliments slip from Whirledge & Nott, Margaret Roding, CM6 1QL. The landholding comprises fourteen parcels.	Link

Form CA16 for statement un Section 31(6) the Highways 1980 and a statement un Section 15A(the Commons Act 2006 date 14/05/15 and plan.	der of Act der 1) of s
Form CA16 fr statement un Section 31(6) the Highways 1980 and a statement un Section 15A(the Commons Act 2006 date 21/07/15 and nine plans.	der of Act der 1) of s

Page 281 of 308

· · · · · · · · · · · · · · · · · · ·	1	1	1	T	1	1	1	1	
19 C/PW To be allocated.	1011	31/07/15	1. Ian Andrew Brown. Latton Priory Farm, Harlow, Essesx, CM19 9LH. 2. As above.	1. One parcel of land known as Latton Priory Farm, Harlow, Essex, CM17 9LH. 2. Grid reference:- 546133, 206747.	To admit to public footpaths and public bridleways only; to admit to one permissive way; to bring to an end any period during which persons may have indulged as of right in lawful sports and pastimes on the whole or any part of the land shown edged red on the accompanying map.	Epping Upland; Harlow; North Weald Bassett.	00/00/00	Deposited under Section 31(6) of the Highways Act 1980 and Section 15A(1) of the Commons Act 2006. Accompanied by a covering letter dated 30/07/15 from Ian Brown advising the existence of a permissive way used by local residents by invitation only at the discretion of the landowner who reserves the right to stop this use. The permissive way referred to is shown on the plan.	link
<u>C/PW</u> <u>To be allocated.</u>	1012	<u>04/08/15</u>	1. Philip Goddard. Mardleybury Manor, Reed End, Royston, Herts, SG8 9RL. 2. As above.	<u>1. Parts A, B, C, D</u> and E of Lambourne Hall Farm Lambourne Essex RM4 1AH. <u>2. Grid references:-</u> Part A: TQ478976; Part B: TQ478969; Part C: TQ482959; Part D: TQ486947; Part E: TQ469956.	To admit to public footpaths and public bridleways only.	Lambourne.	00/00/00	Deposited under Section 31(6) of the Highways Act 1980. The landholding comprises five parcels.	<u>link</u>
20 C/PW To be allocated. PROVISIONAL ENTRY OK TO GO TO DEEDS REGISTRY FOR REGISTRY FOR RECORDING	To be allocated.	06/10/15 (TBC)	1. Jay Mehta, Associate Solicitor, Howes Percival LLP, on behalf of BEAZER HOMES LIMITED (Co. Regn. No. 361750), in his capacity as the owner's duly authorised legal representative.	1. Land on the east side of Canvey Road, Canvey Island, Essex shown edged red on the map accompanying this statement and registered at the Land Registry under title	To bring to an end any period during which persons may have indulged as of right in lawful sports and pastimes on the whole or any part	Canvey Island.	00/00/00	Deposited under Section 15A(1) of the Commons Act 2006. Accompanied by a covering letter dated 01/10/15 from Howes Percival LLP,	link

	04403	
stat Sec 198 stat Sec the Act	m CA16 fr ement un tion 31(6) Highways 0 and a ement un tion 15A(Common 2006 date 07/15 and 1.	der of Act der 1) of s ed
stat Sec the 198	m CA16 fo ement un ttion 31(6) Highways 0 dated 07/15 and 0.	der of Act
stat Sec the Act	m CA16 fr oment un stion 15A(Common 2006 date 28/15 and h	der 1) of s əd

Page 281 of 308

· · ·		1	1	1	1		1		
			The Guildyard,	number EX584005.	of the land shown edged red on the accompanying map.			Solicitors, Norwich, NR3 1DD	
24 C/PW To be allocated.	1013	11/09/15	 Neil Cadman, Director of Cadman 2003 Ltd, on behalf of Cadman 2003 Ltd. Moss Road Stanway Colchester CO3 0LF. Cadman 2003 Ltd, Address as above. 	1. (a) Land to the West side of Fingringhoe Road, Rowhedge, Colchester, nearest postcode CO2 8DS; (b) Land to the South West side of Fingringhoe Road, Rowhedge, Colchester, nearest postcode CO2 8EF. 2. Grid references:- (a) TM016223; (b) TM019219.	To admit to no public rights of way over the land; to bring to an end any period during which persons may have indulged as of right in lawful sports and pastimes on the whole or any part of the land shown edged red on the accompanying map.	Colchester; East Donyland.	00/00/00	Deposited under Section 31(6) of the Highways Act 1980 and Section 15A(1) of the Commons Act 2006. The landholding comprises two parcels.	link
<u>C/PW</u> <u>To be allocated.</u>	1014	<u>14/09/15</u>	1. Sally Richardson, Hill & Abbott Solicitors, on behalf of Peter French (a), (b), David French (a), (b), Julie Alen (b) and Michael Alen (b). Threadneedle House, 9-10 Market Road, Chelmsford, Essex, CM1 1XH. 2. Peter French (a), (b). David French (a), (b). Julie Alen (b). Michael Alen (b). Address as above.	1. (a) The land known as the west side of Mill Lane, Cressing, Braintree CM77 8HW title number EX810118; (b) The land known as the east side of Mill Lane, Cressing, Braintree CM77 8HR title number EX837994. 2. Grid references:- (a) TL778206; (b) TL779204.	To admit to public footpaths only.	<u>Cressing.</u>	<u>00/00/00</u>	Deposited under Section 31(6) of the Highways Act 1980. The landholding comprises two parcels.	<u>link</u>
22 C/PW To be allocated.	1015	23/09/15	1. James Pattinson. Kiln House, Brick Kiln Lane, Great Horkesley, Colchester, Essex, CO6 4EX. 2. As above.	1. Agricultural land situated in the parish of Great Horkesley and to the West and North of the village and comprising five blocks of land, North of Tog Lane, North of Coach Road, North of School Lane, South of Coach Road and	To admit to public footpaths only; to bring to an end any period during which persons may have indulged as of right in lawful sports and pastimes on the whole or any part	Great Horkesley.	00/00/00	Deposited under Section 31(6) of the Highways Act 1980 and Section 15A(1) of the Commons Act 2006. Accompanied by a covering letter dated 21/09/15 from SB	link

sta Se the 19 sta Se the 25	orm CA16 fo atement und ection 31(6) e Highways 80 and a atement und ection 15A(7 e Commons of 2006 date v/08/15 and an.	der of Act der I) of
<u>sta</u> <u>Se</u> <u>the</u> <u>19</u> <u>25</u>	orm CA16 fo atement und action 31(6) e Highways 80 dated /09/15 and ans.	<u>der</u> of Act
sta Se the 19 sta Se the Ac 03	orm CA16 for atement und ection 31(6) e Highways 80 and a atement und ection 15A(7 e Commons et 2006 date v/09/15 and ans.	der of Act der 1) of sed

Page 283 of 308

				South of Boxted Church Road, Great Horkesley. No postcodes stated. 2. Grid references:- TL972314 Land North of Tog Lane, Great Horkesley. TL973295 Land North of Coach Road, Great Horkesley. TL974310 Land North of School Lane, Great Horkesley. TL977287 Land South of Coach Road, Great Horkesley. TL980315 Land South of Boxted Church Road, Great Horkesley.	of the land shown edged red on the accompanying map <u>s</u> .			Surveyors, Sudbury, CO10 2SP. The landholding comprises four parcels.	
23 C/PW To be allocated.	1016	24/09/15	 Brian Page, Deputy Principal, Epping Forest College, on behalf of Epping Forest College. Borders Lane, Loughton, Essex, IG10 3SA. Epping Forest College. Address as above. 	1. Land at Epping Forest College, Borders Lane, Loughton, Essex, IG10 3SA as more properly identified as the land edged red on the map accompanying this statement, being two parcels of land to the north of Borders Lane and one parcel of land to the south of Borders Lane. All of the land identified is registered under title number EX535442 and EX850602. 2. Grid references:- 543850, 196496; 543808, 196374; 543853, 196167.	To admit to one public footpath only; to bring to an end any period during which persons may have indulged as of right in lawful sports and pastimes on the whole or any part of the land shown edged red on the accompanying map.	Loughton.	00/00/00	Deposited under Section 31(6) of the Highways Act 1980 and Section 15A(1) of the Commons Act 2006. The landholding comprises three parcels.	link
24 C/PW To be allocated. PROVISIONAL ENTRY	To be allocated.	14/09/15 (TBC)	1. Sally Richardson, Hill & Abbott Solicitors, on behalf of Peter French (a), (b), David	1. (a) The land known as the west side of Mill Lane, Cressing, Braintree CM77 8HW	To admit to public footpaths only.	Cressing.	00/00/00	Deposited under Section 31(6) of the Highways Act 1980.	link

Form CA16 for statement une	
Section 31(6)	of
the Highways 1980 and a	
statement une Section 15A(2	
the Commons Act 2006 date	6
22/09/15 and	,u
plan.	
Form CA16 for statement und	
Section 31(6)	of
the Highways	Act

Page 283 of 308

		1		1		1			
			French (a), (b), Julie Alen (b) and Michael Alen (b).	title number EX810118; (b) The land known as the east side of Mill Lane, Cressing, Braintree CM77 8HR title number EX837994.				The landholding comprises two parcels.	
<u>C/PW</u> <u>To be allocated.</u>	1017	<u>06/10/15</u>	1. Jay Mehta, Associate <u>Solicitor, Howes</u> <u>Percival LLP, on behalf</u> of BEAZER HOMES <u>LIMITED (Co. Regn. No.</u> <u>361750), in his capacity</u> <u>as the owner's duly</u> <u>authorised legal</u> <u>representative.</u> <u>The Guildyard,</u> <u>51 Colegate,</u> <u>Norwich,</u> <u>NR3 1DD.</u> <u>2. BEAZER HOMES</u> <u>LIMITED (Co. Regn. No.</u> <u>361750)</u> <u>Persimmon House,</u> <u>Fulford,</u> <u>York,</u> <u>YO19 4FE.4</u>	1. Land on the east side of Canvey Road, Canvey Island, Essex shown edged red on the map accompanying this statement and registered at the Land Registry under title number EX584005. 2. Grid references:- TQ7783; TQ7784; TQ7883; TQ7884.	To bring to an end any period during which persons may have indulged as of right in lawful sports and pastimes on the whole or any part of the land shown edged red on the accompanying map.	<u>Canvey Island.</u>	00/00/00	Deposited under Section 15A(1) of the Commons Act 2006. Accompanied by a covering letter dated 01/10/15 from Howes Percival LLP, Solicitors, Norwich, NR3 1DD	<u>link</u>
25 C/PW To be allocated.	1018	07/10/15	 Graham Edward Vernon Ellis of Stanfords, The Livestock Market, Wyncolls Road, Colchester, CO4 9HU on behalf of himself, Joy Elaine Tinneveld of Keelars Farm, Keelars Lane, Elmstead, Colchester, CO7 7EP and Arnoldus Maria Bonifatus Tinneveld of Winkelsyk 3, 7244 RH Barchem, Holland. (As the legal executors of Theodorus Alphonsius Tinneveld deceased.) Graham Edward Vernon Ellis. Joy Elaine Tinneveld. Arnoldus Maria 	1. Land to the south of St Andrews Close, Alresford, Essex. No postcode stated. 2. TM0621SE.	To bring to an end any period during which persons may have indulged as of right in lawful sports and pastimes on the whole or any part of the land shown edged red on the accompanying map.	Alresford.	00/00/00	Deposited under Section 15A(1) of the Commons Act 2006. Accompanied by a covering letter dated 05/10/15 from Howes Percival LLP, Solicitors, Norwich, NR3 1DD.	link

1980 dated 25/09/15 and plans.	
Form CA16 fc statement und Section 15A(7 the Commons Act 2006 date 10/08/15 and plan.	<u>der</u> 1) of <u>3</u> ed
Form CA16 for statement und Section 15A(7 the Commons Act 2006 date 08/08/15 and plan.	der 1) of S

Page 285 of 308

					1	1		1		
				Bonifatus Tinneveld. Addresses as above.						
Т	26 C/PW o be allocated.	1019	28/10/15	1. Margaret McKenna on behalf of Felsted School Trustee Limited and in her capacity as Company Secretary. Felsted School, Felsted, Essex, CM6 3LL. 2. Felsted School Trustee Limited. Address as above.	1. Felsted Preparatory School, Braintree Road, Felsted, Dunmow, CM6 3JL. Felsted Senior School, Braintree Road, Felsted, Dunmow, CM6 3LL on the east of Stebbing Road. Felsted Senior School, Braintree Road, Felsted, Dunmow, CM6 3LL on the west of Stebbing Road. 2. Grid references:- 567784, 220701; 568087, 220639. 567908, 220331. No grid references stated on Form CA1-6	To admit to public footpaths only.	Felsted.	00/00/00	Deposited under Section 31(6) of the Highways Act 1980. Accompanied by a covering letter dated 03/09/15 from Stone King LLP, Solicitors, London, EC1M 6HR. Accompanied by a further letter dated 26/10/15 from Stone King LLP, Solicitors, London, EC1M 6HR.	link
T	27 C/PW o be allocated.	1020	28/10/15	1. Willoughby Mason MRICS FAAV, for and on behalf of Savills (UK) Ltd, on behalf of E. W. Davies Farms Limited and in his capacity as agent. Savills (UK) Ltd . 136 New London Road, Chelmsford, CM2 0RG. 2. E. W. Davies Farms Limited. Address as above.	1. The Hydes, Thaxted, Dunmow, CM6 3QB comprising two parcels of land: land to the north of Bardfield Road, Little Bardfield and land to the south of Bardfield Road, Little Bardfield. 2. Grid references:- TL645314 - land to the north of Bardfield Road, Little Bardfield. TL649300 - land to the south of Bardfield Road, Little Bardfield.	To admit to public footpaths and public bridleways only; to bring to an end any period during which persons may have indulged as of right in lawful sports and pastimes on the whole or any part of the land shown edged red on the accompanying maps.	Lindsell; Little Bardfield; Little Sampford; Thaxted.	00/00/00	Deposited under Section 31(6) of the Highways Act 1980 and Section 15A(1) of the Commons Act 2006. Accompanied by a covering letter dated 27/10/15 from Savills (UK) Ltd, Chelmsford. CM2 0RG. The landholding comprises two parcels.	link
Т	28 C/PW o be allocated.	1021	28/10/15	1. Willoughby Mason MRICS FAAV, for and on behalf of Savills (UK) Ltd, on behalf of E. W.	1. The Hydes, Thaxted, Dunmow, CM6 3QB comprising two parcels of land:	To confirm the deposit of a statement and four plans on	Lindsell; Little Bardfield; Little Sampford; Thaxted.	00/00/00	Deposited under Section 31(6) of the Highways Act 1980.	link

_		
Form CA16 for statement under Section 31(6) of the Highways A 1980 dated 12/10/15 and tw plans, one titled "Title number EX853561" and one titled "Title number EX853609".	er of Act wo d	
 		Formatted: Highlight
Form CA16 for statement under Section 31(6) of the Highways A 1980 and a statement under Section 15A(1) the Commons Act 2006 dated 27/10/15 and for plans.	er of Act er of J our	
 Form CA16 for	<u> </u>	Formatted: Highlight
declaration und Section 31(6) o the Highways A	of	

Page 286 of 308

29 C/PW To be allocated.	1022	28/10/15	Davies Farms Limited and in his capacity as agent. Savills (UK) Ltd . 136 New London Road, Chelmsford, CM2 0RG. 2. E. W. Davies Farms Limited. Address as above.	land to the north of Bardfield Road, Little Bardfield and land to the south of Bardfield Road, Little Bardfield. 2. Grid references:- TL645314 - land to the north of Bardfield Road, Little Bardfield. TL649300 - land to the south of Bardfield Road, Little Bardfield.	27/10/15; to admit to no additional public rights of way since the statement dated 27/10/15 other than those bridleways and footpaths marked on the plan accompanying this declaration.	Waltham Abbey.	00/00/00	Accompanied by a covering letter dated 27/10/15 from Savills (UK) Ltd, Chelmsford. CM2 0RG. The landholding comprises two parcels.	link
			on behalf of Savills (UK) Ltd, on behalf of E. W. Davies Farms Limited and in his capacity as agent. Savills (UK) Ltd . 136 New London Road, Chelmsford, CM2 0RG. 2. E. W. Davies Farms Limited. Address as above.	Abbey, Essex, EN9 3QJ comprising land to the north of Avey Lane. 2. Grid reference:- TQ395990.	bring to an end any period during which persons may have indulged as of right in lawful sports and pastimes on the whole or any part of the land shown edged red on the accompanying maps.			the Highways Act 1980 and Section 15A (1) of the Commons Act 2006. Accompanied by a covering letter dated 27/10/15 from Savills (UK) Ltd, Chelmsford. CM2 0RG.	
30 C/PW To be allocated.	1023	28/10/15	 Willoughby Mason MRICS FAAV, for and on behalf of Savills (UK) Ltd, on behalf of E. W. Davies Farms Limited and in his capacity as agent. Savills (UK) Ltd<u>.</u>- 136 New London Road, Chelmsford, CM2 0RG. E. W. Davies Farms Limited. Address as above. 	 Avey Lane Farm, Avey Lane, Waltham Abbey, Essex, EN9 3QJ comprising land to the north of Avey Lane. Grid reference:- TQ395990. 	To confirm the deposit of a statement and two plans on 27/10/15; to admit to no additional public rights of way since the statement dated 27/10/15 other than those footpaths marked on the plan accompanying this declaration.	Waltham Abbey.	00/00/00	Deposited under Section 31(6) of the Highways Act 1980. Accompanied by a covering letter dated 27/10/15 from Savills (UK) Ltd, Chelmsford. CM2 0RG.	link
31 <mark>C/PW</mark> To be allocated. PROVISIONAL	<mark>To be</mark> allocated.	Unknown - 2014?	 Peter Riches on behalf of Colchester Business Park 800 	1. Estate Road at The Crescent, Colchester shown edged red on	;to admit to no additional public rights of way	Colchester.	00/00/00	Deposited under Section 31(6) of the Highways Act	link

1980 dated 27/10/15 and four plans. Form CA16 for a statement under Section 31(6) of the Highways Act 1980 and a statement under Section 15A(1) of the Commons Act 2006 dated 27/10/15 and two plans.				
plans. Form CA16 for a statement under Section 31(6) of the Highways Act 1980 and a statement under Section 15A(1) of the Commons Act 2006 dated 27/10/15 and two plans. Form CA16 for a - [Formatted: Highlight] Geclaration under Section 31(6) of the Highways Act 1980 dated 27/10/15 and two plans. . Form CA16 for -a declaration under Section 31(6) of the Highways Act 1980 dated 27/10/15 and two plans. .			four	
statement under Section 31(6) of the Highways Act 1980 and a statement under Section 15A(1) of the Commons Act 2006 dated 27/10/15 and two plans. Form CA16 for a formatted: Highlight declaration under Section 31(6) of the Highways Act 1980 dated 27/10/15 and two plans			10 01	
statement under Section 31(6) of the Highways Act 1980 and a statement under Section 15A(1) of the Commons Act 2006 dated 27/10/15 and two plans. Form CA16 for a formatted: Highlight declaration under Section 31(6) of the Highways Act 1980 dated 27/10/15 and two plans				
statement under Section 31(6) of the Highways Act 1980 and a statement under Section 15A(1) of the Commons Act 2006 dated 27/10/15 and two plans. Form CA16 for a formatted: Highlight declaration under Section 31(6) of the Highways Act 1980 dated 27/10/15 and two plans				
statement under Section 31(6) of the Highways Act 1980 and a statement under Section 15A(1) of the Commons Act 2006 dated 27/10/15 and two plans. Form CA16 for a formatted: Highlight declaration under Section 31(6) of the Highways Act 1980 dated 27/10/15 and two plans				
statement under Section 31(6) of the Highways Act 1980 and a statement under Section 15A(1) of the Commons Act 2006 dated 27/10/15 and two plans. Form CA16 for a declaration under Section 31(6) of the Highways Act 1980 dated 27/10/15 and two plans.				
statement under Section 31(6) of the Highways Act 1980 and a statement under Section 15A(1) of the Commons Act 2006 dated 27/10/15 and two plans. Form CA16 for a declaration under Section 31(6) of the Highways Act 1980 dated 27/10/15 and two plans.				
statement under Section 31(6) of the Highways Act 1980 and a statement under Section 15A(1) of the Commons Act 2006 dated 27/10/15 and two plans. Form CA16 for a declaration under Section 31(6) of the Highways Act 1980 dated 27/10/15 and two plans.				
statement under Section 31(6) of the Highways Act 1980 and a statement under Section 15A(1) of the Commons Act 2006 dated 27/10/15 and two plans. Form CA16 for a declaration under Section 31(6) of the Highways Act 1980 dated 27/10/15 and two plans.				
Section 31(6) of the Highways Act 1980 and a statement under Section 15A(1) of the Commons Act 2006 dated 27/10/15 and two plans. Form CA16 for a declaration under Section 31(6) of the Highways Act 1980 dated 27/10/15 and two plans.	-			
the Highways Act 1980 and a statement under Section 15A(1) of the Commons Act 2006 dated 27/10/15 and two plans. Form CA16 for a declaration under Section 31(6) of the Highways Act 1980 dated 27/10/15 and two plans. Form CA16 for a declaration under				
statement under Section 15A(1) of the Commons Act 2006 dated 27/10/15 and two plans. Form CA16 for a declaration under Section 31(6) of the Highways Act 1980 dated 27/10/15 and two plans. .		the Highways		
Section 15A(1) of the Commons Act 2006 dated 27/10/15 and two plans. Form CA16 for a Formatted: Highlight declaration under Section 31(6) of the Highways Act 1980 dated 27/10/15 and two plans.			der	
Act 2006 dated 27/10/15 and two plans. Form CA16 for a Geclaration under Section 31(6) of the Highways Act 1980 dated 27/10/15 and two plans. .		Section 15A(1	I) of	
27/10/15 and two plans. Form CA16 for a Formatted: Highlight declaration under Section 31(6) of the Highways Act 1980 dated 27/10/15 and two plans. Form CA16 for a declaration under				
Form CA16 for a Formatted: Highlight declaration under Section 31(6) of the Highways Act 1980 dated 27/10/15 and two plans.		27/10/15 and		
declaration under Section 31(6) of the Highways Act 1980 dated 27/10/15 and two plans.		plans.		
declaration under Section 31(6) of the Highways Act 1980 dated 27/10/15 and two plans.				
declaration under Section 31(6) of the Highways Act 1980 dated 27/10/15 and two plans.				
declaration under Section 31(6) of the Highways Act 1980 dated 27/10/15 and two plans.				
Section 31(6) of the Highways Act 1980 dated 27/10/15 and two plans.				Formatted: Highlight
1980 dated 27/10/15 and two plans.				
27/10/15 and two plans. Form-CA16 for a declaration under			Act	
Form CA16 for a declaration under			two	
declaration under		plans.		
declaration under				

Page 286 of 308

								1000	[I
ENTRY			Management Limited (Company No. 03971954) and in his capacity as xxx.	the plan attached.	since the statement dated 27/10/15 other than those footpaths marked on the plan accompanying this declaration.			1980.	
32 C/PW To be allocated.	1024	23/11/15	 Robert William Gardiner. Little Yeldham Hall, Little Yeldham, Halstead, CO9 4LF. As above. 	1. Land at North End Road, Little Yeldham, registered with title number EX703216 and Land at Hyde Farm, Wood Road, Little Yeldham, CO0 4QX registered with title number EX458152. 2. Grid references:- Land at North End Road: 578058, 239273; Land at Hyde Farm: 576971, 239659.	For the Land at North End Road Little Yeldham: to admit to no public rights of way over the land. For the Land at Hyde Farm, Wood Road: to admit to public footpaths only.	Little Yeldham.	00/00/00	<u>, Deposited under</u> <u>Section 31(6) of</u> <u>the Highways Act</u> <u>1980.</u> <u>Accompanied by</u> <u>a covering letter</u> <u>CHECK-</u> dated <u>19/11/15 from</u> Taylor Vinters LLP, Solicitors, Cambridge, CB4 0DP. Accompanied by a further letter dated 01/12/15 from Taylor Vinters LLP, Solicitors, Cambridge, CB4 0DP.	link
33 C/PW To be allocated.	1025	27/11/15	 Mr John Padfield, on behalf of Mr John Padfield and Mrs Gillian Padfield and in his capacity as joint owner. Oakmead, Great Gregories Lane, Epping, Essex, CM16 4EJ. Mr John Padfield. Mrs Gillian Padfield. Addresses as above. 	 1. 15.6 Hectares of farmed land, with Ivy Chimneys/Epping to the north, M25 motorway to the south, and London Underground (Central Line) to the east, in Epping Parish. 2. Grid reference:- 545698, 200758. 	To admit to public footpaths only.	Epping.	00/00/00	Deposited under Section 31(6) of the Highways Act 1980. Accompanied by an email dated 27/11/15 from John Padfield.	link
34 C/PW To be allocated.	1026	23/12/15	1. Barbera Jane Carter on behalf of the joint owners of the land and in her capacity as <u>a</u> <u>j</u> Joint Oowner of the land. East Dalcover House, Makerstoun,	 Predominately arable field, known as land at Rush Green, Clacton, Essex (postcode not known). No postcode stated. Grid reference:- 	To admit to no public rights of way over the land.	Clacton.	00/00/00	Deposited under Section 31(6) of the Highways Act 1980. Accompanied by a covering letter dated 10/12/15 from Robinson &	link

	the Highways Act 1980 dated undated and plan.	
	Form CA16 for a	Formatted: Font color: Auto
	statement under Section 31(6) of	
	the Highways Act	Formatted: Not Highlight
	1980 dated	
	02/11/15 and two	
	plans, one titled "Title number	
	EX703216" and	
	one titled "Title	
	number	
	EX458152".	
_	Form CA16 for a	
	statement under	
	Section 31(6) of	
	the Highways Act	
	1980 dated	
	27/11/15 and plan.	
	Pian.	
	Form CA16 for a	
	statement under	
	Section 31(6) of	
_		Formatted: Font color: Auto
	1980 dated 05/12/15 and	
	plan titled "Land	
	At Rush Green	

Page 288 of 308

r					1	1			
			Kelso, TD5 7PD. 2. The joint owners of the land: Mr D. Meek, 2 Wellswood Park, Torquay, Devon, TQ1 2QB; Mr I. Meek, 10 Brownscombe Close, Marldon, Paignton, Devon, TQ3 1LU; Mrs G. Turner, Orchard House, Olchard, Newton Abbot, Devon, TG12 3GX; Mr D. Brown, Dairy House Farm, Great Holland, Frinton- on-sea, Essex, CO13 0EX; Mrs R. Davey, Longwood Lodge, Whites Hill, Stock, Essex, CM4 9QB; Dr M. Clark, 208 Kirkstall Lane, Headingley, Leeds, LS5 2AB; Mrs J. Richardson, 3 Elmridge, Leigh, Lancashire, WN7 1HN; Mrs B. Carter, East Dalcover-(<i>sic</i>) House, Makerstoun, Kelso, TD5 7PD, <u>t-he</u> joint owners of the land.	TM157147.				Hall LLP, Little Blakenham, Ipswich, IP8 4JU.	
36 C/PW To be allocated.	1027	06/01/16	 James Mugleston, on behalf of OK Mugleston & Son and in his capacity as agent. Hammonds Farm, Stapleford Tawney, Nr Romford, Essex, RM4 1RR. OK Mugleston & Son. Address as above. 	1. Arable Agricultural land at Hammonds Farm, Stapleford Tawney, Essex, RM4 1RR; Arable Agricultural land to North of Hook Lane at Blackbush Farm, Hook Lane, Stapleford Tawney, Essex, RM4 1EL; Arable Agricultural land to South of Hook Lane at Blackbush Farm, Hook Lane, Stapleford Tawney, Essex, RM4 1EL; Arable Agricultural land at Olives Farm,	To admit to public footpaths only; to bring to an end any period during which persons may have indulged as of right in lawful sports and pastimes on the whole or any part of the land shown outlined in Red on the accompanying maps referenced above.	Lambourne; Stapleford Abbotts.	00/00/00	Deposited under Section 31(6) of the Highways Act 1980 and Section 15A(1) of the Commons Act 2006. Accompanied by a covering letter dated 04/01/16 from OK Mugleston & Son, Stapleford Tawney, Essex, RM4 1RR. The landholding comprises four parcels.	link

Page 289 of 308

C/PW 1029 28/01/16 1. Land to the West To admit to public Ardleigh; 00/00/00 Deposited under link, Form CA16 for a Formatted: Not Highlight To be allocated C.G Gooch Will Trust Slough Lane, bring to an end Elmstead, any period during 1980 and the Highways Act Section 31(6) of Formatted: Highlight Trustee, Colchester, Essex, Colchester, Essex, which persons Section 15A(1) of 1980 and formatted: Font color: Auto Fen Chase, Land to the East of indulged as of Accompanied by Section 15A(1) of 1980 and a Formatted: Font color: Auto Fen Chase, Land to the East of indulged as of Accompanied by Section 15A(1) of Formatted: Font color: Auto Colchester, Socian 16A(1) Accompanied by Act 2006, Section 15A(1) of Formatted: Font color: Auto Elmstead, Slough Lane and right in lawful Accompanied by Section 15A(1) of Formatted: Font color: Auto Colchester, Socian 16A(1) Colchester, Essex, Socian 16A(1) Formatted: Font color: Auto Formatted: Font color: Auto Colchester, <	37 C/PW To be allocated.	1028	18/01/16	1. Michael Anderson, Partner, for Strutt & Parker LLP, authorised agents for and on behalf of Jo-Ann Surguy and in his capacity as land agent. Strutt & Parker LLP, Coval Hall, Rainsford Road, Chelmsford, Essex, CM1 2QF. 2. Jo-Ann Surguy. Address as above.	Murthering Lane, Stapleford Abbotts, Essex, RM4 1JT. 2. Grid references:- Hammonds Farm:- TQ 497 968; Blackbush Farm (North):- TQ 487 955; Blackbush Farm (South):- TQ 491 952; Olives Farm:- TQ 514 951. 1. Land at Withies Green Farm, Cressing, Essex, CM77 8DY. 2. Grid references:- Parcel 1: TL795229 - Land to the west of Hollies Road in Cressing and Bradwell. Parcel 2: TL802225 - Land to the east of Hollies Road, Bradwell.	footpaths only; to bring to an end any period during which persons may have indulged as of right in lawful sports and pastimes on the whole or any part of the land shown delineated red on the accompanying	Bradwell; Cressing.	00/00/00	Deposited under Section 31(6) of the Highways Act 1980 and Section 15A(1) of the Commons Act 2006. Accompanied by a covering letter dated 15/01/16 from Strutt and Parker LLP, Chelmsford, CM1 2QF. The landholding comprises two	link	Form CA16 for a statement under Section 31(6) of the Highways Act 1980 and a statement under Section 15A(1) of the Commons Act 2006 dated 15/01/16 and plan titled "Land at Withies Green, Cressing (Form CA16)".	
C/PW 1029 28/01/16 1. Charles Nicholas 1. Land to the West To admit to public Ardleigh, footpaths only; to Ool/0000 Deposited under Sooch on behalf of The statement under Form Edst Not Highlight To be allocated, 0. C G Gooch Will Trust Slough Lane, bring to an end Elmstead, the Highways Act Section 31(6) of formatted: font cloir: Auto Trustee, C G Gooch Will Trust, Slough Lane, bring to an end Elmstead, 1980 and the Highways Act Section 31(6) of Trustee, Colchester, Essex, which persons Section 15(1) of 1980 and a formatted: font cloir: Auto C/o Fen Farm, Colchester, Essex, may have the Commons statement under Colchester, Slough Lane and indulged as of Act 2006, aldted formatted: font cloir: Auto Formatted: Too cloir: Auto Formatted, font cloir: Auto Formatted: font cloir: Auto Formatted: font cloir: Auto Colchester, North of Colchester sports and acovering letter Act 2006 dated Colchester, Essex, Road, Elmstead, of the land shown patimes on the g Gooch Will Trust, Blossomwood Farm, of the land shown of the land shown Parker LLP, G Gooch Will Trust,						map.						Formatted: Not Highlight
Lor W NU23 Zord Middle International control on behalted of The conditional control on the statement under stateme									parceis.			Formatted: Font color: Auto
To be allocated, Gooch on behalf of The C G Gooch Will Trust Of Peacock Farm, Sough Lane, footpaths only; to bring to an end and jn his capacity as Gooch on behalf of The Singh Lane, of oppaths only; to bring to an end and jn his capacity as Colchester, Essex, Which persons Section 31(6) of the Highlymax Act statement under the Highlymax Act Formatted: Highlight Trustee, C/o Fen Farm, Fen Chase, Colchester, Essex, Land to the East of Elimstead, may have Section 15A(1) of 1980 and a Formatted: Fort color: Auto Yernatted: Fort color: Auto Fen Chase, Sough Lane, and may have Act 2006, Section 15A(1) of 1980 and a Formatted: Fort color: Auto Colchester, Elimstead, COchester, Essex, CO7 7ER. Sough Lane and right in lawful Sough Lane and right in lawful sports and Colchester, Essex, Sports and Pastimes on the Sough Lane (Colr Farm, Colchester, Essex, Sports and pastimes on the tand at a covering letter form Strutt and Dian titled "The C G Gooch Will Formatted: Fort color: Auto Trust. Blossomwood Farm, Address as above. Of the land shown Parker LLP, Dissomwood Farm, Emstead, Colchester, Essex, accompanying Colchester, Essex, accompanying Chemastord, Chemastord, Chemastord, Chemastord, Chemastord, Chemastord, D1". Trust Plan 01 of D1". Formatted: Not Highlight	C/PW	1029	28/01/16	1 Charles Nicholas	1 Land to the West	To admit to public	Ardleigh:	00/00/00	Deposited under	link	Form CA16 for a	Formatted: Not Highlight
C G Gooch Will Trust Slough Lane, bring to an end Elmstead. the Highways Act Section 31(6) of formattel: Highlight and in his capacity as Elmstead, any period during 1980 and the Highways Act Section 31(6) of formattel: Highlight Trustee, Colchester, Essex, which persons Section 15A(1) of 1980 and the Highways Act formattel: Font color: Auto C/O Fen Farm, CO/7 7BE; may have the Commons statement under formattel: Font color: Auto Fen Chase, Land to the East of indulged as of Act 2006. Section 15A(1) of formattel: Font color: Auto Colchester, Slough Lane and right in lawful Accompanied by Act 2006. Section 15A(1) of formattel: Font color: Auto Colchester, North of Colchester sports and accovering letter Act 2006. formattel: Font color: Auto CO7 7ER. Colchester, Essex; whole or any part form strutt and plan titled "The C formattel: Font color: Auto Trust, Blossomwood Farm, Utilined in red on CMI 2QF, Trust - Plan 01 of O1". Address as above. Elmste		1020	20/01/10					<u></u>		<u></u>		Formatted: Highlight
and jn his capacity as Elmstead, any period during 1980 and the Highways Act Formatted: Font color: Auto Trustee, Colchester, Essex, which persons Section 15A(1) of 1980 and a Formatted: Font color: Auto C/o Fen Farm, C/O 7 /BE, may have the Commons statement under Fen Chase, Land to the East of indulged as of Act 2006. Section 15A(1) of Elmstead, Slough Lane and right in lawful sports and Accompanied by Act 2006 dated Colchester, North of Colchester sports and pastimes on the dated 25/01/16 13/01/16 and Formatted: Font color: Auto Colchester, North of Colchester sports and pastimes on the G Gooch Will G Gooch Will Formatted: Font color: Auto Z. The C G Gooch Will Land at of the land shown Parker LLP, G Gooch Will G Gooch Will Trust Blossomwood Farm, otthed in red on Chelmsford, Chelmsford, Ot. Formatted: Worlderline Colchester, Essex, accompanying Trust Plan 01 of Ot. Formatted: Worlighight												Formatted: Highlight
C/o Fen Farm, Fen Chase, Elmstead,CO7 7BE; I and to the East of Slough Lane and Slough Lane and Ochester, Essex,may havethe Commonsstatement under Act 2006.Formatted: Font color: AutoColchester, Essex, OC 7 TER. C. Trust, Address as above.North of Colchester Pastimes on the Ochester, Essex; Hole or any part the accompanyingAccompanied by a covering letter dated 25/01/16 from Strutt and Parker LLP,the Commons Act 2006 dated 13/01/16 auf pastimes on the pastimes on the pastimes on the of the land shownAccompanied by a covering letter dated 25/01/16 from Strutt and Parker LLP,the Commons Act 2006 dated 13/01/16 auf pastimes on the pastimes on the pastimes on the colchester, Essex; whole or any part the accompanyingAccompanied by a covering letter dated 25/01/16 from Strutt and Parker LLP,Statement under Section 15A(1) of formatted: Font color: AutoFormatted: Font color: Auto Formatted: Font color: AutoFormatted: form atted is ned on the accompanyingAct 2006.Trust - Plan 01 of 01".Formatted: Font color: Auto Formatted: Font color: AutoOutlined in red on the accompanyingChelmsford, CM1 2QF. The landholdingTrust - Plan 01 of 01".Formatted: Font color: AutoFormatted: Not HighlightAccompanyingThe landholdingThe landholdingTrust - Plan 01 of 01".				and in his capacity as							the Highways Act	Formatted: Font color: Auto
Fen Chase, Land to the East of indulged as of Act 2006. Section 15A(1).of Formatted: Font color: Auto Elmstead, Slough Lane and right in lawful sports and a covering letter Act 2006 dated formatted: Font color: Auto Colchester, North of Colchester sports and pastimes on the a covering letter dated 25/01/16 13/01/16 and plan titled "The Colchester Formatted: Font color: Auto Cor, 7ER. Colchester, Essex; whole or any part of the land shown Parker LLP. G Gooch Will Formatted: Font color: Auto Trust. Blossomwood Farm, outlined in red on the CM1 2QF. The landholding Trust - Plan 01 of formatted: Not Highlight Address as above. Elmstead, accompanying accompanying The landholding O1". Formatted: Not Highlight						which persons					1980 and a	Formatted: Font color: Auto
Elmstead, Colchester, Essex, 2. The C G Gooch WillSlough Lane and North of Colchester Essex, 2. The C G Gooch Willright in lawful sports and pastimes on the Whole or any part of the land shownAccompanied by a covering letter dated 25/01/16 from Strutt and Parker LLP,the Commons Act 2006 dated 13/01/16 and plan titled "The C G Gooch WillFormatted: Font color: AutoTrust.Blossomwood Farm, Elmstead, Colchester, Essex, accompanyingoutlined in red on the accompanyingChelmsford, CM1 2QF. The landholdingTrust - Plan 01 of 01".Formatted: Work HighlightFormatted: Not Highlight					Ma							Formatted: Font color: Auto
Colchester, Essex, COT 7ER. North of Colchester Essex, COT 7ER. North of Colchester Essex, COT 7ER. Sports and pastimes on the whole or any part of the land shown a covering letter dated 25/01/16 from Strutt and Parker LLP, Act 2006 dated 13/01/16 and plan titled "The C G Gooch Will Formatted: Not Wighlight Trust. Blossomwood Farm, Address as above. outlined in red on the Colchester, Essex, Address as above. outlined in red on the accompanying outlined in red on the accompanying Chelmsford, CM1 2QF. The landholding Trust - Plan 01 of 01". Formatted: Not Highlight												Formatted: Font color: Auto
Essex, CO7 7ER. Road, Elmstead, CO7 7ER. pastimes on the whole or any part of the land shown dated 25/01/16 from Strutt and Parker LLP, 13/01/16 and plan titled "The C G Gooch Will Formatted: Not Highlight Trust. Blossomwood Farm, Address as above. outlined in red on the accompanying outlined in the accompanying outlined in the the the the the the the the the the												Formatted: Font color: Auto
CO7 7ER. Colchester, Essex; whole or any part from Strutt and plan titled "The C Formatted: Font color: Auto 2. The C G Gooch Will Trust. and at of the land shown of the land shown Parker LLP, G Gooch Will Formatted: Font color: Auto Address as above. Elmstead, outlined in red on the outlined in red on CM1 2QF. 01". Formatted: Not Highlight Formatted: Not Highlight Colchester, Essex, accompanying accompanying The landholding The landholding Formatted: Not Highlight												Formatted: Not Highlight
2. The C G Gooch Will Land at of the land shown Parker LLP, G Gooch Will Formatted: Font color: Auto Trust. Blossomwood Farm, outlined in red on Chelmsford, Trust - Plan 01 of Formatted: Font color: Auto Address as above. Elmstead, outlined in red on the CM1 2QF. 01". Formatted: Not Highlight												Formatted: Font color: Auto
Trust. Blossomwood Farm, outlined in red on Chelmsford, Trust - Plan 01 of Formatted: Font color: Auto Address as above. Elmstead, the accompanying The landholding The landholding Trust - Plan 01 of Formatted: Font color: Auto												Formatted: Font color: Auto
Address as above. Elmstead, Colchester, Essex, Dissonwood ram, the Oddimed in red on the Oddimed in red on CM1 2QF. Other institution The landholding Officinity of the content of the												Formatted: Font color: Auto
Colchester, Essex, accompanying The landholding												•
									-			
Land at Tye Farm,												
Elmstead,					Elmstead.				-			

Page 290 of 308

	1			Colchester, Essex,]
	1			CO7 7AX;			· · ·				Formatted: Font color: Auto
	1	1		Land at Park Farm,							Formatted: Font color: Auto
	1			Elmstead,			I				Formatted: Not Highlight
	1	1		Colchester, Essex,	1			1			
	1	1		<u>CO7 7BA.</u>							Formatted: Font color: Auto
	1			2. Grid references:-	1		'	1			
	1			<u>TM040256;</u>	1		'	1			
	1	1		<u>TM039248;</u>	1		'	1			
	1	1		<u>TM048249;</u>	1		'	1			
	1	1		<u>TM049241;</u> TM041241	1		'	1			
	1	1		<u>TM041241.</u>	1		'	1			
C/PW	1030	28/01/16	1. Michael Pudney.	1. Land at West	To admit to public	St Lawrence;	00/00/00	Deposited under	link	Eorm CA16 for a	Formatted: Font color: Auto
	1030	20/01/10	West Newlands Farm,					Section 31(6) of	<u>III IK</u>		
To be allocated.	1	1	St Lawrence,		footpaths only; to bring to an end	<u>Steeple.</u>	I	the Highways Act		statement under Section 31(6) of	Formatted: Font color: Auto
	1	1	Southminster,		any period during			1980 and		the Highways Act	Competende Conte Italia
▲	I	1	Essex,		which persons		·'	Section 15A(1) of			
	1		CM0 7LL.		may have			the Commons			Formatted: Font color: Auto
	1	1	2. As above.		indulged as of			Act 2006.		Section 15A(1) of	Formatted: Font color: Auto
	1	1	2. 13 0000.		right in lawful			Accompanied by		the Commons	
	1	1			sports and		'	a covering letter			Formatted: Font color: Auto
	1	1						dated 25/01/16			Formatted: Font color: Auto
	1	1			whole or any part		, j	from Strutt and		the state of the state	Formatted: Font color: Auto
.	1	1			of the land shown		, j	Parker LLP,		titled "Michael	
.	1	1			outlined in red on		, j	Chelmsford,		Pudney - West	Formatted: Underline, Font color: Auto
.	1	1			the		, j	CM1 2QF.			Formatted: Font color: Auto
.	1	1			accompanying		, j	The landholding			
.	1	1			maps.			comprises six			Formatted: Font color: Auto, Not Highlight
	1	1		North of St Lawrence			, j	parcels.			
.	1	1	· ·	Hill, St Lawrence,	1		· · · · · · · · · · · · · · · · · · ·				Formatted: Font color: Auto
	1	1		Southminster, Essex;			,,				
	1	1		Land to the North of	1		'	1			
	1	1		Steeple Road, St	1		'	1			
	1	1		Lawrence,	1			1			
	1	1		Southminster, Essex;	1			1			
,	1	1		Land to the South of	1			1			
,	1	1	· ·	The Street, Steeple,	1		, I ,	1			
.	1	1	· ·	Essex, CM0 7LF.	1		, I ,	1			
.	1	1	· ·	2. Grid references:-	1		, I ,	1			
.	1	1	· ·	<u>TL950031;</u>	-		·'	1			Formatted: Font color: Auto
	1	1	· ·	<u>TL963048;</u> TL960046;	1		, , , , , , , , , , , , , , , , , , ,	1			
,	1	1		<u>TL960046;</u> TL960042;	1		, j	1			
.	1	1	· ·	<u>TL960043;</u> TL048038;	1		, I I I I I I I I I I I I I I I I I I I	1		5	Formatted: Font color: Auto
,	1	1		<u>TL948038;</u> TL937029,	1		, j	1			Formatted: Font color: Auto
,	1	1	· ·	<u>1L937029.</u>			·'	1		/ >	Formatted: Font color: Auto
<u>C/PW</u>	1031	28/01/16	1. Beatrice Ramsay for	1. The Lyston Estate,	To admit to public	<u>Foxearth;</u>	00/00/00	Deposited under	link		Formatted: Font color: Auto
To be allocated.		20/01/10	Strutt and Parker LLP,		footpaths only; to			Section 31(6) of			Formatted: Font color: Auto
	1		authorised agents for		bring to an end		/	the Highways Act		0 1 04/0)	
,	1	1	and on behalf of the		any period during	A	P	1980 and		the Llinkursue Act	Formatted: Font color: Auto
]	·			diry ponoa admig					<u>the righterer</u>	Formatted: Font color: Red

Page 291 of 308

· · · · · · · · · · · · · · · · · · ·						1					
			New England Company	Parcel 1 - CO10 7JA;	which persons			Section 15A(1) of		1980 and a	Formatted: Font color: Auto
			(A Charity) and in her	Parcel 2 - CO10 7HZ;	may have			the Commons		statement under	
			capacity as Land Agent.	Parcel 3 - CO10 7HT;	indulged as of			Act 2006.			Formatted: Font color: Auto
			Strutt and Parker LLP,	Parcel 4 - CO10 7HX;	right in lawful			The landholding		the Commons	Formatted: Font color: Auto
			Coval Hall,	Parcel 5 - CO10 7HS;	sports and			comprises six		Act 2006 dated	Formatted: Font color: Auto
			Rainsford Road,	Parcel 6 - CO10 7HR.	pastimes on the			parcels.		27/01/16 and and	Formatted: Font color: Auto
			Chelmsford,	2. Grid references:-	whole or any part					plan titled "The	Formatted: Font color: Auto
			Essex, CM1 2QF.	Parcel 1 - TL836450; Parcel 2 - TL837459;	of the land shown Outlined and					Lyston Estate".	Formatted: Font color: Auto
			2. The New England	Parcel 3 - TL843451;	hatched in red						Formatted: Font color: Auto
			Company (A Charity).	Parcel 4 - TL851456;	(excluding that						Formatted: Font color: Auto
			Address as above.	Parcel 5 - TL854444;	outlined/hatched						Formatted: Font color: Auto
				Parcel 6 - TL853441.	in yellow) on the						Formatted: Font color: Auto
					accompanying						Formatted: Font color: Auto
				^	map.					// ////	Formatted: Font color: Auto
											Formatted: Font color: Auto
<u>C/PW</u>	1032	<u>28/01/16</u>	1. Beatrice Ramsay for	1. 3 Parcels of land at	To admit to public	Goldhanger;	00/00/00	Deposited under	link	Form CA16 for a	Formatted: Font color: Auto
To be allocated.			Strutt and Parker LLP,	Beckingham Hall &	footpaths and	Tolleshunt Major.		Section 31(6) of		statement under	Formatted: Font color: Auto
			authorised agents for	Follyfaunts Farm,	public bridleways			the Highways Act		Section 31(6) of	Formatted: Font color: Add
			and on behalf of the	Church Road,	only; to bring to			<u>1980 and</u>		the Highways Act	Formatted: Font color: Red
▲			New England Company	Tolleshunt Major,	an end any			Section 15A(1) of		<u>1980 and a</u>	Formatted: Font color: Red
			(A Charity) and in her	Maldon, CM9 8AW as	period during			the Commons		statement under	
			capacity as Land Agent.	follows:	which persons			Act 2006.		Section 15A(1) of	Formatted: Font color: Auto
			Strutt and Parker LLP,	Parcel 1: Land	may have			The landholding		the Commons	Formatted: Font color: Auto
			<u>Coval Hall,</u> Rainsford Road,	encircling Rockley`s Farm, Tolleshunt	indulged as of right in lawful			comprises three		Act 2006 dated 27/01/16 and	Formatted: Font color: Auto
			Chelmsford,	Major, CM9 8AW;	sports and			parcels.		plan titled	Formatted: Font color: Auto
			Essex,	Parcel 2: Land	pastimes on the					"Beckingham Hall	Formatted: Font color: Auto
			CM1 2QF.	adjacent to	whole or any part					and Follyfaunts	Formatted: Font color: Auto
			2. The New England	Beckingham Hall,	of the land shown					Farm".	Formatted: Font: Italic
			Company (A Charity).	Tolleshunt Major,	outlined and					· · · · · · · · · · · · · · · · · · ·	Formatted: Font color: Auto
			Address as above.	CM9 8AW;	hatched in red on						
				Parcel 3: Land north	the						
				of Tolleshunt D`arcy	accompanying						
				Road, CM9 8AW.	map.						
				2. Grid references:-							Formatted: Font color: Auto
				Parcel 1 - TL904105;							
				Parcel 2 - TL911110;							
	4000	04/00/40	A Ma lass - 11: 11	Parcel 3 - TL909115.	Televisit (s. 191	Deshferd	00/00/00	Denestration	1.5-1.		
<u>C/PW</u>	1033	<u>01/02/16</u>	<u>1. Mr James Harold</u>	1. Land surrounding	To admit to public	Rochford;	00/00/00	Deposited under	Link	Form CA16 for a	
To be allocated.			Donaldson Rankin on behalf of Little Hall	Little Stambridge Hall, Little	footpaths and public bridleways	Stambridge.		Section 31(6) of the Highways Act		statement under Section 31(6) of	Formatted: Font color: Auto
			Farms Ltd and in his	Stambridge Hall	only; to bring to			1980 and			Formatted: Font color: Auto
			capacity as Director and	Lane, Rochford, SS4	an end any			Section 15A(1) of		1980 and a	
			Ms Alicia Jane Rankin	1EW; Land west of	period during			the Commons		statement under	
			on behalf of Little Hall	Mill Lane,	which persons			Act 2006.		Section 15A(1) of	
			Farms Ltd and in her	Stambridge,	may have			Accompanied by		the Commons	Formatted: Font color: Auto
			capacity as Company	Rochford, SS4 2AA;	indulged as of			a covering letter		Act 2006 dated	
			Secretary.	Land east of Mill	right in lawful			dated 27/01/16		<u>17/12/15 and</u>	
			Little Hall Farms Ltd,	Lane, Stambridge,	sports and			from Whirledge &		plan titled	
			Little Stambridge Hall,	Rochford, SS4 1DT.	pastimes on the			Nott, Eight Ash		"JAMES	
I											

Page 292 of 308

<u>г т</u>			Deebford	2. Grid references:-	whole or envirent			Croop		т
			Rochford, Essex. SS4 1EW. 2. Little Hall Farms Ltd, Address as above.	<u>Z. Glid references:-</u> <u>TQ890918;</u> <u>TQ885904;</u> <u>TQ891904.</u>	whole or any part of the land shown outlined red on the accompanying map.			Green, Colchester, CO6 <u>3PT.</u> The landholding comprises three parcels. A previous Statement for this landholding is catalogued under C/PW 347.		
<u>C/PW</u> <u>To be allocated.</u>	1034	<u>01/02/16</u>	<u>1. Charles Nicholas</u> <u>Gooch.</u> <u>Fen Farm,</u> <u>Fen Chase,</u> <u>Elmstead,</u> <u>Colchester,</u> <u>Essex,</u> <u>CO7 7ER.</u> <u>2. As above.</u>	1. Land at Fen Farm, Fen Chase, Elmstead, Colchester, Essex, CO7 7ER; Land at Lodge Farm, Wivenhoe, Colchester, Essex, CO7 9HU; 2. Grid references:- TM039230; TM037239; TM037239; TM036234; TM056234; TM056234; TM058247; TM038238; TM054249.	To admit to public footpaths only; to bring to an end any period during which persons may have indulged as of right in lawful sports and pastimes on the whole or any part of the land shown outlined in red on the accompanying map.	<u>Elmstead;</u> <u>Wivenhoe.</u>	00/00/00	Deposited under Section 31(6) of the Highways Act 1980 and Section 15A(1) of the Commons Act 2006. Accompanied by a covering letter dated 25/01/16 from Strutt and Parker LLP, Chelmsford, CM1 2QF. The landholding comprises eight parcels.	link	
38 C/PW To be allocated. Incomplete information sont - 18, not 3 descriptions required for 18 parcels. Awaiting further information from Strutt and Parker 05/0216.	1035	01/02/16	 Clive Richard Hopkins on behalf of Mr C Gooch Interest in Possession Trust for <u>C</u> <u>N Gooch C N Gooch</u> and in his capacity as Trustee. C/o Fen Farm, Fen Chase, Elmstead, Colchester, Essex, CO7 7ER. Mr C Gooch Interest in Possession Trust for C N Gooch. Address as above. 	1. Land at Home Farm, Elmstead Road, Colchester, Essex, CO4 3SE; Land at Cross Farm, Colchester Road, Wivenhoe, Colchester, Essex, CO7 9HT; Land at Fen Farm, Fen Chase, Elmstead, Colchester, Essex, CO7 7ER. 2. Grid references:- TM036254; TM032244; TM039245; TM041245; TM041245; TM056246; TM058249; TM057245;	To admit to public footpaths only; to bring to an end any period during which persons may have indulged as of right in lawful sports and pastimes on the whole or any part of the land shown outlined in red on the accompanying map.	Ardleigh; Colchester; Elmstead; Wivenhoe.	00/00/00	Deposited under Section 31(6) of the Highways Act 1980 and Section 15A(1) of the Commons Act 2006. Accompanied by a covering letter dated 25/01/16 from Strutt and Parker LLP, Chelmsford, CM1 2QF. The landholding comprises eighteen parcels.	link	

HAROLD DONALDSON RANKIN" and "ALICIA JANE RANKIN" and signed by each.	
(Formatted: Font color: Auto
Form CA16 for a statement under Section 31(6) of the Highways Act 1980 and a statement under Section 15A(1) of the Commons Act 2006 dated 13/01/16 and plan titled "Charles Nicholas Gooch - Plan 01 of 01".	
Plan 01 of 01".	Formatted: Left Formatted: Not Highlight

Page 293 of 308

				TM058238; TM061235; TM058232; TM059231; TM035242; TM037239; TM041238; TM041238; TM038232; TM026234; TM025233; TM022239.						
C/PW llocated.	1036	05/02/16	1. <u>Barbera Jane Carter</u> on behalf of the joint owners of the land and	2. Predominately arable field, known as land at Rush Green,	To confirm the deposit of a statement and	Clacton.	00/00/00	Deposited under Section 31(6) of the Highways Act	link	
			in her capacity as a joint owner of the land. Barbera Jane Carter on	Clacton, Essex (postcode not known).	plan <mark>s on</mark> 21/12/15; to admit to no			1980. Accompanied by a covering letter		
			behalf of the joint owners of +	No postcode stated. 2. Grid reference:-	additional public rights of way			dated 01/02/16 from Robinson &		
			East Dalcove House, Makerstoun, Kelso, TD5 7PD. 2. The joint owners of the land:- Mr D. Meek, 2 Wellswood Park, Torquay, Devon, TQ1 2QB; Mr I. Meek, 10 Brownscombe Close, Marldon, Paignton, Devon, TQ3 1LU; Mrs G. Turner, Orchard House, Olchard, Newton Abbot, Devon, TG12 3GX; Mr D. Brown, Dairy House Farm, Great Holland, Frinton- on-sea, Essex, CO13 0EX; Mrs R. Davey, Longwood Lodge, Whites Hill, Stock, Essex, CM4 9QB; Dr M.	TM157147.	since_the statement dated 21/12/15. ; to admit to no additional public rights of way since the statement dated 27/10/15 other than those footpaths marked on the plan accompanying this declaration.			Hall LLP, Little Blakenham, Ipswich, IP8 4JU.		
			Clark, 208 Kirkstall Lane, Headingley, Leeds, LS5 2AB; Mrs J. Richardson, 3 Elmridge, Leigh, Lancashire, WN7 1HN; Mrs B. Carter, East Dalcove r (sic) House, Makerstoun,							

_	Form CA16 fo	or a	Formatted: Not Highlight
	Section 31(6)	of	Formatted: Highlight
	the Highways	Act	
	1980 dated		
	22/01/16. No		Formatted: Font: Italic
	plan.	ſ	Formatted: Font color: Auto, Highlight
-	•		Formatted: Font color: Auto, Highlight

Page 294 of 308


			Kelso, TD5 7PD ., <u>the</u>								Formatted: Not Highlight
			joint owners of the land.								
											7
<u>C/PW</u>	1037	<u>19/02/16</u>	<u>1. Scott John Norris, W</u>	<u>1. Land at Cow Farm,</u>	To admit to public		00/00/00	Deposited under	link	Form CA16 for a	Formatted: Font color: Auto
To be allocated.			H Norris & Sons.	Frog Street,	footpaths and	Brentwood;		Section 31(6) of		statement under	Formatted: Font color: Auto
			Cow Farm,	Doddinghurst,	public bridleways	Doddinghurst;		the Highways Act		Section 31(6) of	Formatted: Font color: Auto
_			Frog Street,	Brentwood, Essex,	only; to bring to	Kelvedon Hatch.		1980 and		the Highways Act	Formatted: Font: Italic
			Doddinghurst,	CM15 0JJ;	an end any			Section 15A(1) of		<u>1980 and a</u>	
			Brentwood,	Land to the South	period during			the Commons		statement under	
			Essex, CM15 0JJ.	West of Furze Wood and North of Stocks	which persons may have			Act 2006. Accompanied by		Section 15A(1) of the Commons	
			2. As above.	Lane;	indulged as of			a covering letter		Act 2006 dated	
			2. 13 0000.	Land at Dagwood	right in lawful			dated 16/02/16		<u>12/02/16 and</u>	Formatted: Font color: Auto
				Farm, Warren Lane,	sports and			from Strutt and		plan titled "W H	Formatted: Font color: Auto
				Doddinghurst,	pastimes on the			Parker LLP,		Norris & Sons".	Formatted: Font color: Auto
				Brentwood, Essex,	whole or any part			Chelmsford,			Formatted: Font color: Auto
				CM15 0JD;	of the land shown			CM1 2QF.			<u></u>
				Land to the east of	outlined red on			The landholding			Formatted: Font color: Auto
				Days Lane;	the			comprises six			Formatted: Font color: Auto
				Land to the North of	accompanying			parcels.			Formatted: Font color: Green
				Wyatts Green Road	<u>map.</u>						Formatted: Font color: Auto
				and West of							Formatted: Font color: Auto
				Mountnessing Road;							
				Land to the South							
				East of Timberland							
				Farm, Solid Lane,							
				Doddinghurst,							
				Brentwood, Essex,							
				<u>CM15 0JF.</u>							
				2. Grid references:-							Formatted: Font color: Auto
				<u>TQ576981;</u>							Formatted: Font color: Auto
				<u>TQ581984;</u> TO585070;							
				<u>TQ585979;</u> TQ592979;							
				<u>TQ608990;</u>							
				<u>TQ581970.</u>							
				10001010.							Formatted: Font color: Green
C/PW	1038	22/02/16	1. Beatrice Ramsay for	1. 1 Parcel of land at	To admit to public	Great and Little	00/00/00	Deposited under	link	Form CA16 for a	Formatted: Font color: Auto
To be allocated.	1000	<u></u>	Strutt and Parker LLP,	Great Leighs,	footpaths only; to	Leighs.	00/00/00	Section 31(6) of	<u></u>	statement under	Formatted: Font color: Auto
			authorised agents for	Chelmsford, Essex	bring to an end			the Highways Act		Section 31(6) of	Formatted: Font color: Auto
			and on behalf of the	CM3 1NP.	any period during			1980 and		the Highways Act	
			Trustees of the	2. Grid reference:-	which persons			Section 15A(1) of		1980 and a	
			Fulbournes Settlement	Parcel 1 - TL732173.	may have			the Commons		statement under	
			and in her capacity as		indulged as of			<u>Act 2006.</u>		Section 15A(1) of	
			Land Agent.		right in lawful			Accompanied by		the Commons	
			Strutt and Parker LLP,		sports and			an undated		Act 2006 dated	
			Coval Hall,		pastimes on the			compliments slip		<u>19/02/16 and</u>	Formatted: Font color: Auto
			Rainsford Road,		whole or any part			from Strutt and		plan titled	
			Chelmsford,		of the land shown			Parker LLP,		<u>"Trustees of the</u>	Formatted: Font color: Auto
			Essex,		outlined in red on			Chelmsford,		<u>Fulbournes</u>	

Page 295 of 308

					-		· · · · · · · · · · · · · · · · · · ·				_
			<u>CM1 2QF.</u>		<u>the</u>			<u>CM1 2QF.</u>		Settlements Land	
			2. The Trustees of the		accompanying					at Great Leighs".	Formatted: Font color: Auto
			Fulbournes Settlement.		<u>map.</u>						Formatted: Font color: Auto
			Address as above.								Formatted: Font color: Auto
<u>C/PW</u>	1039	<u>22/02/16</u>	1. Beatrice Ramsay for	1. 8 Parcels of land at	To admit to public		00/00/00	Deposited under	link		Formatted: Font color: Auto, Not Highlight
To be allocated.		A	Strutt and Parker LLP,	Lyons Hall Estate,	footpaths and	Great and Little		Section 31(6) of			Formatted: Font color: Auto
			authorised agents for	Great Leighs,	public bridleways	Leighs;		the Highways Act		Section 31(6) of	Formatted: Font color: Red
_			and on behalf of Tritton	Chelmsford, Essex	only; to bring to	Little Waltham.		1980 and		the Highways Act	Formatted: Font color: Auto
			Farming Partnership	CM3 1PL.	an end any			Section 15A(1) of		<u>1980 and a</u>	Formatted: Font color: Auto
			LLP and in her capacity as Land Agent.	<u>Parcel 1 - Land west</u> of A131, CM3 1LZ;	period during which persons			the Commons Act 2006.		statement under Section 15A(1) of	Formatted: Font color: Red
			Strutt and Parker LLP,	Parcel 2 - Land west	may have			The landholding		the Commons	Formatted: Font color: Auto
			Coval Hall,	of A131, CM3 1LY;	indulged as of			comprises eight		Act 2006 dated	Formatted: Font color: Auto
			Rainsford Road,	Parcel 3 - Land	right in lawful			parcels.		19/02/16 and	Formatted: Font color: Auto
			Chelmsford,	surrounding Lyons	sports and						Formatted: Font color: Auto, Not Highlight
			Essex,	Hall Wood, CM3	pastimes on the			▲		Farming	Formatted: Font color: Auto
			CM1 2QF.	3NQ;	whole or any part					Parnership	Formatted: Font color: Auto
			2. Tritton Farming	Parcel 4 - Land East	of the land shown					Footpaths".	Formatted: Font color: Red
			Partnership LLP	of Boreham Road,	outlined and						Formatted: Font color: Red
			• •	CM3 2AZ;	hatched in red on						
				Parcel 5 - Land North	the						Formatted: Font color: Auto
				of Braintree Road,	accompanying						Formatted: Font color: Auto, Not Highlight
				<u>CM3 1PN;</u>	<u>map.</u>						Formatted: Font color: Auto
				Parcel 6 - Land East							Formatted: Font color: Auto, Not Highlight
				of Poulk Hall Lane,							Formatted: Font color: Auto
				<u>CM3 1PP;</u>							Formatted: Font color: Auto
				Parcel 7 - Land West							Formatted: Font color: Auto, Not Highlight
				of Poulk Hall Lane,							Formatted: Font color: Red
				<u>CM3 1PH;</u>							Formatted: Font color: Auto
				Parcel 8 - Land							Formatted: Font color: Red
				adjacent to							Formatted: Font color: Auto
				Wakerings Farm,							Formatted: Font color: Auto, Not Highlight
				CM3 3NH. 2. Grid references:-							Formatted: Font color: Auto
				Parcel 1 - TL724164;							Formatted: Font color: Auto, Not Highlight
				Parcel 2 - TL722162;							Formatted: Font color: Auto
				Parcel 3 - TL730151;							Formatted: Font color: Auto
				Parcel 4 - TL741156;							Formatted: Font color: Auto
				Parcel 5 - TL741165.							Formatted: Font color: Auto
				Parcel 6 - TL735161;							Formatted: Font color: Auto
				Parcel 7 - TL729163;							×
				Parcel 8 - TL734141.		-					Formatted: Font color: Auto
											Formatted: Font color: Auto, Not Highlight
C/PW To be	1040	08/03/16	1. Beatrice Ramsay for	1. The Birch Estate,	To admit to public	Birch;	00/00/00	Deposited under	link	Section 31(6) of	Formatted: Font color: Auto
allocated.			Strutt and Parker LLP,	Birch, Colchester,	footpaths and	Copford;		Section 31(6) of		the Highways Act	Formatted: Font color: Auto, Not Highlight
			authorised agents for	Essex made up of the	public bridleways	Layer Breton;		the Highways Act		1980 and a	Formatted: Font color: Auto
			and on behalf of the	following 16 parcels.	only; to bring to	Layer de la Haye;		<u>1980 and</u>		otatornont anaor	Formatted: Font color: Red
			Trustees of the Round	1. Land at Copford	an end any	Layer Marney.		Section 15A(1) of			Formatted: Not Highlight
			1969 Settlement and in	Green - CO6 1DJ.	period during			the Commons		the Commons	
			her capacity as Land	2. Land at Claypit	which persons			<u>Act 2006.</u>		Act 2006 dated	

Page 296 of 308

Agent for the Birch	Green - CO6 1DR.	may have	The landholding	
Estate.	3. Land at	indulged as of	comprises	
Strutt and Parker LLP,	Bockingham Hall	right in lawful	sixteen parcels.	
			Previous	
Coval Hall,	Farm - CO6 1DR.	sports and		
Rainsford Road,	4. Land at Birch	pastimes on the	Statements and	
Chelmsford,	Gravel Pit - CO2	whole or any part	Statutory	
Essex,	ONU.	of the land shown	Declarations for	
CM1 2QF.	5. Land at Palmers	outlined in red on	this landholding	
2. The Trustees of the	Farm - CO5 9XE.	the	are catalogued	
Round 1969 Settlement.	6. Land at Smythe`s	accompanying	under C/PW 203.	
Address as above.	Green - CO5 9XG.	<u>map.</u>		
	7. Land at			
	Roundbush			
	Farmhouse - CO5			
	<u>9XB.</u>			
	8. Land at Dukes -			
	CO5 9UZ.			
	9. Land at Ellis			
	Cottages (sic) - CO6			
	<u>1DR.</u>			
	10. Land at			
	Beckingham (sic) Hall			
	Farm - CO2 0PA.			
	11. Land at Heath			
	Farm Bungalows -			
	<u>CO2 0LY.</u>			
	12. Land between			
	Garlands Farm &			
	Heckford Bridge -			
	CO2 0LS.			
	13. Land west of			
	Layer de la Haye -			
	<u>CO2 0LS.</u>			
	14. Land at Birch			
	Green - CO2 0NL.			
	15. Land at Layer			
	Hall Farm - CO2 0ET.			
	16. Land near			
	Abberton Reservoir -			
	<u>CO2 0ET.</u>			
	2. Grid references:-			
	1. Land at Copford			
	<u>Green - TL926221;</u>			
	2. Land at Claypit			
	Green - TL 933221;			
	3. Land at			
	Bockingham Hall			
	Farm - TL927211;			
	4. Land at Birch			
	Gravel Pit - TL			
	<u>927199;</u>			




Page 297 of 308

			5. Land at Palmers Farm - TL921189; 6. Land at Smythe's Green - TL924186; 7. Land at Roundbush Farmhouse - TL936190; 8. Land at Dukes - TL936190; 8. Land at Dukes - TL933181; 9. Land at Ellis Cottages (<i>sic</i>) - TL938214. 10. Land at Beckingham (<i>sic</i>) Hall Farm - TL935205; 11. Land at Heath Farm Bungalows - TL940203; 12. Land between Garlands Farm & Heckford Bridge - TL947205; 13. Land west of Layer de la Haye - TL957209; 14. Land at Birch Green - TL947191; 15. Land at Layer Hall Farm - TL958191; 16. Land near Abberton Reservoir - TL963187.					
1041	<u>08/03/16</u>	1. Richard Arthur Ramsey on behalf of Graeme John Fraser Steele, James Russell Raven, Meriel Barclay, Peter Benjamin Griffiths, Margaret Elizabeth Attwood and Michael Lear (The Trustees of Marks Hall Estate) and in his capacity as Land Agent to the Trustees. The Estate Office, Marks Hall Estate, Coggeshall, Colchester,	1. Land to the west of Colne Road and north of Marks Hall Road forming inhand land at Marks Hall Estate and tenanted land known as Herons Farm, Coggeshall part of Bouchiers Grange Farm, Coggeshall, part of Lodge Farm, Earls Colne and part of Gatehouse Farm, Earls Colne; Land to the west of	To admit to public footpaths, public bridleways and public byways only.	Coggeshall; Earls Colne; Greensted Green and Halstead Rural.	00/00/00	Deposited under Section 31(6) of the Highways Act 1980. The landholding comprises eleven parcels. A previous Statement and Statutory Declaration for this landholding are catalogued under C/PW 335.	link
	1041	1041 08/03/16	Ramsey on behalf of Graeme John Fraser Steele, James Russell Raven, Meriel Barclay, Peter Benjamin Griffiths, Margaret Elizabeth Attwood and Michael Lear (The Trustees of Marks Hall Estate) and in his capacity as Land Agent to the Trustees. The Estate Office, Marks Hall Estate, Coggeshall,	1041 08/03/16 1. Richard Arthur 1. Land to Have st of Garaem John Fraser Abberton Reservoir - TL936191; 1041 08/03/16 1. Richard Arthur 1. Land to the west of Garaem John Fraser Abberton Reservoir - TL936191; 1041 08/03/16 1. Richard Arthur 1. Land to the west of Garaem John Fraser State; and Marks Hall Estate; Coggeshall, Earn Cogeshall, and Darks Hall Estate; Coggeshall, Earls Colne; Barns Coln	104108/03/161. Richard Arthur Tugastal Banes Russell1. Land at Heath Farmbouse - Tugastal Band at Ellis Cottages (sic) - Tugastal 1. Land at Heath Farm Bungalows - Tugato203; 12. Land between Garlands Farm & Heckford Bridge - Tugastal 1. Land at Heath Farm Bungalows - Tugastal Tugastal 1. Land at Heath Farm Bungalows - Tugastal Tugastal 1. Land at Heath Farm & Heckford Bridge - Tugastal 1. Land at Birch Green - Tugastal Tugastal Tugastal 1. Land at Birch Green - Tugastal Tugastal Tugastal Tugastal the context of Banes RussellTo admit to public footpaths, public brideways and public bowars onth of Marks Hall Bram, Coggeshall, art of todge Farm, Earls Colne;To admit to public footpaths, public product bowars only.104108/03/161. Richard Arthur Ramsey on behalf of Graeme.John Fraser Steele. James Russell1. Land to the west of Colne Road and north of Marks Hall Bad forming inhand Band town as Herons Farm, Coggeshall, and to Marks Hall Bouchiers Grange Farm, Coggeshall, part of Lodge Farm, Earls Colne;To admit to public brideways and public bowars only.	1041 08/03/16 1. Richard Arthur 1. Land at Smythe's Green - T1.924186; 7. Land at Roundbush Farmbouse- T1.933181; 9. Land at Dukes - T1.9332194; 10. Land at Ellis Contages (sic) - T1.933214, 10. Land at Ellis Contages (sic) - T1.932214, 10. Land at Heath Farm Bungalows - T1.9442003; 12. Land between G Garlands Farm & Meckford Bridge - T1.947205; 13. Land at Heath Farm Bungalows - T1.947205; 13. Land at Heath Farm Bungalows - T1.947205; 13. Land at West of Layer de la Haye - T1.947205; 13. Land at at Heath Farm Bungalows - T1.947205; 13. Land at Heath Farm Bungalows - T1.947205; 13. Land at Heath Farm Bungalows - T1.947205; 13. Land tat Layer de la Haye - T1.947205; 13. Land at Layer de la Haye - T1.963187. To admit to public footpaths, public footpaths, public footpaths, public footpaths, public footpaths, public public bywars only. Coggeshall; Earls Colne; Green study - public bywars only. 1041 08/03/16 1. Richard Arthur Ramsey on behalf of Graeme, John Fraser Nether Benginnin Griffiths, Barden, Meriel Barclay, Margaret Elizabeth Atwood and Michael Lear (The Trustees of Marks Hall Estate). Boachiers Grange Bard. Gogeshall, Coggeshall, Earls Colne; Graested Green and Hatstead Rural. Coggeshall, Bart of Lodge Farm, of Gatehouse Farm, Coggeshall, earls Colne; fram. Coggeshall, earls Colne; fram. Coggesh	1041 28/03/16 1. Richard Arthur Barsev on behalf of Graema John Fraser Steele, James Russell Barsevin Dehalf of Graema John Fraser Steele, James Russell Barsevin Land at Birch Graema John Fraser Steele, James Russell Bard at Marks Hall Estate Office, The State Office, Corgeeshall, Bard Hall Estate, Corgeeshall, Bard Hall Estate, Corgeeshall, Bard at Marks Hall Estate and teranted Marks Hall Estate, Corgeeshall, Bard at Marks Hall Estate and teranted Marks Hall Estate, Corgeeshall, Bard at Marks Hall Estate Schee, State State Marks Hall Estate, Corgeeshall, Bard at Marks Hall Estate Schee, State State Marks Hall Estate, Corgeeshall, Bard at Marks Hall Estate Schee, State State Marks Hall Estate, Corgeeshall, Bard at Marks Hall Estate Schee, State State And the Arthur Attwood and Michael Estate Schee, State State And Marks Hall Estate, Corgeeshall, Bard at Marks Hall Estate Schee, State State And Marks Hall Estate, Corgeeshall, Bard at Marks Hall Estate Schee, State State And Marks Hall Estate, Corgeeshall, Bard at Marks Hall Estate, Corgeeshall, Bard of Carame And Parks Herons Farm, Corgeeshall, Bard Schee State Schee Corgeeshall, Bard Schee Bart Schee Corgeeshall, Bart S	104108/03/161. Richard Arthur Tames run babalit of Green - TL924186; T. Land ta Etalis Cottages (ski)- TL933181; S. Land at Etalis Cottages (ski)- TL933181; TL933181; S. Land at Etalis Cottages (ski)- TL933181;

Form CA16 fo	ra Fo	r matted: Not Highlight
statement und		
Section 31(6)		
the Highways	Act Fo	rmatted: Highlight
<u>1980 dated</u>		
08/03/16 and		
plan titled		
plan titled "MARKS HALI ESTATE".		
	<u> </u>	
ESTATE .		
	Fo	rmatted: Font color: Auto

Page 298 of 308

			Essex,	Colne Road and			
			CO6 1TG.	south of Road			
			2. The Trustees of	forming part of			
			Marks Hall Estate.	Bouchiers Grange			
			Address as above.	Farm, Coggeshall;			
			Address as above.	Failin, Coggestiall,			
				Land to the south of			
				the A120 and north of			
				Coggeshall;			
				Land to the south of			
				the A120 and north of			
				<u>Tey Road,</u>			
				Coggeshall;			
				Land to the east of			
				Colne Road forming			
				part of Purley Farm,			
				Coggeshall and part			
				of Palmers Farm,			
				Coggeshall;			
				Land to the east of			
				Colne Road forming			
				part of Gatehouse			
				Farm, Earls Colne,			
				Purley Farm,			
				Coggeshall and			
				Palmers Farm,			
				Coggeshall;			
				Land to the south of			
				America Road			
				adjoining Becklands			
				Farm and forming			
				part of Gatehouse			
				Farm, Earls Colne;			
				Land to the north of			
				America Road			
				forming part of			
				Gatehouse Farm,			
				Earls Colne;			
				Land to the west of			
				Colne Road opposite			
				the junction to			
				America Road			
				forming part of			
				Gatehouse Farm,			
				Earls Colne;			
				Land to the east of			
				Nightingale Hall Road			
				forming inhand land			
				and part Lodge Farm,			
				Earls Colne;			
				Land to the east of			
				Nightingale Hall Road			
L	1	1	1			1	1



Page 299 of 308

				and north of the airfield forming part of Lodge Farm, Earls							
				Colne. All comprising arable, pasture and							
				woodland extending to approximately							
				2,400 acres and known collectively as							
				Marks Hall Estate, Coggeshall,							
				Colchester, Essex, CO6 1TG.							
				2. Grid references:- TL841255;							
				<u>TL848242;</u> TL848236;							Formatted: Font color: Black
		1		TL857234;	1						Formatted: Font color: Auto
		1	1	TL857241;	1						/>
		1 '		TL856257;	1						Formatted: Font color: Black
		1		<u>TL861265;</u>	1						Formatted: Font color: Auto
		1		<u>TL860267;</u>	1						Formatted: Font color: Black
		1		<u>TL855265;</u>	1						Formatted: Font color: Black
		1		<u>TL838278;</u> TL844275	1						Formatted: Font color: Black
		1	1	<u>TL844275.</u>	· · · · · · · · · · · · · · · · · · ·						Formatted: Font color: Black
		. I	1		·						
C/F	>\// 1042	22/03/16	1 Edward Rout for and	1 Land on the west	To admit to public	Laver de la Have	00/00/00	Deposited under	link	Form CA16 for a	Formatted: Font color: Red
<u>C/F</u>		<u>22/03/16</u>	<u>1. Edward Rout for and</u>	<u>1. Land on the west</u> side of the Folley.	<u>To admit to public</u>	<u>Layer de la Haye.</u>	00/00/00		link	Form CA16 for a statement under	Formatted: Font color: Red
	PW 1042 1042		on behalf of Strutt &	side of the Folley,	footpaths only; to	Layer de la Haye.	00/00/00	Section 31(6) of	link	statement under	Formatted: Font color: Red
			on behalf of Strutt & Parker LLP on behalf of	side of the Folley, Layer De La Haye,		<u>Layer de la Haye.</u>	00/00/00		<u>ļink</u>		Formatted: Font color: Red Formatted: Not Highlight Formatted: Font color: Red
			on behalf of Strutt & Parker LLP on behalf of James Arthur Watts and Carole Ann Watts and in	side of the Folley, Layer De La Haye, Colchester, Essex, CO2 0JE.	footpaths only; to bring to an end	<u>Layer de la Haye.</u>	00/00/00	Section 31(6) of the Highways Act 1980 and Section 15A(1) of	<u>Jink</u>	statement under Section 31(6) of	Formatted: Font color: Red Formatted: Not Highlight Formatted: Font color: Red Formatted: Font color: Auto
<u> </u>			on behalf of Strutt & Parker LLP on behalf of James Arthur Watts and Carole Ann Watts and in his capacity as Agent.	side of the Folley, Layer De La Haye, Colchester, Essex, CO2 0JE. 2. Grid reference:-	footpaths only; to bring to an end any period during which persons may have	<u>Layer de la Haye.</u>	00/00/00	Section 31(6) of the Highways Act 1980 and Section 15A(1) of the Commons	<u>link</u>	statement underSection 31(6) ofthe Highways Act1980 and astatement under	Formatted: Font color: Red Formatted: Not Highlight Formatted: Font color: Red Formatted: Font color: Auto Formatted: Not Highlight
<u> </u>			on behalf of Strutt & Parker LLP on behalf of James Arthur Watts and Carole Ann Watts and in his capacity as Agent. Strutt and Parker LLP.	side of the Folley, Layer De La Haye, Colchester, Essex, CO2 0JE. 2. Grid reference:- 597313, 220314,	footpaths only; to bring to an end any period during which persons may have indulged as of	<u>Layer de la Haye.</u>	00/00/00	Section 31(6) of the Highways Act 1980 and Section 15A(1) of the Commons Act 2006.	<u>Jink</u>	statement underSection 31(6) ofthe Highways Act1980 and astatement underSection 15A(1) of	Formatted: Font color: Red Formatted: Not Highlight Formatted: Font color: Red Formatted: Font color: Auto Formatted: Not Highlight Formatted: Font color: Auto
<u> </u>			on behalf of Strutt & Parker LLP on behalf of James Arthur Watts and Carole Ann Watts and in his capacity as Agent. Strutt and Parker LLP, Coval Hall,	side of the Folley, Layer De La Haye, Colchester, Essex, CO2 0JE. 2. Grid reference:- 597313, 220314,	footpaths only; to bring to an end any period during which persons may have indulged as of right in lawful	<u>Layer de la Haye.</u>	00/00/00	Section 31(6) ofthe Highways Act1980 andSection 15A(1) ofthe CommonsAct 2006.Accompanied by	<u>Jink</u>	statement underSection 31(6) ofthe Highways Act1980 and astatement underSection 15A(1) ofthe Commons	Formatted: Font color: Red Formatted: Not Highlight Formatted: Font color: Red Formatted: Font color: Auto Formatted: Not Highlight Formatted: Font color: Auto Formatted: Not Highlight Formatted: Not Highlight Formatted: Not Highlight
<u> </u>			on behalf of Strutt & Parker LLP on behalf of James Arthur Watts and Carole Ann Watts and in his capacity as Agent. Strutt and Parker LLP. Coval Hall. Rainsford Road,	side of the Folley, Layer De La Haye, Colchester, Essex, CO2 0JE. 2. Grid reference:- 597313, 220314,	footpaths only; to bring to an end any period during which persons may have indulged as of right in lawful sports and	<u>Layer de la Haye.</u>	00/00/00	Section 31(6) ofthe Highways Act1980 andSection 15A(1) ofthe CommonsAct 2006.Accompanied bya covering letter	<u>Jink</u>	statement underSection 31(6) ofthe Highways Act1980 and astatement underSection 15A(1) ofthe CommonsAct 2006 dated	Formatted: Font color: Red Formatted: Not Highlight Formatted: Font color: Red Formatted: Font color: Auto Formatted: Not Highlight Formatted: Font color: Auto Formatted: Not Highlight
<u> </u>			on behalf of Strutt & Parker LLP on behalf of James Arthur Watts and Carole Ann Watts and in his capacity as Agent. Strutt and Parker LLP, Coval Hall, Rainsford Road, Chelmsford,	side of the Folley, Layer De La Haye, Colchester, Essex, CO2 0JE. 2. Grid reference:- 597313, 220314.	footpaths only; to bring to an end any period during which persons may have indulged as of right in lawful sports and pastimes on the	<u>Layer de la Haye.</u>	00/00/00	Section 31(6) ofthe Highways Act1980 andSection 15A(1) ofthe CommonsAct 2006.Accompanied bya covering letterdated 16/03/16	<u>Jink</u>	statement underSection 31(6) ofthe Highways Act1980 and astatement underSection 15A(1) ofthe CommonsAct 2006 dated18/03/16 and	Formatted: Font color: Red Formatted: Not Highlight Formatted: Font color: Red Formatted: Font color: Auto Formatted: Not Highlight Formatted: Font color: Auto Formatted: Not Highlight Formatted: Font color: Auto Formatted: Font color: Auto Formatted: Font color: Auto Formatted: Font color: Auto Formatted: Font color: Black
<u> </u>			on behalf of Strutt & Parker LLP on behalf of James Arthur Watts and Carole Ann Watts and in his capacity as Agent. Strutt and Parker LLP, Coval Hall, Rainsford Road, Chelmsford, Essex,	side of the Folley, Layer De La Haye, Colchester, Essex, CO2 0JE. 2. Grid reference:- 597313, 220314.	footpaths only; to bring to an end any period during which persons may have indulged as of right in lawful sports and pastimes on the whole or any part	<u>Layer de la Haye.</u>	00/00/00	Section 31(6) of the Highways Act1980 and Section 15A(1) of the CommonsAct 2006.Accompanied by a covering letter dated 16/03/16 from Strutt and	<u>Jink</u>	Statement underSection 31(6) ofthe Highways Act1980 and astatement underSection 15A(1) ofthe CommonsAct 2006 dated18/03/16 andplan titled	Formatted: Font color: Red Formatted: Not Highlight Formatted: Font color: Red Formatted: Font color: Auto Formatted: Not Highlight Formatted: Font color: Auto Formatted: Not Highlight Formatted: Font color: Auto Formatted: Font color: Auto Formatted: Font color: Auto Formatted: Font color: Black Formatted: Font color: Red
<u> </u>			on behalf of Strutt & Parker LLP on behalf of James Arthur Watts and Carole Ann Watts and in his capacity as Agent. Strutt and Parker LLP. Coval Hall, Rainsford Road, Chelmsford, Essex, CM1 2QF.	side of the Folley, Layer De La Haye, Colchester, Essex, CO2 0JE. 2. Grid reference:- 597313, 220314.	footpaths only; to bring to an end any period during which persons may have indulged as of right in lawful sports and pastimes on the whole or any part of the land shown	<u>Layer de la Haye.</u>	00/00/00	Section 31(6) of the Highways Act <u>1980 and</u> Section 15A(1) of the Commons Act 2006. Accompanied by a covering letter dated 16/03/16 from Strutt and Parker LLP,	<u>Jink</u>	statement underSection 31(6) ofthe Highways Act1980 and astatement underSection 15A(1) ofthe CommonsAct 2006 dated18/03/16 and	Formatted: Font color: Red Formatted: Font color: Red Formatted: Font color: Auto Formatted: Font color: Auto Formatted: Font color: Auto Formatted: Not Highlight Formatted: Not Highlight Formatted: Font color: Auto Formatted: Font color: Auto Formatted: Font color: Auto Formatted: Font color: Black Formatted: Font color: Red Formatted: Not Highlight
<u> </u>			on behalf of Strutt & Parker LLP on behalf of James Arthur Watts and Carole Ann Watts and in his capacity as Agent. Strutt and Parker LLP. Coval Hall, Rainsford Road, Chelmsford, Essex, CM1 2QF. 2. James Arthur Watts.	side of the Folley, Layer De La Haye, Colchester, Essex, CO2 0JE. 2. Grid reference:- 597313, 220314.	footpaths only; to bring to an end any period during which persons may have indulged as of right in lawful sports and pastimes on the whole or any part of the land shown edged red on the	<u>Layer de la Haye.</u>		Section 31(6) of the Highways Act1980 and Section 15A(1) of the CommonsAct 2006.Accompanied by a covering letter dated 16/03/16 from Strutt and Parker LLP, Chelmsford,	<u>Jink</u>	Statement underSection 31(6) ofthe Highways Act1980 and astatement underSection 15A(1) ofthe CommonsAct 2006 dated18/03/16 andplan titled	Formatted: Font color: Red Formatted: Not Highlight Formatted: Font color: Red Formatted: Font color: Auto Formatted: Not Highlight Formatted: Not Highlight Formatted: Not Highlight Formatted: Font color: Auto Formatted: Font color: Auto Formatted: Font color: Auto Formatted: Font color: Auto Formatted: Font color: Ruto Formatted: Font color: Red Formatted: Not Highlight Formatted: Not Highlight Formatted: Font color: Red Formatted: Not Highlight Formatted: Font color: Black Formatted: Font color: Black
<u> </u>			on behalf of Strutt & Parker LLP on behalf of James Arthur Watts and Carole Ann Watts and in his capacity as Agent. Strutt and Parker LLP. Coval Hall, Rainsford Road, Chelmsford, Essex, CM1 2QF.	side of the Folley, Layer De La Haye, Colchester, Essex, CO2 0JE. 2. Grid reference:- 597313, 220314.	footpaths only; to bring to an end any period during which persons may have indulged as of right in lawful sports and pastimes on the whole or any part of the land shown	<u>Layer de la Haye.</u>		Section 31(6) of the Highways Act <u>1980 and</u> Section 15A(1) of the Commons Act 2006. Accompanied by a covering letter dated 16/03/16 from Strutt and Parker LLP,	<u>Jink</u>	Statement underSection 31(6) ofthe Highways Act1980 and astatement underSection 15A(1) ofthe CommonsAct 2006 dated18/03/16 andplan titled	Formatted: Font color: Red Formatted: Not Highlight Formatted: Font color: Red Formatted: Font color: Auto Formatted: Not Highlight Formatted: Not Highlight Formatted: Not Highlight Formatted: Not Highlight Formatted: Font color: Auto Formatted: Font color: Auto Formatted: Font color: Black Formatted: Not Highlight Formatted: Font color: Red Formatted: Font color: Black Formatted: Font color: Black Formatted: Font color: Auto
<u> </u>			on behalf of Strutt & Parker LLP on behalf of James Arthur Watts and Carole Ann Watts and in his capacity as Agent. Strutt and Parker LLP. Coval Hall, Rainsford Road, Chelmsford, Essex, CM1 2QF. 2. James Arthur Watts. Carole Ann Watts.	side of the Folley, Layer De La Haye, Colchester, Essex, CO2 0JE. 2. Grid reference:- 597313, 220314.	footpaths only; to bring to an end any period during which persons may have indulged as of right in lawful sports and pastimes on the whole or any part of the land shown edged red on the accompanying	<u>Layer de la Haye.</u>		Section 31(6) ofthe Highways Act1980 andSection 15A(1) ofthe CommonsAct 2006.Accompanied bya covering letterdated 16/03/16from Strutt andParker LLP,Chelmsford,CM1 2QF.Accompanied byby a further letter	<u>Jink</u>	Statement underSection 31(6) ofthe Highways Act1980 and astatement underSection 15A(1) ofthe CommonsAct 2006 dated18/03/16 andplan titled	Formatted: Font color: Red Formatted: Not Highlight Formatted: Font color: Red Formatted: Font color: Auto Formatted: Not Highlight Formatted: Not Highlight Formatted: Not Highlight Formatted: Font color: Auto Formatted: Font color: Auto Formatted: Font color: Auto Formatted: Font color: Black
<u> </u>			on behalf of Strutt & Parker LLP on behalf of James Arthur Watts and Carole Ann Watts and in his capacity as Agent. Strutt and Parker LLP. Coval Hall, Rainsford Road, Chelmsford, Essex, CM1 2QF. 2. James Arthur Watts. Carole Ann Watts.	side of the Folley, Layer De La Haye, Colchester, Essex, CO2 0JE. 2. Grid reference:- 597313, 220314.	footpaths only; to bring to an end any period during which persons may have indulged as of right in lawful sports and pastimes on the whole or any part of the land shown edged red on the accompanying	<u>Layer de la Haye.</u>		Section 31(6) of the Highways Act1980 and Section 15A(1) of the CommonsAct 2006.Accompanied by a covering letter dated 16/03/16 from Strutt and Parker LLP, Chelmsford,CM1 2QF. Accompanied by by a further letter dated 17/03/16	<u>Jink</u>	Statement underSection 31(6) ofthe Highways Act1980 and astatement underSection 15A(1) ofthe CommonsAct 2006 dated18/03/16 andplan titled	Formatted: Font color: Red Formatted: Font color: Red Formatted: Font color: Auto Formatted: Font color: Black Formatted: Font color: Red Formatted: Font color: Black Formatted: Font color: Auto Formatted: Font color: Red Formatted: Font color: Black Formatted: Font color: Auto Formatted: Font color: Black Formatted: Font color: Auto Formatted: Font color: Color: Black Formatted: Font color: Auto Formatted: Font color: Auto Formatted: Font color: Color: Black Formatted: Font color: Black Formatted: Font color: Black Formatted: Font color: Red
<u> </u>			on behalf of Strutt & Parker LLP on behalf of James Arthur Watts and Carole Ann Watts and in his capacity as Agent. Strutt and Parker LLP. Coval Hall, Rainsford Road, Chelmsford, Essex, CM1 2QF. 2. James Arthur Watts. Carole Ann Watts.	side of the Folley, Layer De La Haye, Colchester, Essex, CO2 0JE. 2. Grid reference:- 597313, 220314.	footpaths only; to bring to an end any period during which persons may have indulged as of right in lawful sports and pastimes on the whole or any part of the land shown edged red on the accompanying	<u>Layer de la Haye.</u>		Section 31(6) of the Highways Act1980 and Section 15A(1) of the CommonsAct 2006.Accompanied by a covering letter dated 16/03/16 from Strutt and Parker LLP,Chelmsford, CM1 2QF.Accompanied by by a further letter dated 17/03/16 from Strutt and	<u>Jink</u>	statement underSection 31(6) ofthe Highways Act1980 and astatement underSection 15A(1) ofthe CommonsAct 2006 dated18/03/16 andplan titled	Formatted: Font color: Red Formatted: Not Highlight Formatted: Font color: Red Formatted: Font color: Auto Formatted: Not Highlight Formatted: Not Highlight Formatted: Not Highlight Formatted: Font color: Auto Formatted: Font color: Auto Formatted: Font color: Auto Formatted: Font color: Black Formatted: Font color: Red Formatted: Font color: Black Formatted: Font color: Auto Formatted: Font color: Black Formatted: Font color: Red Formatted: Font color: Red Formatted: Font color: Red Formatted: Font color: Red
<u> </u>			on behalf of Strutt & Parker LLP on behalf of James Arthur Watts and Carole Ann Watts and in his capacity as Agent. Strutt and Parker LLP. Coval Hall, Rainsford Road, Chelmsford, Essex, CM1 2QF. 2. James Arthur Watts. Carole Ann Watts.	side of the Folley, Layer De La Haye, Colchester, Essex, CO2 0JE. 2. Grid reference:- 597313, 220314.	footpaths only; to bring to an end any period during which persons may have indulged as of right in lawful sports and pastimes on the whole or any part of the land shown edged red on the accompanying	<u>Layer de la Haye.</u>		Section 31(6) of the Highways Act1980 and Section 15A(1) of the CommonsAct 2006.Accompanied by a covering letter dated 16/03/16 from Strutt and Parker LLP, Chelmsford,CM1 2QF. Accompanied by by a further letterdated 17/03/16 from Strutt and Parker LLP,	<u>Jink</u>	statement underSection 31(6) ofthe Highways Act1980 and astatement underSection 15A(1) ofthe CommonsAct 2006 dated18/03/16 andplan titled	Formatted: Font color: Red Formatted: Font color: Red Formatted: Font color: Auto Formatted: Font color: Auto Formatted: Not Highlight Formatted: Not Highlight Formatted: Not Highlight Formatted: Font color: Auto Formatted: Font color: Auto Formatted: Font color: Auto Formatted: Font color: Black Formatted: Font color: Red
<u> </u>			on behalf of Strutt & Parker LLP on behalf of James Arthur Watts and Carole Ann Watts and in his capacity as Agent. Strutt and Parker LLP. Coval Hall, Rainsford Road, Chelmsford, Essex, CM1 2QF. 2. James Arthur Watts. Carole Ann Watts.	side of the Folley, Layer De La Haye, Colchester, Essex, CO2 0JE. 2. Grid reference:- 597313, 220314.	footpaths only; to bring to an end any period during which persons may have indulged as of right in lawful sports and pastimes on the whole or any part of the land shown edged red on the accompanying	<u>Layer de la Haye.</u>		Section 31(6) of the Highways Act1980 and Section 15A(1) of the CommonsAct 2006.Accompanied by a covering letter dated 16/03/16 from Strutt and Parker LLP, Chelmsford,CM1 2QF. Accompanied by by a further letter dated 17/03/16 from Strutt and Parker LLP, Chelmsford,	<u>Jink</u>	statement underSection 31(6) ofthe Highways Act1980 and astatement underSection 15A(1) ofthe CommonsAct 2006 dated18/03/16 andplan titled	Formatted: Font color: Red Formatted: Not Highlight Formatted: Font color: Red Formatted: Font color: Auto Formatted: Not Highlight Formatted: Not Highlight Formatted: Font color: Auto Formatted: Font color: Auto Formatted: Font color: Auto Formatted: Font color: Auto Formatted: Font color: Black Formatted: Font color: Red Formatted: Font color: Auto
<u> </u>			on behalf of Strutt & Parker LLP on behalf of James Arthur Watts and Carole Ann Watts and in his capacity as Agent. Strutt and Parker LLP. Coval Hall, Rainsford Road, Chelmsford, Essex, CM1 2QF. 2. James Arthur Watts. Carole Ann Watts.	side of the Folley, Layer De La Haye, Colchester, Essex, CO2 0JE. 2. Grid reference:- 597313, 220314.	footpaths only; to bring to an end any period during which persons may have indulged as of right in lawful sports and pastimes on the whole or any part of the land shown edged red on the accompanying	<u>Layer de la Haye.</u>		Section 31(6) of the Highways Act1980 and Section 15A(1) of the CommonsAct 2006.Accompanied by a covering letter dated 16/03/16 from Strutt and Parker LLP, Chelmsford,CM1 2QF. Accompanied by by a further letterdated 17/03/16 from Strutt and Parker LLP,	<u>Jink</u>	statement underSection 31(6) ofthe Highways Act1980 and astatement underSection 15A(1) ofthe CommonsAct 2006 dated18/03/16 andplan titled	Formatted: Font color: RedFormatted: Not HighlightFormatted: Font color: RedFormatted: Font color: AutoFormatted: Not HighlightFormatted: Not HighlightFormatted: Not HighlightFormatted: Font color: AutoFormatted: Font color: BlackFormatted: Font color: ClackFormatted: Font color: BlackFormatted: Font color: RedFormatted: Font color: AutoFormatted: Font color: Auto
<u>To be al</u>	llocated.		on behalf of Strutt & Parker LLP on behalf of James Arthur Watts and Carole Ann Watts and in his capacity as Agent. Strutt and Parker LLP. Coval Hall, Rainsford Road, Chelmsford, Essex. CM1 2QF. 2. James Arthur Watts. Carole Ann Watts. Address as above.	side of the Folley, Layer De La Haye, Colchester, Essex, CO2 0JE. 2. Grid reference:- 597313, 220314,	footpaths only; to bring to an end any period during which persons may have indulged as of right in lawful sports and pastimes on the whole or any part of the land shown edged red on the accompanying map (Exhibit A).			Section 31(6) of the Highways Act <u>1980 and</u> Section 15A(1) of the Commons Act 2006. Accompanied by a covering letter dated 16/03/16 from Strutt and Parker LLP, Chelmsford, CM1 2QF. Accompanied by by a further letter dated 17/03/16 from Strutt and Parker LLP, Chelmsford, CM1 2QF. Accompanied by by a further letter dated 17/03/16 from Strutt and Parker LLP, Chelmsford, CM1 2QF.		Statement under Section 31(6) of the Highways Act 1980 and a statement under Section 15A(1) of the Commons Act 2006 dated 18/03/16 and plan titled "Exhibit A".	Formatted: Font color: RedFormatted: Not HighlightFormatted: Font color: RedFormatted: Font color: AutoFormatted: Not HighlightFormatted: Not HighlightFormatted: Not HighlightFormatted: Not HighlightFormatted: Font color: AutoFormatted: Font color: AutoFormatted: Font color: AutoFormatted: Font color: BlackFormatted: Font color: RedFormatted: Font color: RedFormatted: Font color: RedFormatted: Font color: RedFormatted: Font color: AutoFormatted: Font color: AutoFormatted: Font color: RedFormatted: Font color: AutoFormatted: Font color: Auto
<u>To be al</u>	PW 1043	<u>01/04/16</u>	on behalf of Strutt & Parker LLP on behalf of James Arthur Watts and Carole Ann Watts and in his capacity as Agent. Strutt and Parker LLP. Coval Hall, Rainsford Road, Chelmsford, Essex. CM1 2QF. 2. James Arthur Watts. Carole Ann Watts. Address as above. 1. Richard Arthur	side of the Folley, Layer De La Haye, Colchester, Essex, CO2 0JE. 2. Grid reference:- 597313, 220314,	footpaths only; to bring to an end any period during which persons may have indulged as of right in lawful sports and pastimes on the whole or any part of the land shown edged red on the accompanying	<u>Layer de la Haye.</u>	<u>00/00/00</u>	Section 31(6) of the Highways Act1980 and Section 15A(1) of the CommonsAct 2006.Accompanied by a covering letter dated 16/03/16 from Strutt and Parker LLP, Chelmsford,CM1 2QF. Accompanied by by a further letter dated 17/03/16 from Strutt and Parker LLP, Chelmsford,	<u>Jink</u>	statement underSection 31(6) ofthe Highways Act1980 and astatement underSection 15A(1) ofthe CommonsAct 2006 dated18/03/16 andplan titled	Formatted: Font color: Red Formatted: Font color: Red Formatted: Font color: Auto Formatted: Font color: Auto Formatted: Not Highlight Formatted: Not Highlight Formatted: Font color: Auto Formatted: Font color: Auto Formatted: Font color: Auto Formatted: Font color: Auto Formatted: Font color: Black Formatted: Font color: Color: Black Formatted: Font color: Auto Formatted: Font color: Red Formatted: Font color: Red Formatted: Font color: Red Formatted: Font color: Auto Formatted: Font color: Aut

Page 300 of 308

A company of the highways Act Marks Hall Steele James Hassell Raven, Meniel Barcay, Marks Hall Raven, Meniel Barcay, Marks Hall Raven, Meniel Barcay, Marks Hall Raven, Meniel Barcay, Barto Barcay, Meniel Barcay, Barto Barto, Barto	
Image: Seven Meriel Barclay, Bond at Marks Hall Bocontiguore Accontragenied by 1980 dated Fermsteel For Corr Ade, Hogingt Peter Benjin Griffiths, Margaret Elizabeth Estate and tennated additional balls Boothis of Walls 240/376.16, No plan. Attwood and Michael Lear (The Trustees of Marks Hall Estate, Coopeshall, and other Stock with sol walls Fermsteel For Corr Ade, Hogingt The Estate of Corr Booth Bouchies Grange Coopeshall, and other Gorges Earls Contract and part of Corr Ade, Hogingt Fermsteel For Corr Ade, Hogingt Fermsteel For Corr Ade, Hogingt The Estate of Corr Booth Bouchies Grange State method part of Corr Ade, Hogingt Fermsteel For Corr Ade, Hogingt Fermsteel For Corr Ade, Hogingt Fermsteel For Corr Ade, Hogingt Coopeshall, Co	
Peter Benjamin Griffiths Estate and tenanted additional public accentral fielder 24/03/16. No immatted: Forc color: Ado, lipsingle Attwood and Michael Lear (The Trustees of Marks Hall Estate) and in his capacity as Land Coopershall coopershall coopershall formatted: Forc color: Ado, lipsingle Additional public Additional public coopershall coopershall coopershall formatted: Forc color: Ado, lipsingle Coopershall additional public coopershall coopershall coopershall formatted: Forc color: Ado, lipsingle Coopershall coopershall coopershall coopershall coopershall formatted: Forc color: Ado, lipsingle Coopershall coopershall coopershall coopershall coopershall coopershall Coopershall coopershall coopershall coopershall coopershall coopersh	
Margaret Elizabeth Atwood and Michael Lear (The Trustees of Marks Hall Estate) Intis of way Herons Farm, Coggeshall part of Bouchiers Grange Farm, Coggeshall, Congeshall, Coggeshall, Content of the west of the A120 and north of Ter Nates and the south of the A120 and north of Ter Read Coggeshall; Land to the south of the A120 and north of Ter Read Coggeshall; Land to the south of the A120 and north of Ter Read Coggeshall; Land to the south of the A120 and north of Ter Read Coggeshall; Land to the essati Coggeshall; Land to the south of the A120 and north of Ter Read Coggeshall; Land to the essati Coggeshall; Land to the essati Coggeshall; Lan	
Attwood and Muchael Herons Farm. Info. 11 Info. 11 <td></td>	
Lear I the Tustees of Marks Hall Estate, Marks Hall Estate, Cogeshall,	
Image: State State State Doublets State State Formatted: Fort color: Auto, Highlight Image: State State State Formatted: Fort color: Auto, Highlight Formatted: Fort color: Auto, Highlight Image: State State State Formatted: Fort color: Auto, Highlight Formatted: Fort color: Auto, Highlight Image: State State State Formatted: Fort color: Auto, Highlight Formatted: Fort color: Auto, Highlight Image: State State State Formatted: Fort color: Auto, Highlight Formatted: Fort color: Auto, Highlight Image: State State State Formatted: Fort color: Auto, Highlight Formatted: Fort color: Auto, Highlight Image: State State State Formatted: Fort color: Auto, Highlight Formatted: Fort color: Auto, Highlight Image: State State State Formatted: Fort color: Auto, Highlight Formatted: Fort color: Auto, Highlight Image: State State Formatted: Fort color: Auto, Highlight Formatted: Fort color: Auto, Highlight Image: State State Formatted: Fort color: Auto, Highlight Formatted: Fort color: Auto, Highlight Image: State State Formatted: Fort color: Auto, Highlight Formatted: Fort color: Auto, Highlight Image: State State Formatted: Fort color: Auto, Highlight Formatted: Fort color: Auto, Highlight Image: State State Formatted: Fort color: Auto, Highlight Formatted: Fort color: Auto, Highlight Image: State State Form	
Agentio the Trustees, The Estate Office, Marks Hall Estate, Cogeshall, Collebser, Col	
Image: Second	
Marks Hall Estate, Cogeshall, of Gatebouse Farm, Earls Colne; The lancholding comprises Formatted: Font color: Red Colchester, Colchester, Land to the west of Geven parcels. A previous Colchester, Coln of Marks Hall Statement and Statement and 2. The Trustees of Marks Hall Estate, Address as above Road forming part of Bouchiers Grange Bouchiers Grange Pormatted: Font color: Auto Address as above Farm, Coggeshall, Land to the south of the A120 and north of Colne Road forming part of Purek Farm, Coggeshall; Formatted: Fort colr: Auto	
Image: Constant in the set of Collection in the collection of the colle	
Colchester. Land to the west of eleven parcels. A previous A previous <t< td=""><td></td></t<>	
Essex, CO6 1TG, 2. The Trustees of Marks Hall Estate. Address as above: Colne Road and south of Marks Hall 2. The Trustees of Marks Hall Estate. Address as above: Colne Road and south of Marks Hall Road forming part of Bouchiers Grange Statuement and Statutory Declaration for this landholding Formatted: Highlight Formatted: Font color: Auto Image: Address as above: Farm, Coggeshall; Land to the south of are catalogued Formatted: Font color: Red Image: Address as above: The A120 and north of Coggeshall; Land to the south of the A120 and north of Tey Road, Coggeshall; Land to the east of Colne Road forming part of Purley Farm, Coggeshall and part Image: Application for the A120 and north of Coggeshall and part Image: Application for the A120 and north of Coggeshall and part Image: Application for the A120 and north of Coggeshall and part Image: Application for the A120 and north of Coggeshall and part Image: Application for the A120 and north of Tey Road, Coggeshall and part Image: Application for the A120 and north of Tey Road, Coggeshall and part Image: Application for the A120 and north of Tey Road, Coggeshall and part Image: Application for the A120 and north of Tey Road, Coggeshall and part Image: Application for the A120 and north of Tey Road, Coggeshall and part Image: Application for the A120 and north of Tey Road, Coggeshall and part Image: Application for the A120 and north of Tey Road, Coggeshall and part Image: Application for the A120 and north of Tey Road, Coggeshall and part Image: Application for the A120 and north of Tey Road, Coggeshall and part Image: Application for the A1	
CO6 1TG. South of Marks Hall Road forming part of Statutory Formatted: Font color: Auto Address as above: Farm, Coggeshall; Bouchiers Grange Declaration for This landholding Formatted: Font color: Auto Address as above: Farm, Coggeshall; Land to the south of are catalogued Formatted: Font color: Auto Land to the south of Land to the south of the A120 and north of Cogeshall; Formatted: Font color: Auto Land to the south of Land to the south of Land to the south of Index 0.5 (PW 335) Formatted: Font color: Auto Land to the east of Cogeshall; Land to the east of Color: Red Formatted: Font color: Auto Cogeshall Land to the east of Color: Red forming Formatted: Font color: Auto Formatted: Font color: Auto Land to the east of Color: Red forming Color: Auto Formatted: Font color: Auto Formatted: Font color: Auto Land to the east of Color: Red forming Color: Auto Formatted: Font color: Auto Formatted: Font color: Auto Land to the east of Color: Red forming Color: Auto Formatted: Font color: Auto Formatted: Font color: Auto Cogeshall and part	
2. The Trustees of Marks Hall Estate. Road forming part of Bouchiers Grange Statutory Declaration for the A120 and north of Coggeshall; Pormatted: Font color: Auto. Highlight 4 ddress as above. Farm. Coggeshall; are catalogued Pormatted: Font color: Auto. 4 ddress as above. the A120 and north of Coggeshall; are catalogued Pormatted: Font color: Auto 4 ddress as above. the A120 and north of Coggeshall; are catalogued Pormatted: Font color: Auto 4 ddress as above. the A120 and north of Coggeshall; are catalogued Pormatted: Font color: Auto 4 ddress as above. the A120 and north of Coggeshall; and to the south of the A120 and north of Tev Road, Coggeshall; and to the east of Colne Road forming part of Purley Farm. Coggeshall and part and to the east of Colne Road forming and to the east of Colne Road forming and to the east of Colne Road forming	
Marks Hall Estate. Bouchiers Grange Declaration for this landholding Formatted: Font color: Auto, Highlight Address as above. Farm. Coggeshall; Land to the south of are catalogued Formatted: Font color: Auto, Highlight Image: Comparison of the A120 and north of Coggeshall; Land to the south of Image: Comparison of the A120 and north of Formatted: Font color: Auto, Highlight Tery Road, Coggeshall; Land to the east of Colle Road forming Image: Colle Road forming Imag	
Address as above. Farm. Coggeshall; Land to the south of this landholding Formatted: Font color: Auto Address as above. Farm. Coggeshall; Land to the south of are catalogued Formatted: Font color: Red Address as above. the A120 and north of Coggeshall; Land to the south of the A120 and north of Coggeshall; Land to the east of Coggeshall; Land to the east of Colne Road forming part of Purley Farm, Coggeshall and part Image: C/PW 335, Comparison of the A120 and north of Tey Road, Coggeshall; Land to the east of Colne Road forming part of Purley Farm, Coggeshall and part Image: C/PW 335, Comparison of the A120 and north of Tey Road, Coggeshall; Land to the east of Colne Road forming Image: C/PW 335, Comparison of the A120 and north of Tey Road, Coggeshall; Land to the east of Colne Road forming Image: C/PW 335, Comparison of the A120 and north of Tey Road, Coggeshall; Land to the east of Colne Road forming Image: C/PW 335, Comparison of the A120 and north of Tey Road, Coggeshall;	
I control to the source	
Coggeshall; Land to the south of Formatted: Font color: Auto Land to the south of the A120 and north of Tey Road, Coggeshall; Land to the east of Coggeshall; Land to the east of Colne Road forming Formatted: Font color: Auto part of Purley Farm, Coggeshall and part Coggeshall and part	
Land to the south of the A120 and north of Tey Road, Coggeshall: Land to the east of Colne Road forming part of Purley Farm, Coggeshall and part	
the A120 and north of Tey Road, Coggeshall; Land to the east of Colne Road forming part of Purley Farm, Coggeshall and part]
Tey Road, Coggeshall; Land to the east of Colne Road forming part of Purley Farm, Coggeshall and part	
Coggeshall; Land to the east of Colne Road forming part of Purley Farm, Coggeshall and part	
Land to the east of Colne Road forming part of Purley Farm, Coggeshall and part	
Colne Road forming part of Purley Farm, Coggeshall and part	
part of Purley Farm, Coggeshall and part	
Coggeshall and part	
of Palmers Farm,	
Coggeshall;	
Land to the east of	
Colne Road forming	
part of Gatehouse	
Farm, Earls Colne,	
Purley Farm,	
Coggeshall and	
Palmers Farm,	
Coggeshall; Land to the south of	
America Road	
adjoining Becklands	
Farm and forming	
part of Gatehouse	
Farm, Earls Colne;	
Land to the north of	
America Road	
forming part of	
Gatehouse Farm,	
Earls Colne;	

Page 301 of 308

_										
					Land to the west of					
					Colne Road opposite					
					the junction to					
					America Road					
					forming part of					
					Gatehouse Farm,					
					Earls Colne;					
					Land to the east of					
					Nightingale Hall Road					
					forming inhand land					
					and part Lodge Farm,					
					Earls Colne;					
					Land to the east of					
					Nightingale Hall Road					
					and north of the					
					airfield forming part of					
					Lodge Farm, Earls					
					Colne.					
					All comprising arable,					
					pasture and					
					woodland extending					
					to approximately					
					2,400 acres and					
					known collectively as					
					Marks Hall Estate,					
					Coggeshall,					
					Colchester, Essex,					
					<u>CO6 1TG.</u>					
					2. Grid references:-					
					TL841255;					
					TL848242;					
					TL848236;					
					TL857234;					
					TL857241;					
					TL856257;					
					TL861265;					
					TL860267;					
					<u>TL855265;</u>					
					<u>TL838278;</u>					
					<u>TL844275.</u>					
					1 2077210.					
-	<u>C/PW</u>	1044	28/04/16	1. Elizabeth	1. Land at Eleys	To admit to public	Roxwell.	00/00/00	Deposited under	ļink
-	To be allocated.	1044	20/04/10	GraceHG.McAteer, care	Farm, Chalk End,	footpaths only.		00/00/00	Section 31(6) of	
-				of Hewitsons LLP on	Roxwell, Chelmsford,				the Highways Act	
	1	1							<u>1980.</u>	
				behalf of C. J. H					LUUU.	
				behalf of C. J. H.	Essex, CM1 4LQ					
				Farming Limited and in	registered under title				Accompanied by	
				Farming Limited and in her capacity as their	registered under title number EX926630				Accompanied by a covering letter	
				Farming Limited and in her capacity as their solicitor.	registered under title number EX926630 situated to the east of				Accompanied by a covering letter dated 26/04/16	
				Farming Limited and in her capacity as their solicitor. Hewitsons LLP,	registered under title number EX926630 situated to the east of Chalk End Road;				Accompanied by a covering letter dated 26/04/16 from Hewitsons	
				Farming Limited and in her capacity as their solicitor.	registered under title number EX926630 situated to the east of				Accompanied by a covering letter dated 26/04/16	

			Formatted: Font color: Red
	Form CA16 fo		Formatted: Font color: Auto
1	statement und		Formatted: Font color: Auto
ļ	Section 31(6)	of	Formatted: Font color: Auto
l	the Highways	Act	Formatted: Font color: Auto
ļ	1980 dated		
	<u>26/04/16 and</u>		
	plan titled "Titl	<u>e</u>	Formatted: Font color: Auto
ļ	number		
	EX926630".	-	Formatted: Font color: Auto
	i		

Page 302 of 308

			Cambridge, CB5 8EP. 2. C. J. H. Farming Limited (company registration number 03140055).	Chelmsford, Essex, CM1 4LQ registered under title number EX926630 situated to the west of Chalk End Road.				The landholding comprises two parcels.			Formatted: Font color: Red
			Address as above.	2. Grid references:-							Formatted: Font color: Auto
				<u>633106;</u> <u>627106.</u>							
<u>C/PW</u>	1045	<u>28/04/16</u>	<u>1. Brian Page on behalf</u>	1. Land at Epping	To confirm the	Loughton.	<u>00/00/00</u>	Deposited under	<u>link</u>	Form CA16 for a	
To be allocated.			of Epping Forest College and in his	Forest College, Borders Lane,	<u>deposit of a</u> statement dated			Section 31(6) of the Highways Act		declaration under Section 31(6) of	Formatted: Font color: Auto
			capacity as Deputy	Loughton, Essex,	22/09/15 and			1980.		the Highways Ac	
			Principal.	IG10 3SA as more	plan on 24/09/15;			Accompanied by		1980 dated	Formatted: Font color: Auto, Highlight
			Epping Forest College,	properly identified on	to admit to no			a covering letter		27/04/16. No	
			Borders Lane,	the map deposited	additional public			dated 27/04/16		plan.	Formatted: Font color: Auto, Highlight
			Loughton,	with Essex County	rights of way			from		<u>.</u>	Formatted: Font color: Auto
			Essex,	Council on 24	since.			Shakespeare			Formatted: Font color: Auto
			<u>IG10 3SA.</u>	September 2015,				Martineau LLP,			Formatted: Font color: Auto
			2. Epping Forest	being two parcels of				Birmingham, B4		// `	Formatted: Font color: Auto
			College.	land to the north of				6AA. The levelhelding			Formatted: Font color: Auto
			Address as above.	Borders Lane and one parcel to the				The landholding comprises three			Formatted: Font color: Auto
				south of Borders				parcels.			Formatted: Font color: Auto
				Lane. All of the land				parceis.			Formatted: Font color: Auto
				identified is registered							Formatted: Font color: Auto
				<u>under title number</u> <u>EX535442 and</u> <u>EX850602.</u> <u>2. Grid references:-</u> <u>543850, 196496;</u> <u>543808, 196374;</u> <u>543853, 196167.</u>							
		/ /					/ /				Formatted: Font color: Auto
<u>C/PW</u>	1046	03/05/16	1. John Hereward	<u>1. Courteenhall</u>	To admit to no	Waltham Abbey,	00/00/00	Deposited under	link	Form CA16 for a	Formatted: Font color: Auto
To be allocated.			Wake.	Estate as per the land	· · · · · · · · · · · · · · · · · · ·			Section 31(6) of		statement under	
			<u>Courteenhall Estate,</u> Estate Office,	edged red: Land behind Crooked Mile	way over the land.			the Highways Act 1980.		Section 31(6) of the Highways Ac	Formatted: Font color: Auto
			Courteenhall,	(A) and Land at				The landholding		<u>1980 dated</u>	
			Northampton,	Heathfield Nurseries				comprises two		<u>13/04/16 and</u>	Formatted: Font color: Auto
			NN7 2QD.	(<u>B).</u>				parcels.		plan titled "Land	Formatted: Font color: Auto
			2. John Hereward	2. Grid references:-						at Waltham	Formatted: Font color: Auto
			Wake.	(A) - 388018;						Abbey,	Formatted: Font color: Auto
			Address as above.	<u>(B) - 393011.</u>						Courteenhall	Formatted: Font color: Red
				A						Estate section	Formatted: Font color: Auto
										31(6) Highways	Formatted: Font color: Auto, Not Highlight
										<u>Act 1980".</u>	Formatted: Not Highlight
		10/00/11					00/00/00				Formatted: Font color: Red
<u>C/PW</u>	1047	<u>10/06/16</u>	<u>1. Srinivas Karri,</u>	<u>1. Land on the West</u>	To admit to public	Marks ley.	00/00/00	Deposited under	link	Form CA16 for a	Formatted: Font color: Auto
To be allocated.			56 Braiswick,	side of Church Lane,	footpaths only; to			Section 31(6) of		statement under	Formatted: Font color: Auto

Page 303 of 308

			Colchester, Essex, CO4 5AX. 2. As above,	Little Tey, Colchester, Essex, CO6 1HX. 2. Grid reference:- TL88238923.	bring to an end any period during which persons may have indulged as of right in lawful sports and pastimes on the whole or any part of the land shown edged red on the accompanying map.			the Highways Act1980 andSection 15A(1) ofthe CommonsAct 2006.Title NumberEX498871.Accompanied bya covering letterdated 09/06/16from ThompsonSmith andPuxon, Solicitors,Colchester, CO27GL.		Section 15A(1) of the Commons Act 2006 dated 26/11/15 and plan titled "Title	Formatted: Font color: Auto
3 C/PW To be allocated. Various inconsistencies advised to Beatrice Ramsey 12/11/15. Awaiting reply.	1048		Agent for Strutt and Parker LLP, authorised agents for and on behalf	2. Grid reference:- TQ815920.		Rayleigh.		Deposited under Section 31(6) of the Highways Act 1980 and Section 15A(1) of the Commons Act 2006. Originally accompanied by an undated compliments slip from Beatrice Ramsey, Strutt & Parker LLP, Chelmsford, CM1 2QF with date stamp "RECEIVED 05 DEC 2013". Accompanied by an undated compliments slip from Strutt & Parker LLP, Chelmsford, CM1 2QF with date stamp "RECEIVED 05 DEC 2013".	link	statement under Section 31(6) of the Highways Act 1980 and a statement under Section 15A(1) of the Commons Act 2006 dated 15 29/1/061/ 16/ 13 and plan titled "Home Farm.	Formatted: Font color: Auto Formatted: Font: Bold, Not Highlight Formatted: Font color: Auto Formatted: Font: Bold, Not Italic, Font color: Blue, Not Highlight Formatted: Font color: Auto, Not Highlight Formatted: Font color: Auto Formatted: Font color: Blue Formatted: Font color: Auto Formatted: Font color: Auto, Not Highlight
4 C/PW To be allocated. Awaiting replacement decuments 16/10/15.	1049	15/06/16	authorised agents for and on behalf of Malcolm James Butler, Christopher John Page	1. Bluebridge & Balls Farm, Halstead, Essex, CO9 1 <u>NA</u> (Adjacent property). <i>Incomplete or</i> <i>inaccurate postcode</i> <i>stated.</i>	To admit to public footpaths only; to bring to an end any period during which persons may have indulged as of right in lawful	and Halstead Rural; Halstead.	00/00/00	Deposited under Section 31(6) of the Highways Act 1980 and Section 15A(1) of the Commons Act 2006. A previous	link	statement under Section 31(6) of the Highways Act 1980 and a	Formatted: Font color: Auto Formatted: Font color: Auto, Not Highlight Formatted: Font color: Auto Formatted: Font color: Auto, Not Highlight Formatted: Not Highlight

Page 304 of 308

1		r					1				<u></u>
			James Butler <u>and in her</u>		sports and			Statement for		Act 2006 dated	Formatted: Font color: Auto, Not Highlight
			capacity as land agent. Strutt and Parker LLP.	2. Grid reference:- Parcel 1 - Land at	pastimes on the			this landholding		15/06/16 and	Formatted: Font color: Auto
1			Coval Hall,	Bluebridge & Balls	whole or any part of the land shown			is catalogued under C/PW 330.		plan marked "Bluebridge &	Formatted: Font color: Auto
			Rainsford Road,	Farm -	outlinede indged					Balls Farm".	Formatted: Font color: Auto
			Chelmsford,	r ann -	red on the					Dalis I dilli .	Formatted: Font color: Auto, Not Highlight
1			Essex,		accompanying						Formatted: Font color: Auto
			CM1 2QF.		map.						Formatted: Font color: Auto, Not Highlight
			2. Malcolm James								Formatted: Font color: Auto, Not Highlight
			Butler, Christopher John								
			Page and the Executors								
			of the honourable								
			Samuel James Butler.								
			Addresses as above.								
<u>C/PW</u> To be allocated.	1050	2 <u>1/0</u> 6 <u>/16</u>	<u>1. David Michael Abbey</u>	1. Land to the east of Kingsmood, Epping	To admit to public	Roydon.	00/00/00	Deposited under	link	Form CA16 for a	Formatted: Font color: Auto
		_	and Paul James Abbey. New Barns Farm,	Kingsmead, Epping Road, Roydon and	footpaths and public bridleways			Section 31(6) of the Highways Act		statement under Section 31(6) of	Formatted: Font color: Auto
			Epping Road,	New Barns Farm,	only; to bring to			1980 and		the Highways Act	Formatted: Font: Bold, Font color: Red
A			Roydon,	Epping Road,	an end any			Section 15A(1) of		1980 and a	Formatted: Font: Italic, Font color: Red
			Harlow,	Roydon, Harlow	period during			the Commons		statement under	
			<u>CM19 5DB.</u>	CM19 5DB registered	which persons			Act 2006.		Section 15A(1) of	
			2. As above.	under Title Nos	may have			Accompanied by		the Commons	
			Address as above.	EX850412 and	indulged as of			a covering letter		Act 2006 dated	
				<u>EX375535.</u>	right in lawful			dated 17/06/16		06/06/16 and two	Formatted: Font color: Light Blue
				2. Grid reference:-	sports and			from Stanley Tee		plans, one titled	Formatted: Font color: Auto
				5 <u>411</u> 38, 2 <u>094</u> 45 <u>.</u>	pastimes on the			LLP, trading as		"New Barns	Formatted: Font color: Auto
				No grid reference	whole or any part			Tees Law,		Farm, Roydon"	Formatted: Font color: Auto
				stated on Form	of the land shown			Bishop`s		and marked	Formatted: Font color: Auto
				<u>CA16.</u>	edged red on			Stortford, CM23		<u>"PLAN 1" and</u>	
				_	Plan 1 of the			<u>3GW.</u>		one untitled marked "PLAN	Formatted: Font color: Red
					accompanying maps.			_		<u>2".</u>	Formatted: Font color: Red
					<u>maps.</u>					<u>~ .</u>	
<u>C/PW</u>	1051	24 <u>/0</u> 6 <u>/16</u>	1. George Robert	1. Great Holland Hall	To admit to public	Frinton and Walton.	00/00/00	Deposited under	Link	Form CA16 for a	-
To be allocated.			Plowden Thomas,	Farm, Church Lane,	footpaths and			Section 31(6) of		statement under	Formatted: Font color: Auto
			Sentry Ltd, on behalf of	Great Holland,	public bridleways			the Highways Act		Section 31(6) of	
			Aviadale Ltd and in his	Frinton-on-Sea,	only.			<u>1980</u> .		the Highways Act	
			capacity as Land Agent.	CO13 0JS.				Accompanied by		<u>1980 dated</u>	Formatted: Font color: Auto
			Sentry Ltd,	2. Grid reference:-				a covering letter		24/06/16 and	Formatted: Font color: Auto
			The Hall,	TM225190.				dated 21/06/16		plan.	Formatted: Font color: Auto
			Willisham,					<u>from</u> Sentry Ltd, Willisham,			Formatted: Font color: Auto
			Ipswich, Suffolk,					Ipswich, IP8 4SL			
			IP8 4SL.					but amended			
			2. Aviadale Ltd.					CA16 sent by			
			Address as above.					email dated			
								<mark>24/06/16.</mark>			
A											Formatted: Font color: Red
NOTE: 1. "Full	name not st	ated." and "Addr	ess not stated." and "Addre	sses not stated." refer to	the document not the	he plan.					Formatted: Not Highlight

Page 305 of 308

- 2. Names and addresses are as stated in the documents.
- 3. Parishes for each entry are listed in alphabetical order.

- Parishes for each entry are listed in alphabetical order.
 Entries for documents whose C/PW numbers are shown **bold** have been checked.
 <u>"Appropriate parish not stated.</u>" means the correct parish name has not been stated.
 Any reference to incorrect showing of public rights of way means by comparison with what is shown on the Definitive Map of Public Rights of Way.
 Details are only recorded for land within Essex.
 "Plan not consistent with document." means, for example, the document states that the landholding is edged red whereas the plan is edged with a different colour.

NAME AND ADDRESS OF PERSON DECLARING OR LANDOWNER CHANGED 14/11/10.

AMENDED 28<mark>112</mark>/0<mark>26</mark>/16.

Page 306 of 308